NOTICE!!

These documents have been scanned!

Do not place un-scanned documents beneath this notice!

Do not remove this notice from this file!

GPO Jacket No. 560-102 Print Order 61540 Rise Business Services, LLC Job=AZ15 5/16/2019

Box Number= AZ15056

Claim Begin-End: AMC410305-AMC410312

1 Initial Receipt



AZ15056-13 AMC409378-AMC410492

United States Department of the Interior Bureau of Land Management LANDS/RECREATION & PLANNING ONE N CENTRAL AVE PHOENIX, AZ 85004 -2203

Phone: 602-417-9200

No:

2423471

Transaction #: 2498923 Date of Transaction: 09/01/2011

CUSTOMER:

Receipt

DONALD HOLCOMB 8716 E HILLVIEW ST MESA,AZ 85207-4126 US

LINE #	QTY	DESCRIPTION	REMARKS	UNIT PRICE	TOTAL
1	8.00	LOCATABLE MINERALS / MINING CLAIMS- NEW,UNADJUD, ONE OR MORE AUTH NOS / NEW MINING CLAIM PROCESSING FEE \$15 CASES: AMC410305/\$15.00, AMC410306/\$15.00, AMC410307/\$15.00, AMC410308/\$15.00, AMC410309/ \$15.00, AMC410310/\$15.00, AMC410311/\$15.00, AMC410312/\$15.00		- n/a -	120.00
2		LOCATABLE MINERALS / MINING CLAIMS- NEW,UNADJUD, ONE OR MORE AUTH NOS / NEW MINING CLAIM LOCATION FEE \$34 CASES: AMC410305/\$34.00, AMC410306/\$34.00, AMC410307/\$34.00, AMC410308/\$34.00, AMC410309/ \$34.00, AMC410310/\$34.00, AMC410311/\$34.00, AMC410312/\$34.00		- n/a -	272.00
3	8.00	LOCATABLE MINERALS / MINING CLAIMS- NEW,UNADJUD, ONE OR MORE AUTH NOS / NEW MINING CLAIM MAINT FEE \$140 CASES: AMC410305/\$140.00, AMC410306/\$140.00, AMC410307/\$140.00, AMC410308/\$140.00, AMC410309/ \$140.00, AMC410310/\$140.00, AMC410311/\$140.00, AMC410312/\$140.00		- n/a -	1120.00
4		LOCATABLE MINERALS / MINING CLAIMS-NOT NEW- UNADJUD,ONE AUTH NO. ONLY / MINING CLAIM MONEY RECEIVED CASES: AMC410305/\$1120.00	MAINT-8	- n/a -	1120.00 <
			ΤΟΤΑ	L: \$	2,632.00

		PAYMENT INI	FORMATION		
1	AMOUNT:	2632.00		POSTMARKED:	N/A
	TYPE:	CHECK		RECEIVED:	09/01/2011
	CHECK NO:	80012			

NAME: CB VINEYARD GROUP LLC 1223 S CLEARVIEW AVE, STE 105 MESA AZ 85209 US

REMARKS

This receipt was generated by the automated BLM Collections and Billing System and is a paper representation of a portion of the official electronic record contained therein.

NOTICE!!

These documents have been scanned!

Do not place un-scanned documents beneath this notice!

Do not remove this notice from this file!

GPO Jacket No. 560-102 Print Order 61540 Rise Business Services, LLC Job=AZ15 5/16/2019

Box Number= AZ15056

1

Claim Begin-End: AMC410305-AMC410312

2 Correspondence



AZ15056-13 AMC409378-AMC410492



United States Department of the Interior

BUREAU OF LAND MANAGEMENT Arizona State Office One North Central Avenue, Suite 800 Phoenix, Arizona 85004-4427 www.blm.cov/oz/



FEB 18 20

In Reply Refer To: 3800 (9310) RM AMC407665, AMC410305

CERTIFIED MAIL - RETURN RECEIPT REQUESTED No. 7014 0150 0000 5427 9915

DECISION

:

:

:

PAMELA MARTINEZ PO BOX 495 WINKELMAN, AZ 85192-0011

This Decision Affects Those Claims Shown in the Block Below.

AMC407665, AMC407672-AMC407674, AMC410307-AMC410312 APACHE, FINCH #5, FINCH #6, FINCH #9, FINCH #3, FINCH #4, FINCH #7, FINCH #8, JACK RABBIT, JAVELINA

DECISION VACATED

The decision dated November 13, 2014, declaring the above listed claims forfeited due to the maintenance fee waiver not containing a signature of the mining claim owner is hereby vacated.

Upon further investigation, we've obtained proof of a signed valid waiver and receipt of all required documents on or before the due date. Our records have been updated to show the claims in a current status.

Enclosed is a copy of the statement from the Bureau of Land Management (BLM) employee who received a valid waiver (form expired August 31, 2013, but was still accepted for the 2015 assessment year) stating that the claim owner was informed the form was expired and a new form needed to be completed, the presented expired waiver, and the submitted waiver. The BLM Arizona was accepting the expired August 31, 2013 forms due to the website being updated with the new form after the start of the filing season.

If additional information is required, please contact RéAnn Myers at 602-417-9413. Please include your AMC serial number(s) on all correspondence.

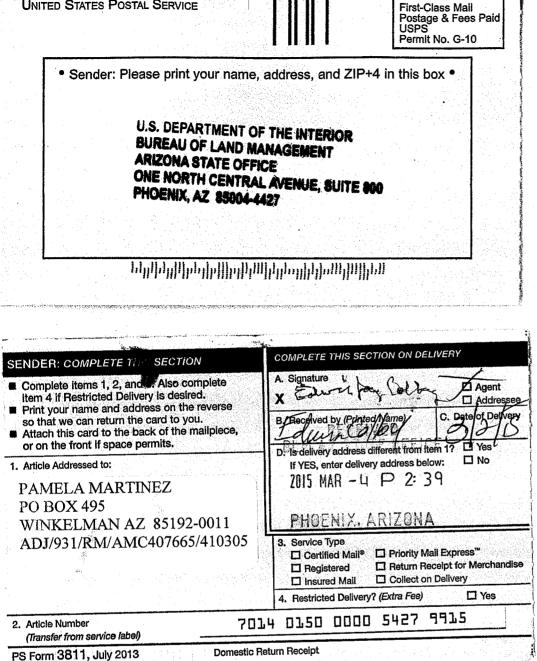
Sincerely,

Rebecca Heick

Rebecca Heick Acting Deputy State Director Lands and Minerals Division

Enclosures







United States Department of the Interior

BUREAU OF LAND MANAGEMENT Arizona State Office One North Central Avenue, Suite 800 Phoenix, Arizona 85004-4427 www.blm.gov/az/

NOV 1 3 2014

In Reply Refer To: 3800 (9310) RM AMC407665, AMC410305

CERTIFIED MAIL - RETURN RECEIPT REQUESTED 7014 0150 0000 5453 4571

DECISION

PAMELA MARTINEZ PO BOX 495 WINKELMAN, AZ 85192-0011

AMC407665, AMC407672-AMC407674, AMC410307-AMC410312 APACHE, FINCH #5, FINCH #6, FINCH #9, FINCH #3, FINCH #4, FINCH #7, FINCH #8, JACK RABBIT, JAVELINA

> <u>Maintenance Fee Waiver Certifications Denied</u> <u>Mining Claims Declared Forfeit</u>

The Maintenance Fee Waiver Certification (small miner waiver) filed for the 2015 assessment year, for the mining claims listed above, is denied. Because the waiver is denied and because the required maintenance fee payments due on or before September 1, 2014, were not paid, these claims are declared forfeit.

By September 1 of each year, claimants must pay an annual maintenance fee of \$155 per 20 acres or portion thereof, in accordance with Title 43 Code of Federal Regulations (CFR) 3000.12(a), 3830.21, and 3834.11(a)(2), or submit a <u>valid</u> waiver, in accordance with 43 CFR 3835.1, 3835.10, and 3835.11. In accordance with 43 CFR 1822.14, because September 1, 2014, fell on a holiday, the payment was due the next business day, September 2, 2014.

We did receive your small miner waiver in a timely manner, however, the document received was not a certification that was properly executed for the 2015 assessment year, and is therefore not valid. The waiver does not contain a signature.



The regulations require a claimant seeking a waiver to file an annual certification of his qualifications for the waiver that contains a current signature that was executed for the specific assessment year for which the waiver is requested. In accordance with *Thomas L. Carufel*, 155 IBLA 340-345 (2001), while some unintentional omissions on a waiver may be curable, those omissions which affect "the heart of the certification process," such as failure to file a contemporaneously signed certification of claimant's qualifications executed in support of the specific application for waiver for an assessment year goes to the heart of the waiver certification process and is therefore not curable.

, ×-

54 K

Reclamation Requirements

This decision does not relieve you of the liability for reclamation of all areas disturbed by your activities on lands covered by the subject mining claim(s) and/or site(s). After you complete the reclamation, you must notify the authorized officer of the appropriate surface managing agency so that the authorized officer may conduct a final site inspection and determine whether you may be released from liability. If you fail to reclaim the land to the satisfaction of the authorized officer, the surface management agency may cite you for noncompliance under its surface management regulations.

For land administered by the Bureau of Land Management (BLM), if you fail to reclaim the land to the satisfaction of the authorized officer as required in 43 CFR Subpart 3809, the BLM will issue an order of noncompliance under 43 CFR 3809.601(a). If you fail to comply with the noncompliance order, the BLM may take further action under 43 CFR 3809.604. Failure to conduct reclamation is a prohibited act that may subject you to criminal penalties. (See 43 CFR 3809.605(h) and 43 CFR 3809.700)

Appeal Procedures

This decision may be appealed to the Interior Board of Land Appeals, Office of the Secretary, in accordance with the regulations contained in 43 CFR Part 4, and the enclosed Form 1842-1. If an appeal is taken, your notice of appeal must be filed in this office (at the above address) within 30 days from receipt of this decision. The appellant has the burden of showing that the decision appealed from is in error.

If you wish to file a petition pursuant to regulation 43 CFR 4.21 (58 FR 4939, January 19, 1993) for a stay of the effectiveness of this decision during the time that your appeal is being reviewed by the Board, the petition for a stay must accompany your notice of appeal. A petition for a stay is required to show sufficient justification based on the standards listed below. Copies of the notice of appeal and petition for a stay must also be submitted to each party named in this decision and to the Interior Board of Land Appeals and to the appropriate Office of the Solicitor (see 43 CFR 4.413) at the same time the original documents are filed with this office. If you request a stay, you have the burden of proof to demonstrate that a stay should be granted.

Except as otherwise provided by law or other pertinent regulation, a petition for a stay of a decision pending appeal shall show sufficient justification based on the following standards:

(1) The relative harm to the parties if the stay is granted or denied,

(2) The likelihood of the appellant's success on the merits,

- (3) The likelihood of immediate and irreparable harm if the stay is not granted, and
- (4) Whether the public interest favors granting the stay.

Please include your AMC serial number(s) on all correspondence. If additional information is required, please contact RéAnn Myers at 602-417-9413.

Sincerely,

Rebecca Heick

Rebecca Heick Acting Deputy State Director Lands and Minerals Division

2 Enclosures:

***** ****

,

1 - Copy of submitted waiver

2 - Appeal form 1842-1





First-Class Mail Postage & Fees Paid USPS Permit No. G-10

Sender: Please print your name, address, and ZIP+4 in this box

U.S. DEPARTMENT OF THE INTERIOR BUREAU OF LAND MANAGEMENT ARIZONA STATE OFFICE ONE NORTH CENTRAL AVENUE, SUITE 800 PHOENIX, AZ 85004-4427

SENDER: COMPLETE THIS SECTION	COMPLETE THIS SECTION ON DELIVERY
 SENDER: COMPLETE Time cash Complete items 1, 2, and 3. Also complete item 4 if Restricted Delivery is desired. Print your name and address on the reverse so that we can return the card to you. Attach this card to the back of the mailpiece, or on the front if space permits. 	A. Signature
1. Article Addressed to:	If YES, enter delivery address below: □ No 2014 DEC] P 2: ↓ 4
PAMELA MARTINEZ PO BOX 495 WINKELMAN AZ 85192-0011	PHOENIX, ARIZONA
9310/RM/AMC407665, AMC410305	3. Service Type Certified Mail® Registered Insured Mail Collect on Delivery
	4. Restricted Delivery? (Extra Fee) ☐ Yes
2. Article Number 7014 (Transfer from service label)	0150 0000 5453 4571
PS Form 3811, July 2013 Domestic F	Return Receipt

NOTICE!!

These documents have been scanned!

Do not place un-scanned documents beneath this notice!

Do not remove this notice from this file!

GPO Jacket No. 560-102 Print Order 61540 Rise Business Services, LLC Job=AZ15 5/16/2019

Box Number= AZ15056

Claim Begin-End: AMC410305-AMC410312

3 Transfers



AZ15056-13 AMC409378-AMC410492

en Recorded Mail to.	B: 4902 P: 190 08, 2012 03:39:51 PM QCD Leslie M. Hoffman OFFICIAL RECORDS OF YAVAPAI COUNTY \$10.00 DONALD HOLCOMB JR 2012-0048398
Artinez 175E. Bright VEEW	B: 4902 P: 190 08/28/2012 03:39:51 PM QCD \$10.00 Page: 1 of 2 2012-0048398
Martinez 115E. Bright View Tucson, Az 85706	410305
KNOW ALL MEN BY THESE DESCENTS.	QUIT CLAIM DEED
That I (we) Donald H	olcomb JR.
the undersigned, for the consideration release, remise, and forever quitclaim	of Ter Pollars (\$10.00), and other valuable considerations, do hereby unto <u>Pamela H. Martinez</u>
all right, title and interest in that o described as follows:	certain Property situated in Yavapai County, State of Arizona and as
SER ATTACHE	NECESSARY AG
NO TRANSFER FEE EXEMPT UNDER A	A BE
Dated this 28th day of Au	
Donald & Holcomb	Signature of Releasor
Printed Name of Releasor	Signature of Releasor
STATE OF ARIZONA } } ss. County of Yavapai }	Zon 1 122

	county of favapar
۹	This instrument was acknowledged and executed before me this 287 day of 4000729^2 by
	Donald Tolomb Jr
	My Commission Expires:
	27 201C Notary Public
Alta	JOANN JORDAN NOTARY PUBLIC - ARIZONA YAVAPAI COUNTY YAVAPAI COUNTY
AL P2	R2 9-26-12

B: 4902 P: 190 /28/2012 03:39:51 PM QCD \$10.00 Page: 2 of 2012-0048398

Exhibit A

494.53

Legal Description

The following unpatented mining claims located in section(s) ______, Township _____ North, Range _____ West, G&SRBM, Yavapai County, Arizona:

<u>Claim Name</u>	AMC Number	<u>Mining</u> District	Book	Page	
-Finch #3	410307	8	13 N	3W	
2-Finch #4	410308	8	13 N	3W	
3-Finch #5	407672	8	13 N	3 W	
7- Finch #6	407673	8	13 N	3W	
5-Finch #7	410309	8	13N	3W	
b-Finch #8	410310	8	13 N	3 W	
7-Finch #9	407674	8	13 N	3W	
8-Javelina	410312	18	13 N	3W	
9-Jack Rabbit	410311	18	13 N	3W	
10-Apache	407665	18	13 N	3W	

BLZ PHOENIX, ARIZONA 7012 AUG 31 P 12: 37 cr. IVEO ITE OFFICE

When Recorded Mail to Ary N. Larman D. Box 495 INHelman AZ. 85192	B: 4902 P: 191 Leslie M. Hoffman OFFICIAL RECORDS OF YAVAPAI COUNTY \$10.00 DONALD HOLCOMB JR 2012-0048399 B: 4902 P: 191 08/28/2012 03:39:51 PM QCD \$10.00 Page: 1 of 2 2012-0048399
KNOW ALL MEN BY THESE PRESENTS:	QUIT CLAIM DEED
That I (we) Donald	<u>E. Holcomb JR</u>
the undersigned, for the consideration	of Ten Dollar Mary N. Larman
release, remise, and forever quitclaim	unto Mary N. Larman

all right, title and interest in that certain Property situated in Yavapai County, State of Arizona and as described as follows:

SER ATTACHED

NO TRANSFER FEE NECESSARY EXEMPT UNDER ARS 11-1134

76

Dated this 28 day of <u>August</u>, 7

olcomt onal Printed Name of Releasor

PHOENIX, ARIZONA

AUG 31

ü d

ω

TE OFFICE

Signature of Releasor

Printed Name of Releasor Signature of Releasor STATE OF ARIZONA } } ss. County of Yavapai This instrument was acknowledged and executed before me this day of My Commission Expires: Public Notary OFFICIAL SEAL OANN JORDAN NOTARY PUBLIC - ARIZONA YAVAPAI COUNTY My Comm. Expires Feb. 7 9 26.

B: 4902 P: 191 08 2012 03:39:51 PM QCD \$10.00 Page: 2 of 2 2012-0048399

Exhibit A

Legal Description

The following unpatented mining claims located in section(s) ______, Township _____ North, Range ______ West, G&SRBM, Yavapai County, Arizona:

Claim Name		Mining	Book	Page	
	#8	<u>District</u>			
Flour Gold	407576	18	13 N	310.	
7		-	2	1 - 11	
DOC	410303	17-18	3	N 3W	

BLM AZ STATE OFFICE 2012 AUG 31 P 12: 31 PHOENIX, ARIZONA

United States Department of the Interior Bureau of Land Management LANDS/RECREATION & PLANNING ONE N CENTRAL AVE PHOENIX, AZ 85004 -2203 Phone: 602-417-9200

Receipt

2646964

Transaction #: 2727737 Date of Transaction: 08/31/2012

CUSTOMER:

DORIS COLBY PO BOX 495 WINKELMAN, AZ 85192-0011 US

LINE #	QTY	DESCRIPTION	REMARKS	UNIT PRICE	TOTAL
1	1.00		WAIVER (30), NOI (30), POL (30) , TRF (12)	- n/a -	720.00
			ТОТА	L:	\$720.00

		PAYMENT INFORMATION		
1	AMOUNT:	720.00	POSTMARKED:	N/A
	TYPE:	CHECK	RECEIVED:	08/31/2012
	CHECK NO:	491		
		COLBY, DORIS PO BOX 495 WINKELMAN AZ 85192-0011 US		

REMARKS

This receipt was generated by the automated BLM Collections and Billing System and is a paper representation of a portion of the official electronic record contained therein.

No:

Data Quality	Direct Ma	rketing Consult	ing Downlo	ads Support	Resources Loo	okups Company	
Free Lookups		Home > Lookups > Stree	t Name Lookup			Help	
	Enter	a Street Name or ZIP C (5, 7 or 9-digit)	code	Use this LookUp to: • Get a list of all the uniq • Get a list of all street na name entered			
	Submit			Contact Zone™ is a desktop program that verifies addresses, emails and phone numbers. In addition it geocodes and updates addresses of movers. Click here to download Contact Zone.			
			bright	nformation for View in			
Buv a list of all the A	ddrossos in 7	P Code 85706	Tucson, A	rizona 85706	Buy a list of all the F	Businesses in ZIP Code 857	
ange		Name	ZIP+4	Address Type	and the second se	View	
8700 to 3798	E	Bright View St	85706-498	<u>19</u> S		Map-Y Map-V	
3701 to 3899	E	Bright View St	85706-498	87 S		Map-Y Map-V	
8800 to 3898	E	Bright View St	85706-498	18 S		Map-Y Map-V	

How Can We Improve this Lookup? | Send to a Friend | Lookups Forum | Terms of Use

NOTICE!!

These documents have been scanned!

Do not place un-scanned documents beneath this notice!

Do not remove this notice from this file!

GPO Jacket No. 560-102 Print Order 61540 Rise Business Services, LLC Job=AZ15 5/16/2019

Box Number= AZ15056

Claim Begin-End: AMC410305-AMC410312

4 Miscellaneous



AZ15056-13 AMC409378-AMC410492

NO DOCUMENTS FOUND

NO DOCUMENTS FOUND NO DOCUMENTS FOUND

NOTICE!!

These documents have been scanned!

Do not place un-scanned documents beneath this notice!

Do not remove this notice from this file!

GPO Jacket No. 560-102 Print Order 61540 Rise Business Services, LLC Job=AZ15 5/16/2019

Box Number= AZ15056

Claim Begin-End: AMC410305-AMC410312

5 Annual Filings



AZ15056-13 AMC409378-AMC410492

Form 3830-2	DEPART
(January 2017)	BUREAU

90

UNITED STATES MENT OF THE INTERIOR OF LAND MANAGEMENT

MAINTENANCE FEE WAIVER CERTIFICATION

SEE INSTRUCTIONS ON PAGE 2

- and ending on September 1, 20 This small miner waiver is filed for the assessment year beginning on September 1, 2019 1
- 2. The undersigned and all related parties owned ten or fewer mining claims, mill, or tunnel sites located and maintained on Federal lands in the United States of America on September 1, 2019
- 3. The undersigned have performed the assessment work required by law for each mining claim listed prior to filing this waiver and understand that by filing this form, the undersigned must file an affidavit of assessment work with the Bureau of Land Management (BLM) by the December 30th following the filing of this waiver.

407665

410305

FORM APPROVED

OMB NO. 1004-0114 Expires: January 31, 2020

- 4. The undersigned understand that if the assessment work obligation has not yet come due under 30 U.S.C. 28 (for those claims in their first assessment year only), a notice of intent to hold reciting this condition must be recorded by the December 30th following the filing of this waiver.
- The undersigned understand that mill and tunnel sites may also be listed on this waiver and be waived from payment of the maintenance fee, and that a notice of 5. intent to hold for these sites is required to be filed with the BLM by the December 30th following the filing of this waiver.
- 6. The undersigned understand and acknowledge that pursuant to 43 U.S.C. 1212 and 18 U.S.C. 1001, the filing or recording of a false, fictitious, or fraudulent document with the BLM may result in a fine of up to \$250,000, a prison term not to exceed five years, or both.

7. The mining claims, mill or tunnel sites for which this waiver from payment of the maintenance fees is requested are:

(Owner's Name - Please Print)	
(Uwner's Name - Please Print)	(Other 5 Ofgitalate)
5010 VICE SI 15 St 101	(Owner's Signature)
40	
(Owner's Mailing Address) VNOZINA 'XIN (City	(State) (Zip Code)
(Owner's Name - Please Print)	(Owner's Signature)
(Owner's Mailing Address) ENTERED SEP 1,97	(State) (Zip Code)
(Owner's Name - Please Print) ACU83	(Owner's Signature)
(Owner's Name - Please Print)	
848 W. POETOBELLO AUE MES	1 - 0
(Owner's Mailing Address) (City	(State) (Zip Code)
	(Owner Sorginature)
Owner's Name - Please Print)	(Owner's Signature)
	DHD /
e owner(s) (claimants) of the above mining claims and sites are:	
FINCH #2	410306
Finch	407671
Ply mouth #7	407685
Plymouth#6	407684
PIX mauth#5	1127682
TIMOUTH #3	407681
Plymouth #2	407680
PIY mouth	407679
Rose	407686 -
	BLM RECORDATION SERIAL NUMBER

(Owner's Name - Please Print)	(Ow	ner's Signature)	
(Owner's Mailing Address)	(City)	(State)	(Zip Code
(Owner's Name - Please Print)	(Own	ner's Signature)	
(Owner's Mailing Address)	(City)	(State)	(Zip Code
(Owner's Name - Please Print)	(Own	ner's Signature)	
(Owner's Mailing Address)	(City)	(State)	(Zip Code
(Owner's Name - Please Print)	(Own	ner's Signature)	
(Owner's Mailing Address)	(City)	(State)	(Zip Code

18 U.S.C. 1001 and 43 U.S.C. 1212 make it a crime for any person knowingly and willfully to make to any department or agency of the United States any false, fictitious or fraudulent statements or representations as to any matter within its jurisdiction.

INSTRUCTIONS

- 1. This certification is made under the provisions of 43 U.S.C. § 1744 and 30 U.S.C. §28-28k and the regulations thereunder (43 CFR Part 3830).
- 2. The claimant(s) must fill in the dates in paragraph 1 for the beginning and ending of the assessment year for which this waiver is sought.
- 3. The claimant(s) must fill in the date in paragraph 2 for the beginning of the assessment year for which this waiver is sought.

聖白 场上的社会

- 4. All claim and site names and BLM serial numbers must be listed for the mining claims, mill sites, and tunnel sites for which the waiver is sought.
- 5. All owners of the mining claims, mill sites, and tunnel sites and their addresses must be given.
- 6. This waiver form must be signed by all the claimants or their designated agent, in original form. If an agent is designated, a notarized designation of agent, signed by all of the claimants with proper address given, must be submitted with this waiver.
- 7. This form must be filed no later than September 1st for the upcoming assessment year in the BLM State Office where the mining claims or sites are recorded, or the waiver cannot be granted by the BLM. (Example: To obtain a waiver for the assessment year 2012, which begins on September 1, 2011, you must qualify for and file for a waiver no later than September 1, 2011, in the proper BLM State Office.)
- 8. For all mining claims which require assessment work, you must record an affidavit of labor on or before the December 30th immediately following the filing of this waiver. For all other mining claims or sites waived, you must record a notice of intent to hold on or before the December 30th immediately following the filing of this waiver.
- 9. Mill and tunnel sites may also be listed on this waiver and be waived from payment of the maintenance fee. A notice of intent to hold for these sites is required to be filed by the December 30th following the filing of this waiver.

		20
		FOR OFFICIAL USE ONLY
		04 2
	BELENED	SOID ANE SI D OFFICE
(Continued on page 3)	D	UANIBOBY HEJE 3830-2. page 2)

MAINTENANCE FEE WAIVER CERTIFICATION	OMB NO. 1004-0114
SEE INSTRUCTIONS ON PAGE 2	Expires: January 31, 2020
 This small miner waiver is filed for the assessment year beginning on September 1, 2019 and er The undersigned and all related parties owned ten or fewer mining claims, mill, or tunnel sites locat of America on September 1, 2019. The undersigned have performed the assessment work required by law for each mining claim listed p the undersigned must file an affidavit of assessment work with the Bureau of Land Management (BL The undersigned understand that if the assessment work obligation has not yet come due under 30 U a notice of intent to hold reciting this condition must be recorded by the December 30th following th The undersigned understand that mill and tunnel sites may also be listed on this waiver and be waiver intent to hold for these sites is required to be filed with the BLM by the December 30th following the The undersigned understand and acknowledge that pursuant to 43 U.S.C. 1212 and 18 U.S.C. 1001, the document with the BLM may result in a fine of up to \$250,000, a prison term not to exceed five year The mining claims, mill or tunnel sites for which this waiver from payment of the maintenance fees to the main	ted and maintained on Federal lands in the United States prior to filing this waiver and understand that by filing this for LM) by the December 30th following the filing of this waiver. U.S.C. 28 (for those claims in their first assessment year only), he filing of this waiver. ed from payment of the maintenance fee, and that a notice of he filing of this waiver. the filing or recording of a false, fictitious, or fraudulent rs, or both.
CLAIM OR SITE NAME	BLM RECORDATION SERIAL NUMBER
1. Finch # 3	410307
2. Einab # 4	410308
3. 5 1 # 5	407672
4. E alo # 6	407173
5. Frank H	1/10329 /
6. Finch # 8	4102010
	407674
¹ . Finch [#] 9 ⁸ . Javelina	410312
	410311
P. Jack Rabbit	
10. Apache	401665
Panela F. Martinez (Owner's Name - Please Print) PO, Box 495 Winkelman Az 85-192 (Owner's Mailing Address) (Owner's Mailing Address)	City) (State) (Zip Code)
(Owner's Name - Please Print)	(Owner's Signature)
(Owner's Mailing Address) (O	City) (Zip Code)
(Owner's Name - Please Print)	(Owner's Signature)
(Owner's Mailing Address) (O	City) (State) (Zip Code)
	ZOWA OWA
(Owner's Name - Please Print)	(Owner's Signature)
(Owner's Mailing Address) (C	City) (State) (Zip Code)
Continued on page 2)	NUS

DEPARTMENT OF THE INTERIOR

· UNITED STATES . BUREAU OF LAND MANAGEMENT

Form 3830-2 (January 2017)

z/

FORM APPROVED

PER

410305

			· •
(Owner's Name - Please Print)	(Own	er's Signature)	
(Owner's Mailing Address)	(City)	(State)	(Zip Code)
(Owner's Name - Please Print)	(Own	er's Signature)	
(Owner's Mailing Address)	(City)	(State)	(Zip Code)
(Owner's Name - Please Print)	(Own	er's Signature)	
(Owner's Mailing Address)	(City)	(State)	(Zip Code)
(Owner's Name - Please Print)		er's Signature)	
(Owner's Mailing Address)	(City)	(State)	(Zip Code)

18 U.S.C. 1001 and 43 U.S.C. 1212 make it a crime for any person knowingly and willfully to make to any department or agency of the United States any false, fictitious or fraudulent statements or representations as to any matter within its jurisdiction.

INSTRUCTIONS

- 1. This certification is made under the provisions of 43 U.S.C. § 1744 and 30 U.S.C. §28-28k and the regulations thereunder (43 CFR Part 3830).
- 2. The claimant(s) must fill in the dates in paragraph 1 for the beginning and ending of the assessment year for which this waiver is sought.
- 3. The claimant(s) must fill in the date in paragraph 2 for the beginning of the assessment year for which this waiver is sought.
- 4. All claim and site names and BLM serial numbers must be listed for the mining claims, mill sites, and tunnel sites for which the waiver is sought.
- 5. All owners of the mining claims, mill sites, and tunnel sites and their addresses must be given.
- 6. This waiver form must be signed by all the claimants or their designated agent, in original form. If an agent is designated, a notarized designation of agent, signed by all of the claimants with proper address given, must be submitted with this waiver.
- 7. This form must be filed no later than September 1st for the upcoming assessment year in the BLM State Office where the mining claims or sites are recorded, or the waiver cannot be granted by the BLM. (Example: To obtain a waiver for the assessment year 2012, which begins on September 1, 2011, you must qualify for and file for a waiver no later than September 1, 2011, in the proper BLM State Office.)
- 8. For all mining claims which require assessment work, you must record an affidavit of labor on or before the December 30th immediately following the filing of this waiver. For all other mining claims or sites waived, you must record a notice of intent to hold on or before the December 30th immediately following the filing of this waiver.
- 9. Mill and tunnel sites may also be listed on this waiver and be waived from payment of the maintenance fee. A notice of intent to hold for these sites is required to be filed by the December 30th following the filing of this waiver.

FOR OFFICIAL USE ONLY

Date and Time Run: 9/10/2019 8:45:16 AM

Page 1 of @{numberOfPages}

DEPARTMENT OF THE INTERIOR BUREAU OF LAND MANAGEMENT

Mining Claims

CUSTOMER INFORMATION

Admin Sta Geo State: Claimant N Address: City:	AZ Name: MARTI	NEZ PAMEL 1ANN AVE N		e: AZ Zip:	85710-	4614 Int Re	I: CLAIMAN	TCustomer ID: 233	6391
Serial Number	Lead Serial Number	Claim Name	County	Dispostion	Case Type	Last Assmt Year	Location Date	Meridian Township Range Section	Subdiv
AMC407665	AMC407665	APACHE	YAVAPAI	ACTIVE	LODE	2019	05/07/2011	14 0130N 0030W 018	NW
LAMC407672	AMC407665	FINCH #5	YAVAPAI	ACTIVE	LODE	2019	05/07/2011	14 0130N 0030W 008	NE,NW
AMC407673	AMC407665	FINCH #6	YAVAPAI	ACTIVE	LODE	2019	05/07/2011	14 0130N 0030W 008	NE,NW
AMC407674	AMC407665	FINCH #9	YAVAPAI	ACTIVE	LODE	2019	05/07/2011	14 0130N 0030W 008	NE,NW
AMC410307	AMC410305	FINCH #3	YAVAPAI	ACTIVE	LODE	2019	07/02/2011	14 0130N 0030W 008	SW
AMC410308	AMC410305	FINCH #4	YAVAPAI	ACTIVE	LODE	2019	07/02/2011	14 0130N 0030W 008	NW
AMC410309	AMC410305	FINCH #7	YAVAPAI	ACTIVE	LODE	2019	07/02/2011	14 0130N 0030W 008	NW
AMC410310	AMC410305	FINCH #8	YAVAPAI	ACTIVE	LODE	2019	07/02/2011	14 0130N 0030W 008	NW
AMC410311	AMC410305	JACK RABBIT	YAVAPAI	ACTIVE	LODE	2019	08/24/2011	14 0130N 0030W 018	SW
AMC410312	AMC410305	JAVELINA	YAVAPAI	ACTIVE	LODE	2019	08/24/2011	14 0130N 0030W 018	SW

NO WARRANTY IS MADE BY BLM FOR USE OF THE DATA FOR PURPOSES NOT INTENDED BY BLM

1

Form 3830-2 (January 2017)	UNITED STATES DEPARTMENT OF THE INTERIOR BUREAU OF LAND MANAGEMENT	353275 407665 410305 FORMAPPROVED
	MAINTENANCE FEE WAIVER CERTIFICATION	OMB NO. 1004-0114
	SEE INSTRUCTIONS ON PAGE 2 19	Expires: January 31, 2020 $a \rho Q H C$
	ver is filed for the assessment year beginning on September 1, 2097 and er	
of America on Septen	all related parties owned ten or fewer mining claims , mill, or tunnel sites locat nber 1, 2017 \mathcal{W}	ed and maintained on Federal lands in the United States
	e performed the assessment work required by law for each mining claim listed file an affidavit of assessment work with the Bureau of Land Management (BL	
4. The undersigned under	erstand that if the assessment work obligation has not yet come due under 30 U old reciting this condition must be recorded by the December 30th following th	S.C. 28 (for those claims in their first assessment year only),
	erstand that mill and tunnel sites may also be listed on this waiver and be waive e sites is required to be filed with the BLM by the December 30th following the	
	erstand and acknowledge that pursuant to 43 U.S.C. 1212 and 18 U.S.C. 1001, LM may result in a fine of up to \$250,000, a prison term not to exceed five year	
7. The mining claims, m	ill or tunnel sites for which this waiver from payment of the maintenance fees	is requested are:
	CLAIM OR SITE NAME	BLM RECORDATION SERIAL NUMBER

35

1

32

6

2

26

75

305

. 1

1.

2. 3.

4. 5.

6. 7.

8.

9.

10.

9

ippewa

2 T 0

H

6

DOC

ROKPP

Foot

Gold#

8

The owner(s) (claimants) of the above mining claims ar	nd sites are:	,	-	AgenT
Mary Nora Hagar (Owner's Name - Please Prin		Poris	Hagar (Owner's Signature)	Colby
310 Kruger Rd. H TX. 762 Dwng's Mailing Address)	ruger Ville	(City)	(St	f, o, H, ate) (Zip Code)
DOMIS Hagan (Owner's Name - Please Print	·	Roris	Hagan (Owner's Signature)	Colly
PO-BOX 495 WINK (Owner's Mailing Address)	1e/man AZ. 85-192	Winkef	man li	<u>3-</u> <u>857/92</u> (Zip Code)
IS NOT LISTED AS AN OWNER O BUT is Appointed (Owner's Name - Please Print	IN ANY of THE 10	-CLAIM'S , pr		
Attorney-in-fact - POAR was sign		8B	(Owner's Signature)	
(Owner's Mailing Address)	ANOZIAA .XI	10.1	(Sta	ate) (Zip Code)
5 # 3		9/14 6102	AC 483	AC247 NEW POA
(Owner's Name - Please Print		JANA ALOT	(Owne ENITERED	SEP 1 8 2019
(Owner's Mailing Address)	STATE OFFICE		C 247 Removed (Sta	te) (Zip Code)
(Continued on page 2)		11/0	15/2019 ps AC113 A current POA wa ris Colby on behalf eanted on 11/01/2019	Entered of Mary Larmon

			4
(Owner's Name - Please Print)	(Owne	er's Signature)	
(Owner's Mailing Address)	(City)	(State)	(Zip Code)
(Owner's Name - Please Print)	(Own	er's Signature)	
(Owner's Mailing Address)	(City)	(State)	(Zip Code)
(Owner's Name - Please Print)	(Own	er's Signature)	
(Owner's Mailing Address)	(City)	(State)	(Zip Code)
(Owner's Name - Please Print)	(Owne	er's Signature)	
	(City)	(State)	(Zip Code)

18 U.S.C. 1001 and 43 U.S.C. 1212 make it a crime for any person knowingly and willfully to make to any department or agency of the United States any false, fictitious or fraudulent statements or representations as to any matter within its jurisdiction.

INSTRUCTIONS

- 1. This certification is made under the provisions of 43 U.S.C. § 1744 and 30 U.S.C. §28-28k and the regulations thereunder (43 CFR Part 3830).
- 2. The claimant(s) must fill in the dates in paragraph 1 for the beginning and ending of the assessment year for which this waiver is sought.
- 3. The claimant(s) must fill in the date in paragraph 2 for the beginning of the assessment year for which this waiver is sought.
- 4. All claim and site names and BLM serial numbers must be listed for the mining claims, mill sites, and tunnel sites for which the waiver is sought.
- 5. All owners of the mining claims, mill sites, and tunnel sites and their addresses must be given.
- 6. This waiver form must be signed by all the claimants or their designated agent, in original form. If an agent is designated, a notarized designation of agent, signed by all of the claimants with proper address given, must be submitted with this waiver.
- 7. This form must be filed no later than September 1st for the upcoming assessment year in the BLM State Office where the mining claims or sites are recorded, or the waiver cannot be granted by the BLM. (Example: To obtain a waiver for the assessment year 2012, which begins on September 1, 2011, you must qualify for and file for a waiver no later than September 1, 2011, in the proper BLM State Office.)
- 8. For all mining claims which require assessment work, you must record an affidavit of labor on or before the December 30th immediately following the filing of this waiver. For all other mining claims or sites waived, you must record a notice of intent to hold on or before the December 30th immediately following the filing of this waiver.
- 9. Mill and tunnel sites may also be listed on this waiver and be waived from payment of the maintenance fee. A notice of intent to hold for these sites is required to be filed by the December 30th following the filing of this waiver.

			VNOTIN
			FOR OFFICIAL USE ONLY
		Not the	2013 VILE SI ID S #31
-11.5		10 m 11 m	BLM AZ STATE OFFICE
(Continued on	page 3)	 m Barrie	(F

2019-0043495 POA 08/21/2019 11:54:35 AM Page: 1 of 6 Leslie M. Hoffman OFFICIAL RECORDS OF YAVAPAI COUNTY \$30.00 DORIS COLBY

ni in the second state of the second state of the second state of the second second second second second second

NIX. ARIZONA

U N

FICE

This document was prepared by: Mary Larman 310 Kruger Road Krugerville, Texas 76227

Return To: Mary Larman 310 Kruger Road Krugerville, Texas 76227

POWER OF ATTORNEY

OF

Mary Larman

NOTICE: THE POWERS GRANTED BY THIS DOCUMENT ARE BROAD AND SWEEPING. THEY ARE EXPLAINED IN THE POWER OF ATTORNEY ACT, CHAPTER XII, TEXAS PROBATE CODE. IF YOU HAVE ANY QUESTIONS ABOUT THESE POWERS, OBTAIN COMPETENT LEGAL ADVICE. THIS DOCUMENT DOES NOT AUTHORIZE ANYONE TO MAKE MEDICAL AND OTHER HEALTH-CARE DECISIONS FOR YOU. YOU MAY REVOKE THIS POWER OF ATTORNEY IF YOU LATER WISH TO DO SO.

DOC#514273021

I. PRINCIPAL AND ATTORNEY-IN-FACT

I, Mary Larman, who reside at 310 Kruger Road, Krugerville, Texas 76227, appoint the following person to serve as my attorney-in-fact, to act for me in any lawful way with respect to the subjects indicated below:

> Doris Colby Dudleyville, Arizona

II. **EFFECTIVE TIME**

This power of attorney is effective immediately and will continue to be effective until my death or until I become disabled or incapacitated. My disability or incapacity will be determined by my physician (or a physician chosen by my attorney-in-fact if I do not have a physician or if my physician is unavailable) and set forth in a written certification.

Pursuant to the Health Insurance Portability and Accountability Act of 1996 ("HIPAA") and all other applicable state and federal laws, and exclusively for the purpose of making a determination of my incapacitation or incapability of managing my financial affairs and obtaining an affidavit of such incapacitation by a physician, I authorize any health care provider to disclose to the person named herein as my "attorney-in-fact" any pertinent individually identifiable health information sufficient to determine whether I am mentally or physically capable of managing my financial affairs. In exercising such authority, my attorney-in-fact constitutes my "personal representative" as defined by HIPAA

AUG 2

III.

POWERS OF ATTORNEY-IN-FACT place, and stead in any way that I myself could with respect to the following matters:

YOUR ATTORNEY-IN-FACT SHALL BE AUTHORIZED TO ENGAGE ONLY IN THOSE ACTIVITIES THAT ARE INITIALED.

mL

BUSINESS OPERATION TRANSACTIONS:

- Buy, sell, expand, reduce, or terminate a business interest, including but not limited to shares in a corporation, membership interests in a limited liability company, and partnership interests in a general, limited, or limited liability partnership.
- Manage and operate any business or business interest that I now have or later acquire, including but not limited to the authority to:
 - Enter into, amend, enforce, and terminate any business contract.
 - Disburse, receive, and demand money in the operation of the business.
 - Merge, reorganize, or sell a business or part of a business.
 - Determine the location, nature, and method of operating the business.
 - Hire and discharge employees and agents.
- If an agent is permitted by law to act for a principal, and subject to the terms of any partnership or operating agreement, perform any duty and exercise any right, power, or privilege that I have under a partnership or operating agreement, to enforce the terms of a partnership or operating agreement, and to defend, arbitrate, and settle any legal proceeding to which I am a party because of membership in a partnership or limited liability company.
- Exercise a right, power, or privilege that I have as the holder of a bond, share, or instrument of similar character and to defend, arbitrate, and settle any legal proceeding to which I am a party because of any bond, share, or similar instrument.

D 2: 46

• Exercise all powers with respect to business operation transactions that I could if present and under no disability.

My attorney-in-fact is empowered to take all further action, including the payment of expenditures and the preparation and execution of all documents, as my attorney-in-fact deems necessary or appropriate to fully effectuate the purposes of the foregoing matters.

3

IV. GENERAL PROVISIONS

- <u>Reliance By Third Parties.</u> I hereby agree that any third party receiving a duly executed copy of this document may rely on and act under it. Revocation or termination of this power of attorney will be ineffective as to a third party unless and until that third party receives actual notice or knowledge of the revocation or termination. For myself and for my heirs, executors, legal representatives, devisees, and assigns, I hereby agree to indemnify and hold harmless any third party from any and all claims because of good faith reliance on this instrument.
- Severability. If any provision in this power of attorney is found to be invalid or unenforceable, this invalidity or unenforceability will not affect the other provisions of this document, and the other provisions will be given effect without the invalid or unenforceable provision.
- <u>Revocation of Prior Powers of Attorney.</u> I revoke all durable powers of attorney naming me as principal executed prior to this document, specifically excluding any health care powers of attorney and advance health care directives.
- 4) <u>Revocation.</u> I may revoke this power of attorney at any time.
- 5) <u>Duty to Inform and Account.</u> My attorney-in-fact shall timely inform me of any actions taken pursuant to this power of attorney. Failure of my attorney-in-fact to inform timely, as to third parties, shall not invalidate any action of the attorney-in-fact. My attorney-in-fact shall provide an accounting for all funds handled and all acts performed as my attorney-infact, but only upon my request or the request of a personal representative or a fiduciary acting on my behalf. Any requirement of my attorney-infact to file inventories and accounts with the county clerk or with the court is specifically waived.
- 6) <u>Compensation and Reimbursement.</u> My attorney-in-fact is entitled to reasonable compensation for services provided on my behalf pursuant to this power of attorney. My attorney-in-fact will be reimbursed for all reasonable expenses incurred relating to his or her responsibilities under this power of attorney.

ENIX, ARIZONA

2019 AUG

- 7) <u>No Personal Benefit.</u> Except as specifically provided in this document, my attorney-in-fact may not personally benefit from any transaction engaged in or on my behalf, or use my assets to discharge any of his or her own legal obligations, excluding me and those I am legally obligated to support.
- 8) <u>Liability of Attorney-in-Fact.</u> All persons or entities that in good faith endeavor to carry out the provisions of this power of attorney will not be liable to me, my estate, or my heirs for any damages or claims arising because of their actions or inactions based on this power of attorney. My estate will indemnify and hold them harmless. A successor attorney-infact will not be liable for the acts of a prior attorney-in-fact.
- 9) <u>Copies.</u> A copy of this power of attorney shall be effective as an original for all purposes.

IN WITNESS WHEREOF, the undersigned has executed this power of attorney on the date set forth below.

aug 2015 Signature of Mary Larman



THE ATTORNEY-IN-FACT OR AGENT, BY ACCEPTING OR ACTING UNDER THE APPOINTMENT, ASSUMES THE FIDUCIARY AND OTHER LEGAL RESPONSIBILITIES OF AN AGENT.


ACKNOWLEDGMENT OF NOTARY PUBLIC


State of Texas County of

On this 7th day of <u>AUGUS</u>, 20/5, before me, the undersigned Notary Public, personally appeared Mary Larman, personally known to me (or proved to me on the basis of satisfactory evidence) to be the individual who signed the foregoing power of attorney and acknowledged to me that he or she executed the same in his or her authorized capacity, and that by such signature, the person executed the instrument.

Witness my hand and seal.

Signature of Notary Public:





6

This document was prepared by: Mary Larman 310 Kruger Road Krugerville, TX 76227 Return to: Mary Larman 310 Kruger Road Krugerville, TX 76227

POWER OF ATTORNEY

OF

MARY LARMAN

2019 NOV -S A II: 01 PHOENIX. ARIZONA

(5095)

Amc 35325

407665

410305

NOTICE THE POWERS GRANTED BY THIS DOCUMENT ARE BROAD AND SWEEPING. THEY ARE EXPLAINED IN THE POWER OF ATTORNEY ACT, CHAPTER XII, TEXAS PROBATE CODE. IF YOU HAVE ANY QUESTIONS ABOUT THESE POWERS, OBTAIN COMPETENT LEGAL ADVICE. THIS DOCUMENT DOES NOT AUTHORIZE ANYONE TOMAKE MEDICAL AND OTHER HEALTH-CARE DECISIONS FOR ME. I UNDERSTAND THAT I MAY REVOKE THIS POWER OF ATTORNEY IF I LATER WISH TO DO SO.

I. PRINCIPAL AND ATTORNEY – IN - FACT

I, MARY LARMAN, who reside at 310 Kruger Road: Krugerville, Texas 76227, appoint the following person to serve as my attorney – in – fact, to act for me in any lawful way with respect to the subjects indicated below:

DORIS COLBY

DUDLEYVILLE, ARIZONA

II. EFFECTIVE TIME

٩,

This Power of Attorney is effective immediately and will continue to be effective until my death, or until I become disabled or incapacitated. My disability or incapacity will be determined by my physician (or a physician chosen by my attorney – in – fact if I do not have a physician or if my physician is unavailable) and set forth in a written certification.

Pursuant to the Health Insurance Portability and Accountability Act of 1996 ("HIPPA") and all other applicable state and federal laws, and exclusively for the purpose of making a determination of my incapacitation or incapability of managing my financial affairs and obtaining an affidavit of such incapacitation by a physician, I authorize any health care provider to disclose to the person named herein as my "attorney – in – fact" any pertinent individually identifiable health information sufficient to determine whether I am mentally or physically capable of managing my financial affairs. In exercising such authority, my attorney-in-fact constitutes my "personal representative" as defined by HIPPA.

HOENIX

HA

AON

0

III. POWERS OF ATTORNEY – IN – FACT

To the extent permitted by law, my attorney – in – fact may act in my name, place, and stead in any way that I myself could with respect to the following matters?

The Attorney – In – Fact SHALL BE AUTHORIZED TO ENGAGE ONLY IN THSE ACTIVITIES THAT ARE INITIALED.

BUSINESS OPERATION TRANSACTIONS

Buy, sell, expand, reduce, or terminate a business interest including, but not
 limited to shares in a corporation, membership interests in a limited liability company, and partnership interests in a general, limited, or limited liability partnership.

Manage and operate any business or business interest that I now have or later acquire, including but not limited to the authority to:

ML *	Enter into, amend, enforce, and terminate any business contract.
mL *	Disburse, receive, and demand money in operation of the business.
mL*	Merge, reorganize, or sell a business or part of a business.
mse*	
m2*	Determine the location, nature, and method of operating the business.
m Le*	Hire and discharge any employees and / or agents.

* If an agent is permitted by law to act for a principal, and subject to the terms of any partnership or operating agreement, perform any duty and exercise any right, power, or privilege that I have under the partnership or operating agreement, to defend, arbitrate, and settle any legal proceeding to which I am a party because of membership in a partnership or limited liability company.

* Exercise a right, power, or privilege that I have as the holder of a bond, share, or instrument of similar character and to defend, arbitrate, and settle any legal proceeding to which I am a party because of any bond, share, or similar instrument.

* Exercise all powers with respect to business operation transactions that I could, if present, and under no disability.

My attorney-in-fact is empowered to take all further action, including the payment of expenditures and preparation and execution of all documents, my attorney-in-fact deems necessary or appropriate to fully effectuate the purposes of the foregoing matters.

3

HOENIX, ARIZONA NOV -5 A II: 01

IV GENERAL PROVISIONS

- 1. <u>Reliance by Third Parties</u>. I hereby agree that any third party receiving a duly executed copy of this document may rely on and act under it. Revocation or termination of this power of attorney will be ineffective as to a third party unless or until that third party receives actual notice or knowledge of the revocation or termination. For myself and for my heirs, executors, legal representatives, devisees, and assigns, I hereby agree to indemnify and hold harmless any third party from any and all claims because of good faith reliance on this instrument.
- Severability. If any provision in this power of attorney is found to be invalid or unenforceable, this invalidity or unenforceability will not affect the other provisions of this document, and the other provisions will be given effect without invalid or unenforceable provision.
- 3. <u>Revocation of Prior Powers of Attorney.</u> I revoke all durable powers of attorney naming me as principal executed prior to this document, specifically excluding any health care powers of attorney and advance health care directives.
- 4. <u>Revocation.</u> I may revoke this power of attorney at any time.
- 5. <u>Duty to Inform and Account.</u> My attorney-in-fact shall timely inform me of any actions taken pursuant to this power of attorney. Failure of my attorney-in-fact to inform timely, as to third parties, shall not invalidate any action of the attorney- in-fact. My attorney-in-fact shall provide an accounting for all funds handled and all acts performed as my attorney-in-fact, but only upon my request or the request of a personal representative or fiduciary acting on my behalf. Any requirement of my attorney-in-fact to file inventories and accounts with the county clerk or with the clerk of court is specifically waived.
- 6. <u>Compensation and Reimbursement.</u> My attorney-in-fact is entitled to reasonable compensation for services provided on my behalf pursuant to this power of attorney. My attorney-in-fact will be reimbursed for all reasonable expenses incurred relating to his or her responsibilities under this power of attorney.
- 7. <u>No Personal Benefit</u>. Except as specifically provided in this document, my attorney-in-fact may not personally benefit from any transaction engaged in or on my behalf, of see my passets to discharge any of his or her own legal obligations, excluding me and those I am legally obligated to support.
- 8. <u>Liability of Attorney-</u>in-Fact. All persons or entities that in good faith endeavor to carry out the provisions of this power of attorney will not be liable to me, my estate, or my heirs for any damages or claims arising because of their actions or inactions based on this power of attorney. My estate will indemnify and hold them harmless. A successor attorney-in-fact will not be liable or the acts of a prior attorney-in-fact.
- 9. Copies. A copy of this power of attorney shall be effective as an original for all purposes.

IN WITNESS WHEREOF, I the undersigned have executed this power of attorney on the date set forth below.

Date: 1 - Mary Karm 4

ACKNOWLEDGEMENT **OF NOTARY PUBLIC**

State of TEXAS

٩,

County of DENTON

50 day of November 20 before me, On this

the undersigned Notary Public, personally appeared Mary Larman, personally known to me (or proved to me on the basis of satisfactory evidence) to be the individual who signed the foregoing power of attorney and acknowledged to me that she executed the same in her authorized capacity, and that by such signature, the person executed the instrument.

Witness my hand and seal.

Shalling Signature of Notary Public: (Meri



20 2019 PHOENIX, ARIZONA NON 5 AII:01 OFFICE

08/21/2019 11:54:35 AM Page: 1 of 3 Leslie M. Hoffman OFFICIAL RECORDS OF YAVAPAI COUNTY \$30.00 DORIS COLBY ADL When Recorded Return Document to: Page: 1 of 3 Many Nora Hagan Larman Hagan Colby WINKelman, AZ. 85192 Check here is this is a change of address. Telephone: E-mail address: AFFIDAVIT OF PERFORMANCE OF ANNUAL WORK 1. State of Arizona, County of <u>Varapar</u>ss: 2. I (Name) <u>Mary Nora Hagan harman</u> 3. Reside at (Address) <u>310 Knuger Rd.</u> ENIX. ARIZONA BLM Date Stamp City KnugerVille County Denton 100 State 7X-Zip 76227 being duly sworn, depose and say that I am a citizen of the United States, more than eighteen years of age, and that all of the facts set forth in this affidavit, subject to the provisions and penalties of 18 U.S.C. 1001 pertaining to the filing of false, fictitious, or fraudulent statements with the United States, are true and correct according to the best of my knowledge, information and belief. 4. Owner's name and address (If not shown in Items 1-3 above). 5. That I am personally acquainted with the mining claim(s). The work and improvements were made by and at the expense of the owner(s) of said claim(s). Said contiguous group of claims, listed on this document, are situated in the Copper Basimptional) Mining District; Yavapal County, Arizona.

Line No.	AMC NUMBER	CLAIM/SITE NAME .	COUNTY RECORDER DATA (If available)	TWP	RNG	SEC
1 💱	353276	Chippewa	372 4147	13 N	3W	17-18
2	353275	SIDUX	3724148	13 N	3W	17-18
3	407667	BUCK		13 N	3W	17
4	407668	Butte		13 IV	3W	17
5	407669	Chareokee		13 N	3W	18
6	407677	Hopi		13 N	3W	17

Form: MCF108 Revised July 2014 Page 1 of 2

Attached to PEA as a Reference,

AFFIDAVIT OF PERFORMANCE OF ANNUAL WORK - page 2

	BLM Date Stamp	ARIZO	2019 MIG 21 P 2:	RECEIVED PER
1º 407678 NaV2JO		13/10	310	H 18
8 407666 Black FOOT		13N	3W	18
9 407676 Flour Gold \$		13 N	3W	18
10 410305 DOC		13 N	3W	17-18

6. That between the dates starting at 12 o'clock noon on September 1, 20 _____ and ending at 12 o'clock noon on September 1, 20 _____ at least \$ ______ dollars worth of work and improvements were done and performed upon said claim(s) or upon one or more of a contiguous group of claims for the benefit of all, wholly or partly outside of a contiguous group of claims for the benefit of all, not including the location work.


7. That the following persons were employed to perform the work and improvements described herein:

performed Signature: 9. Dated. $\varsigma_{\overline{}}$ 19 SUBSCRIBED AND SWORN TO before me, a Notary Public, this X day of 20 comb Bv: ons 0 XENALYNN PANULHATORI Notary Public - St a of Arba Notary Public VALAPAI COUNTY 2023 Expires June 19, 2023 My Commission Expires No. of Claims: **Bureau of Land Management** Check No .: CG Arizona State Office www.blm.gov/az Receipt No .: 4 For BLM Use Only Form: MCF108

Revised July 2014 Page 2 of 2

This form is available from the Arizona Geological Survey and may be reproduced.

and harman, a Referance harman, S e 0 93 BLM AZ STATE OFFICE Albent & Bernice Heck, Zrd 50 2019 AUG 21 P 2:43 PUPA 5 Marxe Joshua MENIX. ARIZONA Guarl. bh.Ed 00 Attached to new 66, + 0 N 2 0 N Holcomb Jr., Col 0 2 ð DQ ben na AN S Doris NILA 40, 9 0 NZ 0 4 DONZIL 2 Micha NIMP 510 0 6 2 A R A





United States Department of the Interior

BUREAU OF LAND MANAGEMENT Arizona State Office One North Central Avenue, Suite 800 Phoenix, Arizona 85004-4427 www.blm.gov/az/

OCT 1 8 2019

In Reply Refer To: 3800 (9200) PB AMC35325; AMC407665; AMC410305

11/05/2019 WVR CURED A Newely Executed POA was submitted in Person From Doris Hagan Colby. AC247 Removed Re 113 Entered, BB

CERTIFIED MAIL - RETURN RECEIPT REQUESTED No. 9214 8901 9403 8395 7992 53

NOTICE

MARY N LARMAN	:	This Notice Affects Those Claims
310 KRUGER RD	÷.	Shown in the Block Below.
KRUGERVILLE, TX 76227-9534	:	

AMC353275; AMC353276; AMC407666 THROUGH AMC407669; AMC407676 THROUGH AMC407678; AMC410305 SIOUX, CHIPPEWA, BLACK FOOT, BUCK, BUTTE, CHAREOKEE, FLOUR GOLD #8, HOPI, NAVAJO, DOE

Maintenance Fee Waiver Held for Rejection

This office received the Maintenance Fee Waiver Certification (waiver) for the above listed mining claim(s). The waiver is not properly completed and does not meet the annual filing requirements.

In accordance with 43 Code of Federal Regulations (CFR) 3835.10, the name, address, and original signatures of all owners of the mining claim must be included on the waiver form. Please correct the discrepancy as noted below:

Doris Hagan Colby signed the waiver on behalf of Mary Nora Hagan Larman, the execution date on the attached Power of Attorney document reads August 7, 2015. If an agent signs, they should identify themself as signing on behalf of an owner, and a Power of Attorney must accompany the waiver. The execution date on the Power of Attorney document must be current within 3 years. Therefore you must submit a current Power of Attorney document.

In order to correct the defect in the waiver, per 43 CFR 3835.93, you must provide this office with the requested information within 60 days of your receipt of this notice. If you are unable to provide this information, you have the option of paying the annual maintenance fee of \$165 per claim (\$165 per 20 acres for placer claims larger than 20 acres). If we do not receive the

requested corrections or the maintenance fees within the 60 day time frame, the claim(s) will be declared forfeited and closed.

If additional information is required, please contact Pauline Brown at 602-417-9360. Please include your AMC serial number(s) on all correspondence.

Sincerely,

Elena Fink Deputy State Director Lands, Minerals and Energy Division

Enclosure(s)

ł

US Department of the Interior Bureau of Land Management 1 N Central Ave Ste 800 Phoenix, AZ 85004

*



MARY N LARMAN 310 KRUGER RD KRUGERVILLE TX 76227-9534



Date Produced: 10/28/2019

ConnectSuite Inc.:

The following is the delivery information for Certified Mail[™]/RRE item number 9214 8901 9403 8395 7992 53. Our records indicate that this item was delivered on 10/24/2019 at 12:36 p.m. in AUBREY, TX 76227. The scanned image of the recipient information is provided below.

Signature of Recipient :



Address of Recipient :

310 KRUGER RD KRUGERVILLE, TX 76227

Thank you for selecting the Postal Service for your mailing needs. If you require additional assistance, please contact your local post office or Postal Service representative.

Sincerely, United States Postal Service

The customer reference number shown below is not validated or endorsed by the United States Postal Service. It is solely for customer use.

UNITED STATES DEPARTMENT OF THE INTERIOR (January 2017) BUREAU OF LAND MANAGEMENT MAINTENANCE FEE WAIVER CERTIFICATION	407665 FORM APPROVED OMB NO. 1004-0114
SEE INSTRUCTIONS ON PAGE 2 19	Expires: January 31, 2020

1. This small miner waiver is filed for the assessment year beginning on September 1, 2047 and ending on September 1, 2046

The undersigned and all related parties owned ten or fewer mining claims, mill, or tunnel sites located and maintained on Federal lands in the United States of America on September 1, 2017 2.

3. The undersigned have performed the assessment work required by law for each mining claim listed prior to filing this waiver and understand that by filing this form, the undersigned must file an affidavit of assessment work with the Bureau of Land Management (BLM) by the December 30th following the filing of this waiver.

4. The undersigned understand that if the assessment work obligation has not yet come due under 30 U.S.C. 28 (for those claims in their first assessment year only), a notice of intent to hold reciting this condition must be recorded by the December 30th following the filing of this waiver.

5. The undersigned understand that mill and tunnel sites may also be listed on this waiver and be waived from payment of the maintenance fee, and that a notice of intent to hold for these sites is required to be filed with the BLM by the December 30th following the filing of this waiver.

6 The undersigned understand and acknowledge that pursuant to 43 U.S.C. 1212 and 18 U.S.C. 1001, the filing or recording of a false, fictitious, or fraudulent document with the BLM may result in a fine of up to \$250,000, a prison term not to exceed five years, or both.

7. The mining claims, mill or tunnel sites for which this waiver from payment of the maintenance fees is requested are:

CLAIM OR SITE NAME	BLM RECORDATION SERIAL NUMBER
1. Chippewa	353276
2. SIOUX	353275
3. BUCH	407667
4. BUTTE	407668
5. Chareokee	407669
6. HOPI	407672
1. NavaJo	407678
8. BIJCK FOOT	407666
9. FLOUR GOLD # 8	407676
10. poe	410305
The owner(s) (claimants) of the above mining claims and sites are:	Agent
Owner's Name - Please Print)	15 Hagan Colby (Owner's signature) Po.A.
(Owner's Name - Please Print) <u>310 Kruger Rd. Kruger I</u> /1/e TX: 262 Dupper's Mailing Address) (C	(State) (Zip Code)
Pohis Hagan Colby Doris (Owner's Name - Please Print) Po-Box 495 Winkelman Ad. Winke (Owner's Mailing Address) 85192	Hagen Colley (Oxper's Signature) Iman Dz. 851/92 (Ty) (Zip Code)
ITS NOT LISTED AS AN OWNER ON ANY of THE 10-CLAIM'S, DB	
BUT is Appointed (Owner's Name - Please Print)	(Owner's Signature)
Attorney-in-tact: PEAR backs signed on 8/7/2015, ps (Owner's Mailing Address) VNOZINY 'XINGL (C	'ity) (State) (Zip Code)
E 11 2	A - UNO NEED A NEW PIA
(Owner's Name - Please Print)	OwneENTERED SEP 18 2019
-	CONCENTRATION OF I 0 2013
Owner's Mailing Address)	City) (State) (Zip Code)
(Continued on page 2)	

■III 副心理制度的现在,我们是我们的问题,我们就是我们的问题。

AU6 2

U

2:46

FICE

NIX. ARIZONA

This document was prepared by: Mary Larman 310 Kruger Road Krugerville, Texas 76227

Return To: Mary Larman 310 Kruger Road Krugerville, Texas 76227

POWER OF ATTORNEY

OF

Mary Larman

NOTICE: THE POWERS GRANTED BY THIS DOCUMENT ARE BROAD AND SWEEPING. THEY ARE EXPLAINED IN THE POWER OF ATTORNEY ACT, CHAPTER XII, TEXAS PROBATE CODE. IF YOU HAVE ANY QUESTIONS ABOUT THESE POWERS, OBTAIN COMPETENT LEGAL ADVICE. THIS DOCUMENT DOES NOT AUTHORIZE ANYONE TO MAKE MEDICAL AND OTHER HEALTH-CARE DECISIONS FOR YOU. YOU MAY REVOKE THIS POWER OF ATTORNEY IF YOU LATER WISH TO DO SO.

DOC#514273021

I. PRINCIPAL AND ATTORNEY-IN-FACT

I, Mary Larman, who reside at 310 Kruger Road, Krugerville, Texas 76227, appoint the following person to serve as my attorney-in-fact, to act for me in any lawful way with respect to the subjects indicated below:

Doris Colby Dudleyville, Arizona

II. EFFECTIVE TIME

This power of attorney is effective immediately and will continue to be effective until my death or until I become disabled or incapacitated. My disability or incapacity will be determined by my physician (or a physician chosen by my attorney-in-fact if I do not have a physician or if my physician is unavailable) and set forth in a written certification.

Pursuant to the Health Insurance Portability and Accountability Act of 1996 ("HIPAA") and all other applicable state and federal laws, and exclusively for the purpose of making a determination of my incapacitation or incapability of managing my financial affairs and obtaining an affidavit of such incapacitation by a physician, I authorize any health care provider to disclose to the person named herein as my "attorney-in-fact" any pertinent individually identifiable health information sufficient to determine whether I am mentally or physically capable of managing my financial affairs. In exercising such authority, my attorney-in-fact constitutes my "personal representative" as defined by HIPAA.

AUG

N

D N

5

X. ARIZ

III. POWERS OF ATTORNEY-IN-FACT

To the extent permitted by law, my attorney-in-fact may act in my names place, and stead in any way that I myself could with respect to the following matters:

YOUR ATTORNEY-IN-FACT SHALL BE AUTHORIZED TO ENGAGE ONLY IN THOSE ACTIVITIES THAT ARE INITIALED.



BUSINESS OPERATION TRANSACTIONS:

- Buy, sell, expand, reduce, or terminate a business interest, including but not limited to shares in a corporation, membership interests in a limited liability company, and partnership interests in a general, limited, or limited liability partnership.
- Manage and operate any business or business interest that I now have or later acquire, including but not limited to the authority to:
 - Enter into, amend, enforce, and terminate any business contract.
 - Disburse, receive, and demand money in the operation of the business.
 - Merge, reorganize, or sell a business or part of a business.
 - Determine the location, nature, and method of operating the business.
 - Hire and discharge employees and agents.
- If an agent is permitted by law to act for a principal, and subject to the terms of any partnership or operating agreement, perform any duty and exercise any right, power, or privilege that I have under a partnership or operating agreement, to enforce the terms of a partnership or operating agreement, and to defend, arbitrate, and settle any legal proceeding to which I am a party because of membership in a partnership or limited liability company.
- Exercise a right, power, or privilege that I have as the holder of a bond, share, or instrument of similar character and to defend, arbitrate, and settle any legal proceeding to which I am a party because of any bond, share, or similar instrument.

D

ŝ

 Exercise all powers with respect to business operation transactions that I could if present and under no disability.

My attorney-in-fact is empowered to take all further action, including the payment of expenditures and the preparation and execution of all documents, as my attorney-in-fact deems necessary or appropriate to fully effectuate the purposes of the foregoing matters.

IV. GENERAL PROVISIONS

 <u>Reliance By Third Parties.</u> I hereby agree that any third party receiving a duly executed copy of this document may rely on and act under it. Revocation or termination of this power of attorney will be ineffective as to a third party unless and until that third party receives actual notice or knowledge of the revocation or termination. For myself and for my heirs, executors, legal representatives, devisees, and assigns, I hereby agree to indemnify and hold harmless any third party from any and all claims because of good faith reliance on this instrument. 3

MIX, ARIZONA

N

10

- Severability. If any provision in this power of attorney is found to be invalid or unenforceable, this invalidity or unenforceability will not affect the other provisions of this document, and the other provisions will be given effect without the invalid or unenforceable provision.
- <u>Revocation of Prior Powers of Attorney</u>. I revoke all durable powers of attorney naming me as principal executed prior to this document, specifically excluding any health care powers of attorney and advance health care directives.
- 4) <u>Revocation.</u> I may revoke this power of attorney at any time.
- 5) Duty to Inform and Account. My attorney-in-fact shall timely inform me of any actions taken pursuant to this power of attorney. Failure of my attorney-in-fact to inform timely, as to third parties, shall not invalidate any action of the attorney-in-fact. My attorney-in-fact shall provide an accounting for all funds handled and all acts performed as my attorney-infact, but only upon my request or the request of a personal representative or a fiduciary acting on my behalf. Any requirement of my attorney-infact to file inventories and accounts with the county clerk or with the court is specifically waived.
- 6) <u>Compensation and Reimbursement.</u> My attorney-in-fact is entitled to reasonable compensation for services provided on my behalf pursuant to this power of attorney. My attorney-in-fact will be reimbursed for all reasonable expenses incurred relating to his or her responsibilities under this power of attorney.

- 7) <u>No Personal Benefit.</u> Except as specifically provided in this document, my attorney-in-fact may not personally benefit from any transaction engaged in or on my behalf, or use my assets to discharge any of his or her own legal obligations, excluding me and those I am legally obligated to support.
- 8) <u>Liability of Attorney-in-Fact.</u> All persons or entities that in good faith endeavor to carry out the provisions of this power of attorney will not be liable to me, my estate, or my heirs for any damages or claims arising because of their actions or inactions based on this power of attorney. My estate will indemnify and hold them harmless. A successor attorney-infact will not be liable for the acts of a prior attorney-in-fact.
- 9) <u>Copies.</u> A copy of this power of attorney shall be effective as an original for all purposes.

IN WITNESS WHEREOF, the undersigned has executed this power of attorney on the date set forth below.

Date: 7 Aug 2015 Mary Zar Signature of Mary Larman Xarm



THE ATTORNEY-IN-FACT OR AGENT, BY ACCEPTING OR ACTING UNDER THE APPOINTMENT, ASSUMES THE FIDUCIARY AND OTHER LEGAL RESPONSIBILITIES OF AN AGENT.

ACKNOWLEDGMENT OF NOTARY PUBLIC

State of Texas County of

On this <u>7</u>th day of <u>Hugust</u>, 20<u>15</u>, before me, the undersigned Notary Public, personally appeared Mary Larman, personally known to me (or proved to me on the basis of satisfactory evidence) to be the individual who signed the foregoing power of attorney and acknowledged to me that he or she executed the same in his or her authorized capacity, and that by such signature, the person executed the instrument.

Witness my hand and seal.

Signature of Notary Public:


KARA LUGO Notary Public State of Texas

My Comm. Expires 01-15-2018

X. ARIZONA U 2 45 FICE

harman, Marx4 Joshua Larman, S AlbenTy Bernice Heck 0 40 G.Uarl 121 4BW1 5 04 N (0/6) Holcomb Jr. 50 & Doris 2 40 424 0 NZ O DONALD Edwin VICHA Q 2 R

. :



21COMb Jr. 407665 2018-0044506 ADL 08/28/2018 10:13:53 AM Page: 1 of 2 Leslie M. Hoffman OFFICIAL RECORDS OF YAVAPAI COUNTY \$15.00 DORIS HAGAN COLBY Page: 1 of 2 Check here is this is a change of address. 建用 制作进制的制度,同时的分组 如果的特殊性的 化合物化合物化合物化合物化合物化合物化合物 Telephone: E-mail address: 410305

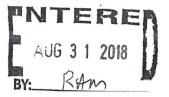
AFFIDAVIT OF PERFORMANCE OF ANNUAL WORK				Charles and a second	
1. State of Arizona, County of <u>VAVAPRI</u> ss: 2. I (Name) <u>DANALA FE HOLCOMB</u> <u>JF</u> 3. Reside at (Address) <u>4244</u> <u>NAPAL</u> <u>Dudd lexville</u> <u>AZ</u> <u>P.D.Box495</u> City <u>Wilkelman</u> <u>County</u> <u>PiNal</u>	BLM Date Stamp	PHOENIX, ARIZONA	2018 AUG 29 P 1: 54	PLM AZ STATE OFFICE	
State AZ Zip 85192 heing duly sworn descent and any that I am			~		

State<u>j 17, 2p 0 3 17 2</u> being duly sworn, depose and say that I am a citizen of the United States, more than eighteen years of age, and that all of the facts set forth in this affidavit, subject to the provisions and penalties of 18 U.S.C. 1001 pertaining to the filling of false, fictitious, or fraudulent statements with the United States, are true and correct according to the best of my knowledge, information and belief. 4. Owner's name and address (if not shown in items 1-3 above).

5. That I am personally acquainted with the mining claim(s). The work and improvements were made by and at the expense of the owner(s) of said claim(s). Said contiguous group of claims, listed on this document, are situated in the

Cop	pe	or Bas	(optional) Mining District;	Xavapai		Arizona.	
	Line No.	AMC NUMBER	CLAIM/SITE NAME	COUNTY RECORDER DATA (If available)	TWP	RNG	SEC
	1	407686	Rose.	-	13N	3W	17
40 - X - 1	2	407679	Plymouth		13 N	3N	8
	3	407680	Plymouth #2		13N	34)	8
	4	407681	Plymouth #3		13N	34	8
	5	487682	Plymouth #4	- <i>1</i>	13 N	3W	8
	6	407683	Plymouth #5		13N	3W	8

Form: MCF108 Revised July 2014 Page 1 of 2



			BLM Date Stamp	PHOENIX, ARIZON	2018 AUG 29 P 1:	
7 407684 1	1/mouth			13 N	F3W	8
8 407685 F	mouth#7			13 N	13W	8
9 40671	Fillch			<u>13 N</u>	3W	8
10 4/0306 /	FINCH#2	<u>,, </u>		13 N	13W	8

6. That between the dates starting at 12 o'clock noon on September 1, 20 //2 and ending at 12 o'clock noon on September 1, 20 //2 at least $\frac{1}{2000}$ dollars worth of work and improvements were done and performed upon said claim(s) or upon one or more of a contiguous group of claims for the benefit of all, wholly or partly outside of a contiguous group of claims for the benefit of all, not including the location work.

7 That the following persons were employed to perform	the work and Improvements described herein:
Edwin Colly, Pamela a & dward H	Martinez, Dominick martines, anthony nop
David Scott Aerman formed were:	unnal Contreas, Warght + Briggo sike.
Crearses with Back Lopert 4	toused brush, Dug Samples
to be Sent to Cusatury	
9. Dated: 8 28 - (8 Signature:	
SUBSCRIBED AND SWORN TO before me, a Notary F	Public, this 28 day of <u>August</u> 2018
By: Donald E Holcomb Jr	
Notary Public Mich. D. Retter	Micki G. Ritter Notary Public Yevapei County, Arizone
My Commission Expires	My Comm. Expires 03-14-2019
,	No. of Claims: $10 \times \$10 = \100 ,
Bureau of Land Management	Check No.: 668 Init. 200
Arizona State Office www.blm.gov/az	Receipt No.: 4249032
	For BLM Use Only

ana Tang t

Form: MCF108 Revised July 2014 Page 2 of 2

This form is available from the Arizona Geological Survey and may be reproduced.

Page 1 of 1

Receipt

United States Department of the Interior Bureau of Land Management	Receipt		
DIV OF LANDS, MINRLS & ENERGY ONE N CENTRAL AVE PHOENIX, AZ 85004 -4427 Phone: 602-417-9200	No:	4249032	2
Transaction #: 4364509			
Date of Transaction: 08/29/2018			
CUSTOMER:			- /
DONALD HOLCOMB	· · · · · · · · · · · · · · · · · · ·		
PO BOX 495			
WINKELMAN.AZ 85192-0011 US			

LINE #	QTY	DESCRIPTION	REMARKS	UNIT PRICE	TOTAL
1	1.00	,	2018 POL & 2019 WAIV (10)	- n/a -	100.00
			TOTA	AL:	\$100.00

	PAYMENT INFORMATION								
1	AMOUNT:	100.00	POSTMARKED:	N/A					
	TYPE:	CHECK	RECEIVED:	08/29/2018					
	CHECK NO:	668							
	NAME:	HOLCOMB, DONALD							
		PO BOX 495							
		WINKELMAN AZ 85192-0011 US							

REMARKS

This receipt was generated by the automated BLM Collections and Billing System and is a paper representation of a portion of the official electronic record contained therein.


2018-0044508 ADL 08/28/2018 10:13:53 AM Page: 1 of 2 DESLIE M. Hoffman OFFICIAL RECORDS OF YAVAPAI COUNTY \$15.00 407665 85 建用 制作的现在分词使用于特别的关系的分词 法有利的 计算机分子 Check here is this is a change of address. Telephone: 10305 E-mail address:

AFFIDAVIT OF PERFORMANCE OF ANNUAL WORK					
1. State of Arizona, County of <u>VZVZ PZI</u> ss: 2. I (Name) <u>Mary Norz Hagan Larman</u> 3. Reside at (Address) <u>310 Kruger Rd.</u>	BLM Date Stamp	PHOENIX. ARIZ	2018 AUG 29 P	RECEIVED BIM AZ STATE OF	
City Knyger Ville County Depton		NO	2:0	IFFIC	
State X Zip 26227 being duly sworn, depose and say that I am	a citizen of ti	ne United	C) States	m . more that	

eightéen years of age, and that all of the facts set forth in this affidavit, subject to the provisions and penalties of 18 U.S.C. 1001 pertaining to the filling of false, fictitious, or fraudulent statements with the United States, are true and correct according to the best of my knowledge, information and bellef. 4. Owner's name and address (if not shown in items 1-3 above).

5. That I am personally acquainted with the mining claim(s). The work and improvements were made by and at the expense of the owner(s) of said claim(s). Said contiguous group of claims, listed on this document, are situated in the

Cop	pe	r Basi	M(optional) Mining District; _	Yallapai	County,	Arizona.	
ę	Line No.	AMC NUMBER	CLAIM/SITE NAME	COUNTY RECORDER DATA (If available)	TWP	RNG	SEC
1. K	1	353276	Chippewa	372 4147	13N	3W	17-18
5 	2	353275	SIOUX	372 4148	13 N	3W	17-18
	3	407667	BUCK		13 N	3W	17
	4	407668	Butte		13 N	3W	12
	5	407669	Charcokee		13N	3W	18
	6	407677	Hopi		1311	34	17



	BLM Date Stamp	PHOENIX, ARIZONA
7 407678 NAVATO		131 31 18
8 407666 Black FOOT		13N 3W 18
9 407676 Flour Gold #8		13N 3W 18
10 4/0305 DOC		13N 3W 17-18

6. That between the dates starting at 12 o'clock noon on September 1, 20 <u>12</u> and ending at 12 o'clock noon on September 1, 20 <u>18</u> at least \$ <u>1,000,00</u> dollars worth of work and improvements were done and performed upon said claim(s) or upon one or more of a contiguous group of claims for the benefit of all, wholly or partly outside of a contiguous group of claims for the benefit of all, not including the location work.

	n the work and improvements described herein: Edurn + Do
Colley, Sonala for Comby Spring all	Ang & Bue Halland, Hargyno Brig
Pany + Edward Martinez, Oprining mar	times anthomy nopice
8. That the work and improvements performed were:	Routed Back Har for poalution of
new Samples to be tim	Ted at assay in Fored & losed
Brush /	1 mary
9. Dated: 08-27-18 Signature: Norce A	talcomt Colby P.OA. Jas Farma
	Public this 27 TH day of AVGUST 20 18
SUBSCRIBED AND SWORN TO before me, a Notary I	Public, this <u>27</u> day of <u>AVGUST</u> 20 18
BY: DORIS HELCOMB COLBY	VILLIAM M PRARIO
Notary Public	Notary Public - Arizona Yavapai County
My Commission Expires JAN 10 2022	My Comm. Expires Jan 10, 2022
	No. of Claims: $/O$ x \$10 = $\frac{4}{00}$.
Bureau of Land Management	Check No.: 668 Init. 286
Arizona State Office	Receipt No.: 4249060
	For BLM Use Only

Form: MCF108 Revised July 2014 Page 2 of 2

This form is available from the Arizona Geological Survey and may be reproduced.

2018-0044509 POA 08/28/2018 10:13:53 AM Page: 1 of 6 Leslie M. Hoffman OFFICIAL RECORDS OF YAVAPAI COUNTY \$11.00 DORIS HAGAN COLBY

劉川 新川 - Child (HAL) HAL (HAL) HAL (HAL) HAC HAV' NAME (HAL) (HAL) 劉小、劉川 (H

This document was prepared by: Mary Larman 310 Kruger Road Krugerville, Texas 76227

Return To: Mary Larman 310 Kruger Road Krugerville, Texas 76227

POWER OF ATTORNEY

OF

Mary Larman

NOTICE: THE POWERS GRANTED BY THIS DOCUMENT ARE BROAD AND SWEEPING. THEY ARE EXPLAINED IN THE POWER OF ATTORNEY ACT, CHAPTER XII, TEXAS PROBATE CODE. IF YOU HAVE ANY QUESTIONS ABOUT THESE POWERS, OBTAIN COMPETENT LEGAL ADVICE. THIS DOCUMENT DOES NOT AUTHORIZE ANYONE TO MAKE MEDICAL AND OTHER HEALTH-CARE DECISIONS FOR YOU. YOU MAY REVOKE THIS POWER OF ATTORNEY IF YOU LATER WISH TO DO SO.

PHOENIX, ARIZONA

DOC#514273021

1 2015 AUG 29 P 2:00

BEW VZ STATE OFFICE

I. PRINCIPAL AND ATTORNEY-IN-FACT

I, Mary Larman, who reside at 310 Kruger Road, Krugerville, Texas 76227, appoint the following person to serve as my attorney-in-fact, to act for me in any lawful way with respect to the subjects indicated below:

Doris Colby Dudleyville, Arizona

II. EFFECTIVE TIME

- 1

This power of attorney is effective immediately and will continue to be effective until my death or until I become disabled or incapacitated. My disability or incapacity will be determined by my physician (or a physician chosen by my attorney-in-fact if I do not have a physician or if my physician is unavailable) and set forth in a written certification.

Pursuant to the Health Insurance Portability and Accountability Act of 1996 ("HIPAA") and all other applicable state and federal laws, and exclusively for the purpose of making a determination of my incapacitation or incapability of managing my financial affairs and obtaining an affidavit of such incapacitation by a physician, I authorize any health care provider to disclose to the person named herein as my "attorney-in-fact" any pertinent individually identifiable health information sufficient to determine whether I am mentally or physically capable of managing my financial affairs. In exercising such authority, my attorney-in-fact constitutes my "personal representative" as defined by HIPAA.

III. POWERS OF ATTORNEY-IN-FACT

To the extent permitted by law, my attorney-in-fact may act in my name, place, and stead in any way that I myself could with respect to the following matters:

YOUR ATTORNEY-IN-FACT SHALL BE AUTHORIZED TO ENGAGE ONLY IN THOSE ACTIVITIES THAT ARE INITIALED.

PHOENIX, ARIZONA

00 S C PS 3UA 8105

BUM AZ STATE OFFICE



BUSINESS OPERATION TRANSACTIONS:

• Buy, sell, expand, reduce, or terminate a business interest, including but not limited to shares in a corporation, membership interests in a limited liability company, and partnership interests in a general, limited, or limited liability partnership.

 Manage and operate any business or business interest that I now have or later acquire, including but not limited to the authority to:

- Enter into, amend, enforce, and terminate any business contract.
- Disburse, receive, and demand money in the operation of the business.
- Merge, reorganize, or sell a business or part of a business.
- Determine the location, nature, and method of operating the business.
- Hire and discharge employees and agents.
- If an agent is permitted by law to act for a principal, and subject to the terms of any partnership or operating agreement, perform any duty and exercise any right, power, or privilege that I have under a partnership or operating agreement, to enforce the terms of a partnership or operating agreement, and to defend, arbitrate, and settle any legal proceeding to which I am a party because of membership in a partnership or limited liability company.
- Exercise a right, power, or privilege that I have as the holder of a bond, share, or instrument of similar character and to defend, arbitrate, and settle any legal proceeding to which I am a party because of any bond, share, or similar instrument.
- Exercise all powers with respect to business operation transactions that I could if present and under no disability.

My attorney-in-fact is empowered to take all further action, including the payment of expenditures and the preparation and execution of all documents, as my attorney-in-fact deems necessary or appropriate to fully effectuate the purposes of the foregoing matters.

IV. GENERAL PROVISIONS

2

- <u>Reliance By Third Parties.</u> I hereby agree that any third party receiving a duly executed copy of this document may rely on and act under it. Revocation or termination of this power of attorney will be ineffective as to a third party unless and until that third party receives actual notice or knowledge of the revocation or termination. For myself and for my heirs, executors, legal representatives, devisees, and assigns, I hereby agree to indemnify and hold harmless any third party from any and all claims because of good faith reliance on this instrument.
- Severability. If any provision in this power of attorney is found to be invalid or unenforceable, this invalidity or unenforceability will not affect the other provisions of this document, and the other provisions will be given effect without the invalid or unenforceable provision.
- 3) <u>Revocation of Prior Powers of Attorney.</u> I revoke all durable powers of attorney naming me as principal executed prior to this document, specifically excluding any health care powers of attorney and advance health care directives.
- 4) <u>Revocation.</u> I may revoke this power of attorney at any time.
- 5) Duty to Inform and Account. My attorney-in-fact shall timely inform me of any actions taken pursuant to this power of attorney. Failure of my attorney-in-fact to inform timely, as to third parties, shall not invalidate any action of the attorney-in-fact. My attorney-in-fact shall provide an accounting for all funds handled and all acts performed as my attorney-in-fact, but only upon my request or the request of a personal representative or a fiduciary acting on my behalf. Any requirement of my attorney-in-fact to file inventories and accounts with the county clerk or with the court is specifically waived.
- 6) <u>Compensation and Reimbursement.</u> My attorney-in-fact is entitled to reasonable compensation for services provided on my behalf pursuant to this power of attorney. My attorney-in-fact will be reimbursed for all reasonable expenses incurred relating to his or her responsibilities under this power of attorney.

PHOENIX, ARIZONA

P2:1 9 P2 BUA 8105

BI W VZ STATE OFFICE

- 7) <u>No Personal Benefit.</u> Except as specifically provided in this document, my attorney-in-fact may not personally benefit from any transaction engaged in or on my behalf, or use my assets to discharge any of his or her own legal obligations, excluding me and those I am legally obligated to support.
- 8) <u>Liability of Attorney-in-Fact.</u> All persons or entities that in good faith endeavor to carry out the provisions of this power of attorney will not be liable to me, my estate, or my heirs for any damages or claims arising because of their actions or inactions based on this power of attorney. My estate will indemnify and hold them harmless. A successor attorney-infact will not be liable for the acts of a prior attorney-in-fact.
- 9) <u>Copies.</u> A copy of this power of attorney shall be effective as an original for all purposes.

IN WITNESS WHEREOF, the undersigned has executed this power of attorney on the date set forth below.

Date: 7 Aug 2015 Mary Zar Signature of Mary Larman

2018 AUG 29 P 1: 50 PHOENIX, ARIZONA

THE ATTORNEY-IN-FACT OR AGENT, BY ACCEPTING OR ACTING UNDER THE APPOINTMENT, ASSUMES THE FIDUCIARY AND OTHER LEGAL RESPONSIBILITIES OF AN AGENT.


ACKNOWLEDGMENT OF NOTARY PUBLIC

State of Texas enton County of

On this <u>7</u>th day of <u>AUJUS</u>, 20<u>7</u>, before me, the undersigned Notary Public, personally appeared Mary Larman, personally known to me (or proved to me on the basis of satisfactory evidence) to be the individual who signed the foregoing power of attorney and acknowledged to me that he or she executed the same in his or her authorized capacity, and that by such signature, the person executed the instrument.

Witness my hand and seal.

Signature of Notary Public:



2018 AUG 29 P 1: 5 PHOENIX, ARIZONA

United States Department of the Interior Bureau of Land Management DIV OF LANDS, MINRLS & ENERGY ONE N CENTRAL AVE PHOENIX, AZ 85004 -4427 Phone: 602-417-9200

Receipt

No:

4249060

Transaction #: 4364544 Date of Transaction: 08/29/2018

CUSTOMER:

MARY LARMAN 310 KRUGER RD KRUGERVILLE,TX 76227-9534 US

LINE #	QTY	DESCRIPTION	REMARKS	UNIT PRICE	TOTAL
1	1.00	LOCATABLE MINERALS / MINING CLAIMS- NOT NEW-UNADJUD,ONE AUTH NO. ONLY / MINING CLAIM MONEY RECEIVED CASES: AMC353276/\$100.00	2018 POL &	- n/a -	100.00
			TOTA	L:	\$100.00

		PAYMENT INFORMATION		
1	AMOUNT:	100.00	POSTMARKED:	N/A
	TYPE:	CHECK	RECEIVED:	08/29/2018
	CHECK NO:	668		
		COLBY, DORIS H	•	
		PO BOX 495		
		WINKELMAN AZ 85192 US		

REMARKS

This receipt was generated by the automated BLM Collections and Billing System and is a paper representation of a portion of the official electronic record contained therein.

Form 3830-2 (January 2017)	NITED STATES DEPAENT OF THE INTERIOR BUREAU OF LAND MANAGEMENT MAINTENANCE FEE WAIVER CERTIFICAT	433 ION	353215 Horm Approved OMB NO. 1004-0114
	SEE INSTRUCTIONS ON PAGE 2	18 DAC	Expires: January 31, 2020 $\cancel{9}$ $\cancel{4}$ $\cancel{2}$
1. This small miner waive	er is filed for the assessment year beginning on September 1,	2017 and ending on Septembe	r 12018

2. The undersigned and all related parties owned ten or fewer mining claims, mill, or tunnel sites located and maintained on Federal lands in the United States of America on September 1, 2017 2018

The undersigned have performed the assessment work required by law for each mining claim listed prior to filing this waiver and understand that by filing this form, 3. the undersigned must file an affidavit of assessment work with the Bureau of Land Management (BLM) by the December 30th following the filing of this waiver. The undersigned understand that if the assessment work obligation has not yet come due under 30 U.S.C. 28 (for those claims in their first assessment year only), 4.

a notice of intent to hold reciting this condition must be recorded by the December 30th following the filing of this waiver. The undersigned understand that mill and tunnel sites may also be listed on this waiver and be waived from payment of the maintenance fee, and that a notice of 5.

intent to hold for these sites is required to be filed with the BLM by the December 30th following the filing of this waiver. The undersigned understand and acknowledge that pursuant to 43 U.S.C. 1212 and 18 U.S.C. 1001, the filing or recording of a false, fictitious, or fraudulent 6

document with the BLM may result in a fine of up to \$250,000, a prison term not to exceed five years, or both. 7.

The mining claims, mill or tunnel sites for which this waiver from payment of the maintenance fees is requested are:

CLAIM OR SITE NAME	BLM RECORDATION SERIAL NUMBER
· Chippewa	353276(913)
2.5iouX	3532 75
3. BUCK	407667-
4. Butte	407668-
5. Choreokee	407669-
6. HOPI	407677 -
1. Navato	407678 1
Black Foot	407666-
9. Flour Gold #8	407676
10. DOC.	410305
The owner(s) (claimants) of the above mining claims and sites are:	Agen
100 Many Nord Hagan Larman Doris (Owner's Name-Please Print)	Hagah Colby (Oyner's Signature) PopA
310 Kruger Rd. KrugerVillev	(Oyner's Signature) $P.o.A$
	ity) (State) (Zip Code)
NOT LISTED AT AN DUNKED	

* Dopis Hagan Colle (Owner's Name - Please Print) P.O. Box 495 Winkel ran wner's Signature (Owner's Mailing Address) (City) State) (Zip Code)

(Owner's Name - Please Print)

(Owner's Signature)

	(Owner's Mailing Address)	ANOZIAA .XINJOHA	(State) (Zip Code)
	(Owner's Name - Please Print)	1 2018 VICE 29 5 2: 00	Ac 483 ENTERED SEP 1 3 2018 (Owner's signature)
	(Owner's Mailing Address)	BLM AZ STATE OFFICE	(State) (Zip Code)
(Continued on page 2)		LARMAN MARYN	- Justed as sole owner on all listed above, ps

(Owner's Name - Please Print)	(Owner's Signature)		
(Owner's Mailing Address)	(City)	(State)	(Zip Code)
(Owner's Name - Please Print)	(Own	er's Signature)	
(Owner's Mailing Address)	(City)	(State)	(Zip Code
(Owner's Name - Please Print)	(Own	er's Signature)	
(Owner's Mailing Address)	(City)	(State)	(Zip Code
(Owner's Name - Please Print)	(Own	er's Signature)	
(Owner's Mailing Address)	(City)	(State)	(Zip Code)

INSTRUCTIONS

- 1. This certification is made under the provisions of 43 U.S.C. § 1744 and 30 U.S.C. §28-28k and the regulations thereunder (43 CFR Part 3830).
- 2. The claimant(s) must fill in the dates in paragraph 1 for the beginning and ending of the assessment year for which this waiver is sought.
- 3. The claimant(s) must fill in the date in paragraph 2 for the beginning of the assessment year for which this waiver is sought.
- 4. All claim and site names and BLM serial numbers must be listed for the mining claims, mill sites, and tunnel sites for which the waiver is sought.
- 5. All owners of the mining claims, mill sites, and tunnel sites and their addresses must be given.
- 6. This waiver form must be signed by all the claimants or their designated agent, in original form. If an agent is designated, a notarized designation of agent, signed by all of the claimants with proper address given, must be submitted with this waiver.
- 7. This form must be filed no later than September 1st for the upcoming assessment year in the BLM State Office where the mining claims or sites are recorded, or the waiver cannot be granted by the BLM. (Example: To obtain a waiver for the assessment year 2012, which begins on September 1, 2011, you must qualify for and file for a waiver no later than September 1, 2011, in the proper BLM State Office.)
- 8. For all mining claims which require assessment work, you must record an affidavit of labor on or before the December 30th immediately following the filing of this waiver. For all other mining claims or sites waived, you must record a notice of intent to hold on or before the December 30th immediately following the filing of this waiver.
- 9. Mill and tunnel sites may also be listed on this waiver and be waived from payment of the maintenance fee. A notice of intent to hold for these sites is required to be filed by the December 30th following the filing of this waiver.

FOR OFFICIAL USE ONLY

(Continued on page 3)

(Form 3830-2, page 2)

Form 3830-2 January 2017)	DEP-MENT OF THE INTERIOR BUREAU OF LAND MANAGEMENT MAINTENANCE FEE WAIVER CERTIFICATION	HO305 HD7665 FORM APPROVED OMB NO. 1004-0114
	SEE INSTRUCTIONS ON PAGE 2	Expires: January 31, 2020 کرایک 305
T1. :		A

- 1. This small miner waiver is filed for the assessment year beginning on September 1, 2018 and ending on September 1, 2018
- The undersigned and all related parties owned ten or fewer mining claims, mill, or tunnel sites located and maintained on Federal lands in the United States of America on September 1, 2013
 The undersigned have performed the assessment work required by law for each mining claim.
- The undersigned have performed the assessment work required by law for each mining claim listed prior to filing this waiver and understand that by filing this form, the undersigned must file an affidavit of assessment work with the Bureau of Land Management (BLM) by the December 30th following the filing of this waiver.
 The undersigned understand that if the assessment work obligation has not yet on a more day 20 LL 20 Content of the assessment work obligation has not yet on a more day 20 LL 20 Content.
- The undersigned understand that if the assessment work obligation has not yet come due under 30 U.S.C. 28 (for those claims in their first assessment year only), a notice of intent to hold reciting this condition must be recorded by the December 30th following the filing of this waiver.
 The undersigned understand that mill and tunnel sites may also be listed on this waiver and be waived from payment of the maintenance fee, and that a notice of
- intent to hold for these sites is required to be filed with the BLM by the December 30th following the filing of this waiver. 6. The undersigned understand and acknowledge that pursuant to 43 U.S.C. 1212 and 18 U.S.C. 1001, the filing or recording of a false.
- 6. The undersigned understand and acknowledge that pursuant to 43 U.S.C. 1212 and 18 U.S.C. 1001, the filing or recording of a false, fictitious, or fraudulent document with the BLM may result in a fine of up to \$250,000, a prison term not to exceed five years, or both.
- 7. The mining claims, mill or tunnel sites for which this waiver from payment of the maintenance fees is requested are:

CLAIM OR SITE NAME	BLM B	RECORDATION SERIAL NUMBER
1. Finch#3	14	10307 (913)
2. Finch #4	4	10308
3. FINCH #5	41	7672
4. FINCH #6	41	17673
5. FINCH #7	4	10309
6. Finch # 8		10310
T. FINCH #9	4	07674
8. Javelina	4	10312
" Jack Rabbit	4	10311
10. Apache	4	07665
The owner(s) (claimants) of the above mining claims and sites are:		
Pamela F. Martinez	Hamela 7.	Martine
(Owner's Name - Please Print)		vner's Signature)
801 5. MANY	Tikson	AZ. 85710
(Owner's Mailing Address)	(City)	(State) (Zip Code)
		_
(Owner's Name - Please Print)	(Ov	vner's Signature)
(Owner's Mailing Address)	(City)	N (State) State
(Owner's Name - Please Print)	(Ow	(ner's Signature)
(Our or's Mailing Address)		P. 4
(Owner's Mailing Address)	(City)	(State) [T](Zip Code)
(Owner's Name - Please Print)	(Ow	ner's Signature)
	EBEN	
(Owner's Mailing Address)	(City)	(State) (Zip Code)
(Continued on page 2) SEP	1 9 2318	
DV. BO	y U	

	2.782
10	101

(Owner's Name - Please Print)	(Owner's Signature)			
(Owner's Mailing Address)	(City)	(State)	(Zip Code)	
(Owner's Name - Please Print)	(Owner's Signature)			
(Owner's Mailing Address)	(City)	(State)	(Zip Code)	
(Owner's Name - Please Print)	(Own	(Owner's Signature)		
(Owner's Mailing Address)	(City)	(State)	(Zip Code)	
(Owner's Name - Please Print)	(Owner's Signature)			
(Owner's Mailing Address)	(City)	(State)	(Zip Code	

18 U.S.C. 1001 and 43 U.S.C. 1212 make it a crime for any person knowingly and willfully to make to any department or agency of the United States any false, fictitious or fraudulent statements or representations as to any matter within its jurisdiction.

INSTRUCTIONS

- 1. This certification is made under the provisions of 43 U.S.C. § 1744 and 30 U.S.C. §28-28k and the regulations thereunder (43 CFR Part 3830).
- 2. The claimant(s) must fill in the dates in paragraph 1 for the beginning and ending of the assessment year for which this waiver is sought.
- 3. The claimant(s) must fill in the date in paragraph 2 for the beginning of the assessment year for which this waiver is sought.
- 4. All claim and site names and BLM serial numbers must be listed for the mining claims, mill sites, and tunnel sites for which the waiver is sought.
- 5. All owners of the mining claims, mill sites, and tunnel sites and their addresses must be given.
- 6. This waiver form must be signed by all the claimants or their designated agent, in original form. If an agent is designated, motarized designation of agent, signed by all of the claimants with proper address given, must be submitted with this waiver.
- 7. This form must be filed no later than September 1st for the upcoming assessment year in the BLM State Office where the mining etaims or sites are recorded, or the waiver cannot be granted by the BLM. (Example: To obtain a waiver for the assessment year 20 which egins on September 1, 2011, you must qualify for and file for a waiver no later than September 1, 2011, in the proper BLM State Office.)
- 8. For all mining claims which require assessment work, you must record an affidavit of labor on or before the December 30th immediately following the filing of this waiver. For all other mining claims or sites waived, you must record a notice of intent to hold on or before the December 30th immediately following the filing of this waiver.
- 9. Mill and tunnel sites may also be listed on this waiver and be waived from payment of the maintenance fee. A nonce of intent to hold for these sites is required to be filed by the December 30th following the filing of this waiver.

FOR OFFICIAL USE ONLY

Form 3830-2	JNITED STATES DEPARIMENT OF THE INTERIO		407665		
(January 2017)	BUREAU OF LAND MANAGEME MAINTENANCE FEE WAIVER CERTII	\sim	FORM APPROVED OMB NO. 1004-0114		
SEE INSTRUCTIONS ON PAGE 2		E 2	Expires: January 31, 2020 2010 305		
 The undersigned and a of America on Septem The undersigned have the undersigned must if The undersigned under a notice of intent to ho The undersigned under intent to hold for these The undersigned under document with the BL 	ter is filed for the assessment year beginning on Septement is filed for the assessment year beginning claims, ber 1, <u>2013</u> . performed the assessment work required by law for of file an affidavit of assessment work with the Bureau of rstand that if the assessment work obligation has not ald reciting this condition must be recorded by the Derestand that mill and tunnel sites may also be listed on a sites is required to be filed with the BLM by the Decorstand and acknowledge that pursuant to 43 U.S.C. 12 M may result in a fine of up to \$250,000, a prison ter all or tunnel sites for which this waiver from payment to the sites for which this waiver from payment the sites for which	mill, or tunnel sites located and mainta each mining claim listed prior to filing to of Land Management (BLM) by the De yet come due under 30 U.S.C. 28 (for t cember 30th following the filing of this this waiver and be waived from payme cember 30th following the filing or this 212 and 18 U.S.C. 1001, the filing or re m not to exceed five years, or both.	ained on Federal lands in the United States this waiver and understand that by filing this for coember 30th following the filing of this waiver. those claims in their first assessment year only), s waiver. ent of the maintenance fee, and that a notice of waiver. ecording of a false, fictitious, or fraudulent		
	CLAIM OR SITE NAME	DIM	DECODDATION CEDIAL NUMBER		
1. Finat	#3	BLM	RECORDATION SERIAL NUMBER		
2 Fin	H M		10307 (11)		
3. Finch	HT Y		10.308		
4. Finch	11 3		07672		
5. Einch	TH Q		07673		
TICA	IF 7	L	410309		
6. Finch	# 8		4/03/0		
T. FINCH	#9		407674		
8. Javei	ina	4	410312		
" Jack	Rabbit	4	410311		
10. APAC	O. Apache		4076105		
The owner(s) (claimants) of	of the above mining claims and sites are:				
Pame	la F. Martinez (Owner's Name - Please Print)	Jamela J	Owner's Signature)		
801 5.	MANN	Tikson	A7. 85710		
	(Owner's Mailing Address)	(City)	(State) (Zip Code)		
	Owner's Name - Please Print)		Owner's Signature)		
			Owner's Signature)		
	(Owner's Mailing Address)	(City)	(State) (Zh Code)		
			SFR		
			AR		
(Owner's Name - Please Print)	(C	Dwner's Signature)		
	(Owner's Mailing Address)	(City)	(State) [7](Zip Code)		
	Owner's Name - Please Print)		Owner's Signature)		
(
		Change Change Change Street			
	(Owner's Mailing Address)	(City)	(State) (Zip Code)		

		(Ourser's Signature)		
	(Owner's Name - Please Print)	(Owner's Signature)		
, 1	(Owner's Mailing Address)	(City)	(State)	(Zip Code)
	(Owner's Name - Please Print)	(Owner's Signature)		
	(Owner's Mailing Address)	(City)	(State)	(Zip Code)
	(Owner's Name - Please Print)	(Owner's Signature)		
	(Owner's Mailing Address)	(City)	(State)	(Zip Code)
	(Owner's Name - Please Print)	(Owner's Signature)		
	(Owner's Mailing Address)	(City)	(State)	(Zip Code)

18 U.S.C. 1001 and 43 U.S.C. 1212 make it a crime for any person knowingly and willfully to make to any department or agency of the United States any false, fictitious or fraudulent statements or representations as to any matter within its jurisdiction.

INSTRUCTIONS

- 1. This certification is made under the provisions of 43 U.S.C. § 1744 and 30 U.S.C. §28-28k and the regulations thereunder (43 CFR Part 3830).
- 2. The claimant(s) must fill in the dates in paragraph 1 for the beginning and ending of the assessment year for which this waiver is sought.
- 3. The claimant(s) must fill in the date in paragraph 2 for the beginning of the assessment year for which this waiver is sought.
- 4. All claim and site names and BLM serial numbers must be listed for the mining claims, mill sites, and tunnel sites for which the waiver is sought.
- 5. All owners of the mining claims, mill sites, and tunnel sites and their addresses must be given.
- 6. This waiver form must be signed by all the claimants or their designated agent, in original form. If an agent is designated, potarized designation of agent, signed by all of the claimants with proper address given, must be submitted with this waiver.
- 7. This form must be filed no later than September 1st for the upcoming assessment year in the BLM State Office where the mining claims or sites are recorded, or the waiver cannot be granted by the BLM. (Example: To obtain a waiver for the assessment year 20 which begins on September 1, 2011, you must qualify for and file for a waiver no later than September 1, 2011, in the proper BLM State Office.)
 8. For all mining claims which require assessment work, you must record an affidavit of labor on or before the December 30th immediately following the
- 8. For all mining claims which require assessment work, you must record an affidavit of labor on or before the December 30th immediately following the filing of this waiver. For all other mining claims or sites waived, you must record a notice of intent to hold on or before the December 30th immediately following the filing of this waiver.
- 9. Mill and tunnel sites may also be listed on this waiver and be waived from payment of the maintenance fee. A nonce of intent to held for these sites is required to be filed by the December 30th following the filing of this waiver.

FOR OFFICIAL USE ONLY

) () () () () () () () () () (
Form 3830-2 (January 2017)	VITED STATES DEPARTMENT OF THE INTERIOR BUREAU OF LAND MANAGEMENT MAINTENANCE FEE WAIVER CERTIFICATION	3 24	HOJGG5 FORMAPPROVED
		<u>D</u>	OMB NO. 1004-0114 Expires: January 31, 2020
	SEE INSTRUCTIONS ON PAGE 2	a PH	malize
 The undersigned an of America on Septers of America on Septers. The undersigned had the undersigned undersigned	aiver is filed for the assessment year beginning on September 1, d all related parties owned ten or twee prining claims, mill, or tunnel sember 1, 2017 we performed the assessment work required by law for each mining clais st file an affidavit of assessment work with the Bureau of Land Manage derstand that if the assessment work obligation has not yet come due ur hold reciting this condition must be recorded by the December 30th fol derstand that mill and tunnel sites may also be listed on this waiver and ese sites is required to be filed with the BLM by the December 30th foll derstand and acknowledge that pursuant to 43 U.S.C. 1212 and 18 U.S. BLM may result in a fine of up to \$250,000, a prison term not to exceed mill or tunnel sites for which this waiver from payment of the maintena	inter located and maintained im listed prior to filing this ment (BLM) by the Decem- inder 30 U.S.C. 28 (for those lowing the filing of this wai be waived from payment o owing the filing of this wai C. 1001, the filing or record five years, or both	I on Federal lands in the United States waiver and understand that by filing this for ber 30th following the filing of this waiver. claims in their first assessment year only), iver. of the maintenance fee, and that a notice of ver.
	CLAIM OR SITE NAME		CORDATION SERIAL NUMBER
1. ROSP		40	7/ 8/ (915)
2. PIVMO	with	4A	7/2 79
3. Plymou	4Th#2	UN	76 80 .
4. Plymou	1Th #3	UA	7681
5. Alymo	UTG 774	Un Un	7682
6. Plymo	4th #5	41	2683
7. Plymol	ITh #6	47	7684
8. plymou	1747	41	17685
9.1 FINC	-h	4	07671
10. FINC	h #2	4	10306
Donald 848 4	s) of the above mining claims and sites are: Holcomb (Owner's Name - Please Print) (Owner's Mailing Address) Jered Jated	in the second se	Ter's Signature) AZ SS21 (State) (Zip Code)
P13	(Owner's Name - Please Print)	(Own	er's Signature)
	(Owner's Mailing Address)	(City)	(State) (Zip Code)
	(Owner's Name - Please Print)	(Own	er's Signature)
	(Owner's Mailing Address)	(City)	(State) (Zip Code)
	AHOSIAA -XIN30H9	A 40-7 V	
	(Owner's Name - Please Prine S:1 C 67 901 1102	AC 483 & ENTEREDOS	
(Continued on page 2)	Owner's Mailing Address) OLEICE (Owner's Mailing Address)	(City)	(State) (Zip Code)

10

		-	
(Owner's Name - Please Print)	(Own	er's Signature)	
(Owner's Mailing Address)	(City)	(State)	(Zip Code)
(Owner's Name - Please Print)	(Own	er's Signature)	
(Owner's Mailing Address)	(City)	(State)	(Zip Code)
(Owner's Name - Please Print)	(Own	er's Signature)	
(Owner's Mailing Address)	(City)	(State)	(Zip Code)
(Owner's Name - Please Print)	(Own	er's Signature)	

18 U.S.C. 1001 and 43 U.S.C. 1212 make it a crime for any person knowingly and willfully to make to any department or agency of the United States any false, fictitious or fraudulent statements or representations as to any matter within its jurisdiction.

INSTRUCTIONS

- 1. This certification is made under the provisions of 43 U.S.C. § 1744 and 30 U.S.C. §28-28k and the regulations thereunder (43 CFR Part 3830).
- 2. The claimant(s) must fill in the dates in paragraph 1 for the beginning and ending of the assessment year for which this waiver is sought.

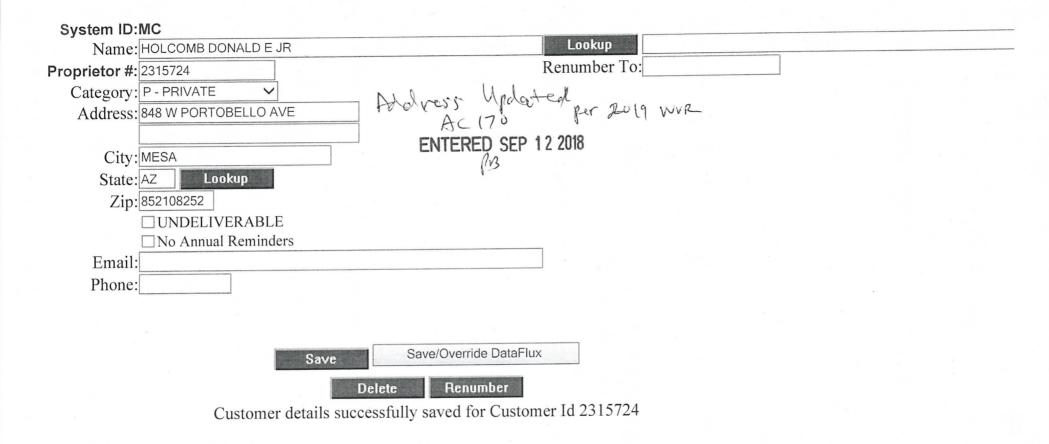
3. The claimant(s) must fill in the date in paragraph 2 for the beginning of the assessment year for which this waiver is sought.

- 4. All claim and site names and BLM serial numbers must be listed for the mining claims, mill sites, and tunnel sites for which the waiver is sought.
- 5. All owners of the mining claims, mill sites, and tunnel sites and their addresses must be given.
- 6. This waiver form must be signed by all the claimants or their designated agent, in original form. If an agent is designated, a notarized designation of agent, signed by all of the claimants with proper address given, must be submitted with this waiver.
- 7. This form must be filed no later than September 1st for the upcoming assessment year in the BLM State Office where the mining claims or sites are recorded, or the waiver cannot be granted by the BLM. (Example: To obtain a waiver for the assessment year 2012, which begins on September 1, 2011, you must qualify for and file for a waiver no later than September 1, 2011, in the proper BLM State Office.)
- 8. For all mining claims which require assessment work, you must record an affidavit of labor on or before the December 30th immediately following the filing of this waiver. For all other mining claims or sites waived, you must record a notice of intent to hold on or before the December 30th immediately following the filing of this waiver.
- 9. Mill and tunnel sites may also be listed on this waiver and be waived from payment of the maintenance fee. A notice of intent to hold for these sites is required to be filed by the December 30th following the filing of this waiver.

FOR OFFICIAL USE ONLY

(Continued on page 3)

Customer Name Update Screen



Customer Name Update Screen

System ID:MC	
Name: HOLCOMB DONALD E JR	Lookup
Proprietor #: 2315724	Renumber To:
Category: P - PRIVATE 🗸	
Address: PO BOX 495	Previous Address
	(B)
City: WINKELMAN	1
State: AZ Lookup	
Zip: 851920011	
UNDELIVERABLE	
No Annual Reminders	
Email:	
Phone:	
	Save/Override DataFlux
Save	
	Delete Renumber

When Recorded Return Dnent to:	410305
Co Doris Colby	407665
Check here is this is a change of address.	
AFFIDAVIT OF PERFORMANCE OF ANNUAL WORK	
1. State of Arizona, County of <u>Yavapai</u> ss: 2. I (Name) <u>Pamela F. Martinez</u> 3. Reside at (Address) <u>301 S. Mann Ave</u> City <u>UCSDN</u> <u>county Pima</u>	PHOENIX, ARIZONA
State A_{1} Zip 8570 being duly sworn, depose and say that I amegighteen years of age, and that all of the facts set forth in this affidavit, sub U.S.C. 1001 pertaining to the filing of false, fictitious, or fraudulent statements	pject to the provisions and penalties of 18

correct according to the best of my knowledge, information and belief. 4. Owner's name and address (If not shown in Items 1-3 above).

5. That I am personally acquainted with the mining claim(s). The work and improvements were made by and at the expense of the owner(s) of said claim(s). Said contiguous group of claims, listed on this document, are situated in the <u>CopperBasin</u> (optional) Mining District; <u>Yava Pai</u> County, Arizona.

-0	pper	-DRSIN	_ (optional) Mining District; _	rava pai	County	, Arizona.	
	Line No.	AMC NUMBER	CLAIM/SITE NAME	COUNTY RECORDER DATA (If available)	TWP	RNG	SEC
	1	410307	Finch #3		13 N	3W	8
	2	410308	Finch # 4		13N	3W	8
	3	407672	Finch #3		IBN	3W	8
	4	407673	Finch#6		13 N	3W	8
	5	410309	Finch#1		13N	3W	8
	6	410310	Finch#8		13N	3W	8

Revised July 2014 Page 1 of 2

Aw

Form: MCF108

AFFIDAVIT OF PERFORMA | E OF ANNUAL WORK - page 2


	BLM Date Stamp	2018 AUG 27 P PHOENIX. AR
7 407674 Finch #9		13 N 3 12 F8
3 410312 Javelina		13 N 310 18
9 410311 Jack Rabbit		13N 3W 18
10 407665 APache		13 N 3W 18

6. That between the dates starting at 12 o'clock noon on September 1, 20 _____and ending at 12 o'clock noon on September 1, 20 _____at least \$ _____do_____dollars worth of work and improvements were done and performed upon said claim(s) or upon one or more of a contiguous group of claims for the benefit of all, wholly or partly outside of a contiguous group of claims for the benefit of all, not including the location work.

7. That the following persons were employed to perform the work and improvements described herein:

MARTINEZ, PAMERA MARTINEZ, ANTON,	Y. NOAERI, EDWARD MARTINEZ, DORIS COLBY,				
8. That the work and improvements performed were:	DID ROAD WORK CONSISTING OF FILING				
IN CREVISE'S WITH ROCKS	AND DIRT, LOPPED & TOSSED BRANCHE				
9. Dated: 8-27- 1 Ssignature: Amela + Martinen					
	SUBSCRIBED AND SWORN TO before me, a Notary Public, this 21th day of August 20 18				
By: Panola F. Martinez Notary Public Dury Commission Expires 09/19/2021	ASHLEY JORDAN GRANDY Notary Public - State of Arizona YAVAPAI COUNTY My Commission Expires September 19, 2021				
Bureau of Land Management Arizona State Office www.blm.gov/az	No. of Claims: 10 x $\$10 = 100^{00}$ Check No.: Init. \overrightarrow{PER} Receipt No.: 4240333 For BLM Use Only				

Form: MCF108 Revised July 2014 Page 2 of 2



This form is available from the Arizona Geological Survey and may be reproduced.

Receipt

United States Department of the Interior Bureau of Land Management DIV OF LANDS, MINRLS & ENERGY ONE N CENTRAL AVE PHOENIX, AZ 85004 -4427

Phone: 602-417-9200

No:

4246333

Receipt

Transaction #: 4361797

Date of Transaction: 08/27/2018

CUSTOMER:

DORIS H COLBY PO BOX 495 WINKELMAN,AZ 85192-0011 US

LINE #	QTY	DESCRIPTION	REMARKS	UNIT PRICE	TOTAL
1	1.00	UNADJUD, ONE AUTH NO. ONLY / MINING CLAIM	2018 POL AND WAIVER/10	- n/a -	100.00
			TOTAL	:	\$100.00

PAYMENT INFORMATION				
1	AMOUNT:	100.00	POSTMARKED:	N/A
	TYPE:	CASH	RECEIVED:	08/27/2018
		COLBY, DORIS H PO BOX 495 WINKELMAN AZ 85192-0011 US		

REMARKS PAMELA F MARTINEZ

This receipt was generated by the automated BLM Collections and Billing System and is a paper representation of a portion of the official electronic record contained therein.

Form 3830-2 (October 2013)	DEPARTMENT OF THE INTERIOR BUREAU OF LAND MANAGEMENT MAINTENANCE FEE WAIVER CERTIFICATION	Ame 553275 353275 407665 407665 50RM APPROVED OMB NO. 1004-0114
	SEE INSTRUCTIONS ON PAGE 2	Expires: October 31, 2016 $\bigcirc \# \mathbb{C}$.
 This small miner v The undersigned a 	waiver is filed for the assessment year beginning on September 1 2012 and ending on Septem and all related parties owned ten or fewer mining claims, mill, or tunner sites located and maintair	nber I, Bo /J ned on Federal lands in the United States

of America on September 1. 2013_UHC The undersigned have performed the assessment work required by law for each mining claim listed prior to filing this waiver and understand that by filing this form, 3. the undersigned must file an affidavit of assessment work with the Bureau of Land Management (BLM) by the December 30th following the filing of this waiver. 4

The undersigned understand that if the assessment work obligation has not yet come due under 30 U.S.C. 28 (for those claims in their first assessment year only), a notice of intent to hold reciting this condition must be recorded by the December 30th following the filing of this waiver. 5.

The undersigned understand that mill and tunnel sites may also be listed on this waiver and be waived from payment of the maintenance fee, and that a notice of intent to hold for these sites is required to be filed with the BLM by the December 30th following the filing of this waiver.

The undersigned understand and acknowledge that pursuant to 43 U.S.C. 1212 and 18 U.S.C. 1001, the filing or recording of a false, fictitious, or fraudulent 6. document with the BLM may result in a fine of up to \$250,000, a prison term not to exceed five years, or both,

7. The mining claims, mill or tunnel sites for which this waiver from payment of the maintenance fees is requested are:

CLAIM OR SITE NAME	BLM RECORDATION SERIAL NUMBER
· Chippewa	353276
2. Sioux	35 32 75
BUCK	407667
4. BUTTE	407/068
5. Chareokee	407669
5. Hopi	407677
NaVaJo	407678
BIACKFOOT	407666
Flour Gold #8	407676
10. DOC	410 305

The owner(s) (claimants) of the above mining claims and sites are:

Agent Mary Nord Hagan harman (Owner's Name - Please Print) Oris s Signature) 310 Kruger Rd. KrugerVille TX: 76 2 Mailing Address) (City) (State) (Zip Code) (Owner's Name - Please Print) (Owner's Signature 495 WiN (Owner's Mailing Address) (State) (Zip Code (Owner's Name - Please Print) (Owner's Signature) (Owner's Mailing Address) ANOZIAA, ARIZONA (State) (Zip Code) 18 PS : II A 85 3UA FIDS (Owner's Name - Please Print) (Owner's Signature) CO <u>S STATE OFFICE</u> RECEIVED (Owner's Mailing Address) (Čity) (Zip Code) (State) in (Continued on page 2) BY

ALL CLAINS IN MARYLARMANDS NAME. DORES COLBY EPOA-AGENT This document was prepared by: Mary Larman 310 Kruger Road Krugerville, Texas 76227

Return To: Mary Larman 310 Kruger Road Krugerville, Texas 76227

POWER OF ATTORNEY

OF

PHOENIX, ARIZONA

2011 AUG

28

 \triangleright

Щ. 5

0

CE

Mary Larman

NOTICE: THE POWERS GRANTED BY THIS DOCUMENT ARE BROAD AND SWEEPING. THEY ARE EXPLAINED IN THE POWER OF ATTORNEY ACT, CHAPTER XII, TEXAS PROBATE CODE. IF YOU HAVE ANY QUESTIONS ABOUT THESE POWERS, OBTAIN COMPETENT LEGAL ADVICE. THIS DOCUMENT DOES NOT AUTHORIZE ANYONE TO MAKE MEDICAL AND OTHER HEALTH-CARE DECISIONS FOR YOU. YOU MAY REVOKE THIS POWER OF ATTORNEY IF YOU LATER WISH TO DO SO.

DOC#514273021

I. PRINCIPAL AND ATTORNEY-IN-FACT

I, Mary Larman, who reside at 310 Kruger Road, Krugerville, Texas 76227, appoint the following person to serve as my attorney-in-fact, to act for me in any lawful way with respect to the subjects indicated below:

AUG

8

3

Doris Colby Dudleyville, Arizona

II. **EFFECTIVE TIME**

HOENIX, ARIZONA This power of attorney is effective immediately and will continue to De effective until my death or until I become disabled or incapacitated. My disability or incapacity will be determined by my physician (or a physician chosen by my attorney-in-fact if I do not have a physician or if my physician is unavailable) and set forth in a written certification.

Pursuant to the Health Insurance Portability and Accountability Act of 1996 ("HIPAA") and all other applicable state and federal laws, and exclusively for the purpose of making a determination of my incapacitation or incapability of managing my financial affairs and obtaining an affidavit of such incapacitation by a physician, I authorize any health care provider to disclose to the person named herein as my "attorney-in-fact" any pertinent individually identifiable health information sufficient to determine whether I am mentally or physically capable of managing my financial affairs. In exercising such authority, my attorney-in-fact constitutes my "personal representative" as defined by HIPAA.

III. **POWERS OF ATTORNEY-IN-FACT**

To the extent permitted by law, my attorney-in-fact may act in my name, place, and stead in any way that I myself could with respect to the following matters:

YOUR ATTORNEY-IN-FACT SHALL BE AUTHORIZED TO ENGAGE ONLY IN THOSE ACTIVITIES THAT ARE INITIALED.



BUSINESS OPERATION TRANSACTIONS:

• Buy, sell, expand, reduce, or terminate a business interest, including but not limited to shares in a corporation, membership interests in a limited liability company, and partnership interests in a general, limited, or limited liability partnership.

 Manage and operate any business or business interest that I now have or later acquire, including but not limited to the authority to:

- Enter into, amend, enforce, and terminate any business contract.
- Disburse, receive, and demand money in the operation of the business.
- Merge, reorganize, or sell a business or part of a business.
- Determine the location, nature, and method of operating the business.
- Hire and discharge employees and agents.
- If an agent is permitted by law to act for a principal, and subject to the terms of any partnership or operating agreement, perform any duty and exercise any right, power, or privilege that I have under a partnership or operating agreement, to enforce the terms of a partnership or operating agreement, and to defend, arbitrate, and settle any legal proceeding to which I am a party because of membership in a partnership or limited liability company.
- Exercise a right, power, or privilege that I have as the holder of a bond, share, or instrument of similar character and to defend, arbitrate, and settle any legal proceeding to which I am a party because of any bond, share, or similar instrument.
- Exercise all powers with respect to business operation transactions that I could if present and under no disability.

My attorney-in-fact is empowered to take all further action, including the payment of expenditures and the preparation and execution of all documents, as my attorney-in-fact deems necessary or appropriate to fully effectuate the purposes of the foregoing matters. $\forall NOZI \& \forall `XINBOHd$

2011 VNC 28 6 IS: 00

STALE OFFICE RECEIVED

IV. GENERAL PROVISIONS

- <u>Reliance By Third Parties.</u> I hereby agree that any third party receiving a duly executed copy of this document may rely on and act under it. Revocation or termination of this power of attorney will be ineffective as to a third party unless and until that third party receives actual notice or knowledge of the revocation or termination. For myself and for my heirs, executors, legal representatives, devisees, and assigns, I hereby agree to indemnify and hold harmless any third party from any and all claims because of good faith reliance on this instrument.
- Severability. If any provision in this power of attorney is found to be invalid or unenforceable, this invalidity or unenforceability will not affect the other provisions of this document, and the other provisions will be given effect without the invalid or unenforceable provision.
- <u>Revocation of Prior Powers of Attorney.</u> I revoke all durable powers of attorney naming me as principal executed prior to this document, specifically excluding any health care powers of attorney and advance health care directives.
- 4) <u>Revocation.</u> I may revoke this power of attorney at any time.
- 5) <u>Duty to Inform and Account.</u> My attorney-in-fact shall timely inform me of any actions taken pursuant to this power of attorney. Failure of my attorney-in-fact to inform timely, as to third parties, shall not invalidate any action of the attorney-in-fact. My attorney-in-fact shall provide an accounting for all funds handled and all acts performed as my attorney-in-fact, but only upon my request or the request of a personal representative or a fiduciary acting on my behalf. Any requirement of my attorney-in-fact to file inventories and accounts with the county clerk or with the court is specifically waived.
- 6) <u>Compensation and Reimbursement.</u> My attorney-in-fact is entitled to reasonable compensation for services provided on my behalf pursuant to this power of attorney. My attorney-in-fact will be reimbursed for all reasonable expenses incurred relating to his or her responsibilities under this power of attorney.

SOLJ ANC 28 D IS: 00

- 7) <u>No Personal Benefit</u>. Except as specifically provided in this document, my attorney-in-fact may not personally benefit from any transaction engaged in or on my behalf, or use my assets to discharge any of his or her own legal obligations, excluding me and those I am legally obligated to support.
- 8) <u>Liability of Attorney-in-Fact.</u> All persons or entities that in good faith endeavor to carry out the provisions of this power of attorney will not be liable to me, my estate, or my heirs for any damages or claims arising because of their actions or inactions based on this power of attorney. My estate will indemnify and hold them harmless. A successor attorney-in-fact will not be liable for the acts of a prior attorney-in-fact.
- 9) <u>Copies.</u> A copy of this power of attorney shall be effective as an original for all purposes.

IN WITNESS WHEREOF, the undersigned has executed this power of attorney on the date set forth below.

Date: 7 Aug 2015 Mary Larman Signature of Mary Larman

PHO	2017	
ENIX, A	AUG 28	NZ STAT
RIZONA	P 12: 00	VED VED

THE ATTORNEY-IN-FACT OR AGENT, BY ACCEPTING OR ACTING UNDER THE APPOINTMENT, ASSUMES THE FIDUCIARY AND OTHER LEGAL RESPONSIBILITIES OF AN AGENT.

ACKNOWLEDGMENT OF NOTARY PUBLIC

State of Texas lenton County of _

On this <u>77</u>^h day of <u>HUJUS</u>, 20<u>15</u>, before me, the undersigned Notary Public, personally appeared Mary Larman, personally known to me (or proved to me on the basis of satisfactory evidence) to be the individual who signed the foregoing power of attorney and acknowledged to me that he or she executed the same in his or her authorized capacity, and that by such signature, the person executed the instrument.

Witness my hand and seal.

Signature of Notary Public:



2011 AUG 28 P 12: 00 PHOENIX, ARIZONA Form 3830-2 (October 2013)

UNITED STATES	/
DEPARTMENT OF THE INTERIOR	4
BUREAU OF LAND MANAGEMEN	K.

MAINTENANCE FEE WAIVER CERTIFICATION

Amc 407665 4103

FORM APPROVED OMB NO. 1004-0114 Expires: October 31, 2016

SEE INSTRUCTIONS ON PAGE 2

- 1. This small miner waiver is filed for the assessment year beginning on September 1, 2017 and ending on September 1, 2017
- 2. The undersigned and all related parties owned ten or fewer mining claims, mill, or tunnel sites located and maintained on Federal lands in the United States of America on September 1, 2017.
- 3. The undersigned have performed the assessment work required by law for each mining claim listed prior to filing this waiver and understand that by filing this form, the undersigned must file an affidavit of assessment work with the Bureau of Land Management (BLM) by the December 30th following the filing of this waiver.
- 4. The undersigned understand that if the assessment work obligation has not yet come due under 30 U.S.C.'28 (for those claims in their first assessment year only), a notice of intent to hold reciting this condition must be recorded by the December 30th following the filing of this waiver.
- 5. The undersigned understand that mill and tunnel sites may also be listed on this waiver and be waived from payment of the maintenance fee, and that a notice of intent to hold for these sites is required to be filed with the BLM by the December 30th following the filing of this waiver.
- 6. The undersigned understand and acknowledge that pursuant to 43 U.S.C. 1212 and 18 U.S.C. 1001, the filing or recording of a false, fictitious, or fraudulent document with the BLM may result in a fine of up to \$250,000, a prison term not to exceed five years, or both.

7. The mining claims, mill or tunnel sites for which this waiver from payment of the maintenance fees is requested are:

CLAIM OR SITE NAME	BLM REC	ORDATION SERIAL NUMBER
1. Pose	1407	686
2. Plymouth	407	679
3. Ply mouth #2	407,	680
4. PHY MOUTH #3	407	681
5. PIX MOUTH #4	407	682
6. PIY MOUTH #5	407	1683
7. Plymouth #6	407	684
8. PIX mouth #7	40-	7685
9. FINCH	40	2671
10. FiNCh#2	4/0	306
The owner(s) (claimants) of the above mining claims and sites are:		\sim
	$(\square) $	2.)
Donald & Holcomb JR	XXX	A/
(Owner's Name - Please Print)	(Ovvriet	seignature)
P.O. BOX 495 2	Winkelman	- AZ 85/92
(Owner's Mailing Address)	(City)	(State) (Zip Code)
(Owner's Name - Please Print)	- (Owner	r's Signature)
(Owner's Mailing Address)	(City)	(State) (Zip Code)
(Owner's Name - Please Print)	(Owner	's Signature)
(other strand ridds rink)	(Owner	s signature)
(Owner's Mailing Address)	OZIAA ,XINJOH9Cità)	(State) (Zip Code)
VN		
	11 V 87 907 LIDZ	
1/13		's Signature)
	LICITY AZ STATE OFT (Cità) RECEIVED	
(Owner's Mailing Address) (Continued on page 2)	(City)	(State) (Zip Code)

2.	When Recorded Return Document U. Pannela E. Vartinez C.6 Doris Polby P.D. Box 495 Winkelman, Az. 85192	2017-0042599 08/21/2017 01:02:33 ADL Leslie M. Hoffman OFFICIAL RECORDS OF YAVAPAI COUNTY \$15.00 407665 PAMELA MARTINEZ
	Check here is this is a change of address.	
	Telephone:	
	E-mail address:	

	AFFIDAVIT OF PERFORMANCE OF ANNUAL WORK				
À	1. State of Arizona, County of <u>Java Pai</u> ss: 2. I (Name) <u>Pamela E. Mactinez</u> 3. Reside at (Address) <u>1718 S. Magnalia</u>	BLM Date Stamp	PHOENIX, ARIZO	2011 AUG 21 P 3:	RECEIVED M AZ STATE OFF
	City TUCSON County Pima		AND	: 42	FICE
	State AZ Zip 85711 being duly sworn, denose and say that I am	a oitizan of the LL			

5. That I am personally acquainted with the mining claim(s). The work and improvements were made by and at the expense of the owner(s) of said claim(s). Said contiguous group of claims, listed on this document, are situated in the

1	r	<u>)</u> (optional) Mining District;		, Arizona.		
Line No.	AMC NUMBER	CLAIM/SITE NAME	COUNTY RECORDER DATA (If available)	TWP	RNG	SEC
1	410307	Finch#3		13×	3W	8
2	410308	Finch #4		13N	31	5
3	45767z	Finch #5		13N	3W	8
4	407673	Finch#6		13N	3W	8
5	413309	Finch#7		13.V	3W	8
6	410310	Finch 8		13N	3W	8

& Pamela F. Martinez

Form: MCF108 **Revised July 2014** Page 1 of 2

	BLM Date Stamp		DENIX, ARIZI	MIT AIG 21 D 2 1/0	5. 1			
7 407674 Finch # 9		13N	3W	8				
8 410312 Lavelina	<u> </u>	13N	3W	18				
9 410311 Jack Rabbit	۰ ۲ ۳/744 - ۲۰۰۰ - ۲۰۰۰ - ۲۰۰۰ - ۲۰۰۰ - ۲۰ ۰۰ - ۲۰۰۰ - ۲۰۰۰	13N	3W	18				
10 407665 A pache		13N	3W	18				
6. That between the dates starting at 12 o'clock noon on September 1, 20 <u>16</u> and ending at 12 o'clock noon on September 1, 20 <u>17</u> at least \$ <u>1,000</u> dollars worth of work and improvements were done and performed upon said claim(s) or upon one or more of a contiguous group of claims for the benefit of all, wholly or partly outside of a contiguous group of claims for the benefit of all, not including the location work. 7. That the following persons were employed to perform the work and improvements described herein: <u>Pame la Martinez</u> Edward Martinez, Dominik Martinez, Richard Martinez Jerry mecous n <u>Locraine Shawl</u> Mason Shaw, Doris Calby, EdwinColby, Donald HirembJR. 8. That the work and improvements performed were: <u>Did road work consisting of filling in Creviss</u> with rack and dirt. Lopped and tossed branches of over grown <u>brush</u> . <u>Collected samp les for Chemistry</u> 9. Dated: <u>8-21-17</u> Signature: <u>Marda Martinez</u> Martinez								
SUBSCRIBED AND SWORN TO before me, a Notary I By: <u>Pamela</u> Martinez	Public, this $\underline{\ \ \ }$	day of	the gust 2	20 <u>17</u>	_ `			
By: <u>AlySSA DROUILLARD</u> Notary Public <u>AlySSA DROUILLARD</u> Notary Public <u>State of Arizona</u> YAVAPA COUNTY My Commission Expires								
My Commission Expires 1.28.2020 November 28, 2020								
Bureau of Land Management Arizona State Office www.bim.gov/az	No. of Claims: Check No.: <u>CAS</u> Receipt No.: <u>394</u> For BLM Use Only		10 = <u>/(</u> EX,	<u>., 00</u>				
				MOR	100			

Form: MCF108 Revised July 2014 Page 2 of 2

This form is available from the Arizona Geological Survey and may be reproduced.

United States Department of the Interior Bureau of Land Management DIV OF LANDS, MINRLS & ENERGY ONE N CENTRAL AVE PHOENIX, AZ 85004 -4427

Transaction #: 4057528 Date of Transaction: 08/21/2017

PAMELA MARTINEZ 1718 S MAGNOLIA AVE TUCSON,AZ 85711-5844 US

LINE #	QTY	DESCRIPTION	REMARKS	UNIT PRICE	TOTAL			
1	1.00	LOCATABLE MINERALS / MINING CLAIMS- NOT NEW-UNADJUD,ONE AUTH NO. ONLY / MINING CLAIM MONEY RECEIVED CASES: AMC410307/\$100.00	2017 POL & 2018 WAIV (10)	- n/a -	100.00			
	TOTAL: \$100.00							

	PAYMENT INFORMATION								
1	AMOUNT:	100.00	POSTMARKED:	N/A					
	TYPE:	CASH	RECEIVED:	08/21/2017					
	NAME:	MARTINEZ, PAMELA 1718 S MAGNOLIA AVE TUCSON AZ 85711-5844 US							

REMARKS

This receipt was generated by the automated BLM Collections and Billing System and is a paper representation of a portion of the official electronic record contained therein.

Phone: 602-417-9200

CUSTOMER:

No:

Receipt

3947811

Form 3830-2	TED STATES DEPARTMENT OF THE INTERIOR	(229)	Anc Am	-40761 c 41031	05
(October 2013)	BUREAU OF LAND MANAGEMEN		thy	FORM APPR	OVED
	MAINTENANCE FEE WAIVER CERTIFIC	CATION		OMB NO. 100 xpires: Octobe	
	SEE INSTRUCTIONS ON PAGE	2		xpires: Octobe	
2. The undersigned and al of America on Septemb	r is filed for the assessment year beginning on Septeml I related parties owned ten or fewer mining claims, mi er 1, 2016	II, or tunnel sites locate	ed and maintained on Fec	leral lands in the	
the undersigned must fi4. The undersigned under a notice of intent to hol5. The undersigned under	te an affidavit of assessment work with the Bureau of I stand that if the assessment work obligation has not yet d reciting this condition must be recorded by the Decer stand that mill and tunnel sites may also be listed on th	Land Management (BL come due under 30 U mber 30th following th is waiver and be waive	M) by the December 30tl S.C. 28 (for those claims e filing of this waiver. d from payment of the m	n following the fi in their first asse	ling of this waiv essment year onl
6. The undersigned under document with the BLM	sites is required to be filed with the BLM by the Decenstand and acknowledge that pursuant to 43 U.S.C. 1212 A may result in a fine of up to \$250,000, a prison term for tunnel sites for which this waiver from payment of	2 and 18 U.S.C. 1001, 1 not to exceed five year	the filing or recording of s, or both.	a false, fictitious,	or fraudulent
	CLAIM OR SITE NAME		BLM RECORD	DATION SERIA	AL NUMBER
1. Finch.	# 2		41031-	1	7.75
2. Finch =	H 4		412308		,
3. Finch =	± 5		407677	7	
4. Finch #	± b		40767=	3	
5. Ench =	17		41030	9	
6. Finch #	5		410310	1	
7. Finch #	- 9		407674	/	
8. Javelin			410312		
9. Jack R.	abbit		410311		
10. Apacho	۵	N	407665	-	•
The owner(s) (claimants)	f the above mining claims and sites are:		RI	1 _/	
Pame la	Martinez 1	fam		larte	we
1951.1.	(Owner's Name - Please Print)	TUCSON	(Owner's Si	gnature)	8571
1 - Wir	(Owner's Mailing Address)		City)	(State)	$\frac{0}{(\text{Zip Code})}$
	(Owner's Name - Please Print)	2017	(Owner's S	gnature)	
	(Owner's Mailing Address)	(City)	(State)	(Zip Code)
	(Owner's Name - Please Print)	*	(Owner's S	gnature)	
	(Owner's Mailing Addres NOZIYY 'XIN∃O	На	City)	(State)	(Zip Code)
	マロン Chi S and J Z J V I Conner's Name - Please Print)		(Owner's Si	gnature)	
	A AZ STATE DFFICE	4 1			
	(Owner's Mailing Address)	v 1 (₆)	City)	(State)	(Zip Code)

TED STATES DEPARTMENT OF THE IN RIOR BUREAU OF LAND MANAGEMENT

MC NATIONWIDE CLAIMANT LISTING September 25, 2017

	AZ	National
Cust	CLAIMAN	Total
MARTINEZ PAMELA H		
PO BOX 495		
WINKELMAN, AZ 85192-0011	10	10

DEPARTMENT OF THE INTER BUREAU OF LAND MANAGEM

MINING CLAIMS

MC Customer Information - With Serial No. and Claim Name

ACTIVE CLAIMS

Admin State: \mathbf{AZ} Geo State: \mathbf{AZ}

MARTINEZ PAMELA H PO BOX 495

WINKELMAN, AZ 85192-0011

Serial No. Claim Name/Number AMC407665 APACHE AMC407672 ---- FINCH #5 AMC407673 FINCH #6 AMC407674 -----FINCH #9 AMC410307 ----- FINCH #3 AMC410308 FINCH #4 AMC410309 ----- FINCH #7 AMC410310 FINCH #8 AMC410311 JACK RABBIT AMC410312 JAVELINA Number of ACTIVE cases: 10

AMC407665 -AMC407665 AMC407665 AMC407665 AMC410305 AMC410305 AMC410305 AMC410305 AMC410305 AMC410305

۴

Lead Serial No.

Disposition

ACTIVE ACTIVE ACTIVE ACTIVE ACTIVE ACTIVE ACTIVE ACTIVE ACTIVE ACTIVE

NO WARRANTY IS MADE BY BLM FOR USE OF THE DATA FOR PURPOSES NOT INTENDED BY BLM.

Page 1 of 1

CUSTOMER ID: 2336391

2017-0043544 ADL 08/25/2017 01: 3 PM Page: 1 of : Leslie M. Hoffman OFFICIAL RECORDS OF YAVAPAI COUNTY \$15.00 Page: 1 of 2 DORIS COLBY Iman AZ. 851 劉田 월년고 전문에 위한 나라는 날아는 한국을 받아요. 한국을 받아요. 한국을 받아요. 한국을 받아요. 한국을 받아요. [11] Check here is this is a change of address. 353275 Telephone: E-mail address: AFFIDAVIT OF PERFORMANCE OF ANNUAL WORK HOENIX, ARIZ 1. State of Arizona, County of SS: BLM AUG Date Larman 2. 1 (Name) Marv Nora Stamp 3. Reside at (Address) <u>3</u>1/ Kruc Pr 00 City KrugerVille __ County_PENTON T

3

State <u>7</u> Zip <u>76227</u> being duly sworn, depose and say that I am a citizen of the United States, more than eighteen years of age, and that all of the facts set forth in this affidavit, subject to the provisions and penalties of 18 U.S.C. 1001 pertaining to the filling of false, fictitious, or fraudulent statements with the United States, are true and correct according to the best of my knowledge, information and belief. 4. Owner's name and address (If not shown in Items 1-3 above).

5. That I am personally acquainted with the mining claim(s). The work and improvements were made by and at the expense of the owner(s) of said claim(s). Said contiguous group of claims, listed on this document, are situated in the

Line No.	AMC NUMBER	CLAIM/SITE NAME	COUNTY RECORDER DATA (If available)	TWP	RNG	SEC
1	353276	Chippewa	372 4147	13 N	3W	17-18
2	353275	SIOUX	372 4148	13N	3W	17-1
3	407667	BUCK		13N	3W	17
4	407668	BUTTE		13N	3W	17
5	407669	Chareokee)	13 N	3N	18
6	407677	Hopi		13N	3W	17

Form: MCF108 Revised July 2014 Page 1 of 2

Rom

	BLM Date Stamp	PHOENIX, ARIZONA	DLM AZ STATE OFFICE
7 407678 Navajo		13.N 3	3W 18
8 407660 BIACK FOOT		13N .3	W 18
9 407676 FLOUR GOLD		13N 3	W 18
10 4/0305 Dre		13N 3	W 17-18
6. That between the dates starting at 12 o'clock noon September 1, 20 <u>17</u> at least \$ <u>1,000.00</u> doll upon said claim(s) or upon one or more of a contiguou a contiguous group of claims for the benefit of all, not 7. That the following persons were employed to perfor pominik Marting X, ED Word Martine X, M Mason Shaw, Mobert J. Montine X, HIBENT 4 Bennice Heck, Robert 8. That the work and improvements performed were:	lars worth of work and impr us group of claims for the b including the location work in the work and improvement ichard Martinez, Ju ichard Martinez, Ju Edwin & Donis C Hen Adn dez & Nich Dud Road Work c	rovements were enefit of all, who ents described h crry Mc Colo clby Don	done and performed olly or partly outside of merein: <u>fan MarTi</u> nez W. Laraine shaw <u>sid Holcomb</u> tr,
Collected Samples for	ossed branch	es over	grownbrush.
9. Dated: <u>2-25-17</u> Signature: <u>P. D. A.</u>	arie Haga	n Co	The
SUBSCRIBED AND SWORN TO before me, a Notary By: Davis Holcomb Colby Notary Public	Public, this 25th	Notary Pr	CARLSON ublic – Arizona pai County
My Commission Expires		My Comm. E	xpires Apr 19, 2021
Bureau of Land Management Arizona State Office www.blm.gov/az	No. of Claims: <u>20</u> Check No.: <u>040</u> Receipt No.: <u>3900</u> For BLM Use Only	<u>Init.</u> 8974	290 <u>1</u> 110
			Form: MCF108

,1

13

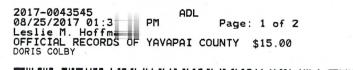
Revised July 2014 Page 2 of 2

This form is available from the Arizona Geological Survey and may be reproduced.

elman

3

Check here is this is a change of address. Telephone: E-mail address:



መጠ የሥር-ምርመርስታው, በማንደርቃትና የሰላቂ የአደር የተለግሪ የእንቶ አምርት የርሐ ነዚላል.

AFFIDAVIT OF PERFORMANCE OF ANNUAL WORK)	_
1. State of Arizona, County of <u>Javapai</u> ss: 2. I (Name) <u>Dohis Hagan Calby</u> 3. Reside at (Address) <u>4244 Nopal</u> City <u>Winkelman</u> County <u>final</u>	BLM Date Stamp	PHOENIX, ARIZONA	1011 AUG 28 P 12: 00	RECEIVED MAT STATE OFFICE	

State <u>47.</u> Zip <u>85192</u> being duly sworn, depose and say that I am a citizen of the United States, more than eighteen years of age, and that all of the facts set forth in this affidavit, subject to the provisions and penalties of 18 U.S.C. 1001 pertaining to the filing of false, fictitious, or fraudulent statements with the United States, are true and correct according to the best of my knowledge, information and bellef.

4. Owner's name and address (if not shown in items 1-3 above).

5. That I am personally acquainted with the mining claim(s). The work and improvements were made by and at the expense of the owner(s) of said claim(s). Said contiguous group of claims, listed on this document, are situated in the

Line No.	AMC NUMBER	CLAIM/SITE NAME	COUNTY RECORDER DATA (If available)	TWP	RNG	SEC
1	43919	OWI	152151	13 N	3W	18-19
2	43980	Commissary	1401581	1.3 N	3W	18-1
3	43981	Commissaryt	2 146 1477	13 N	3W	18
4	43982	Flour Gold	1431173	13N	3W	18
5	43983	Flour Gold#2	1431349	13 N	3W	18
6	43984	Flour Gold #3	1431359	13 N	3W	18

Form: MCF108 Revised July 2014 Page 1 of 2

			BLM Date Stam	E AU	TH AZ STATE OFFICE
7	43985	FLOUR Gold #4	43985	- 13N 3W	18
8	43986	FIDUR Cold #5	43986	13N 3W	18
9	43981	Flour Gold #6	4398	7 13N 3W	18
10					

6. That between the dates starting at 12 o'clock noon on September 1, 20 $\underline{//_{e}}$ and ending at 12 o'clock noon on September 1, 20 $\underline{//_{e}}$ at least \$ $\underline{2500.00}$ dollars worth of work and improvements were done and performed upon said claim(s) or upon one or more of a contiguous group of claims for the benefit of all, wholly or partly outside of a contiguous group of claims for the benefit of all, not including the location work.

7. That the following persons were employed to perform Fduin + PCIIS COIDX; Parm + Edward Mo BICHADD Man Tiger Tennol with court	m the work and impr	ovements described herein: Don ald E. Helco
	N. LANN:NP	Thall Macan Charles
ROBENTJ, ManTinez, Robent H. 8. That the work and improvements performed were:	ermanez, + Appaires	NICK Pomingas.
Vandalism, Replaced ro	of on s	
Cleaned up mess from	roof. Col	lected samples for
	Hagan	Colley Chemistry.
SUBSCRIBED AND SWORN TO before me, a Notary	Public, this5	th day of August 20_17_
By: Doris Holcomb Colby		
Notary Public John John		JAKE CARLSON Notary Public – Arizona
My Commission Expires 04-19-21		Yavapai County My Comm. Expires Apr 19, 2021
	No. of Claims:	x \$10 =
Bureau of Land Management		
Arizona State Office	Check No.:	Init
www.blm.gov/az	Receipt No.:	
	For BLM Use Only	

Form: MCF108 Revised July 2014 Page 2 of 2

. .

This form is available from the Arizona Geological Survey and may be reproduced.

OLCOMB Jr. 2017-0043543 ADL Page: 1 of 2 カマ 臺田 制造 建筑制造器 网络门台的复数形式 医正常管肠外炎 法除行 网络 Check here is this is a change of address. Telephone: E-mail address:

AFFIDAVIT OF PERFORMANCE OF ANNUAL WORK				
1. State of Arizona, County of <u>Varapai</u> ss: 2. I (Name) <u>Donald E. Holcomb</u> Jin 3. Reside at (Address) <u>Hold 44 Nopal</u> <u>Duddley Ville, AZ.</u> <u>Ro, Box 495</u> City <u>Winkelman</u> County <u>PiNal</u>	BLM Date Stamp	PHOENIX, ARIZONA	2011 AUG 28 P 12: 00	RECEIVED

State $\frac{1}{7}$, Zip $\frac{5192}{2}$ being duly sworn, depose and say that I am a citizen of the United States, more than eighteen years of age, and that all of the facts set forth in this affidavit, subject to the provisions and penalties of 18 U.S.C. 1001 pertaining to the filing of false, fictitious, or fraudulent statements with the United States, are true and correct according to the best of my knowledge, information and belief. 4. Owner's name and address (if not shown in Items 1-3 above).

13

5. That I am personally acquainted with the mining claim(s). The work and improvements were made by and at the expense of the owner(s) of said claim(s). Said contiguous group of claims, listed on this document, are situated in the

Line No.	AMC NUMBER	CLAIM/SITE NAME	COUNTY RECORDER DATA (If available)	TWP	RNG	SEC
1	407686	Rose		13 N	3W	17
2 .	407679	Plymonth		13 N	3W	8
3	407680	PIY mouth #2	-	13 N	3W	8
4	407681	Plymouth #3		13 N	311	8
5	407682	Plymouth#4		13 N	3 W	8
6	407683	PIX mouth #5		13 N	3 W	8

Form: MCF108 Revised July 2014 Page 1 of 2

		BLM Date Stamp	NUM AZ STATE OFFICE 2011 AUG 28 P 12: 00 PHOENIX, ARIZONA
7	407684 PIV MOUTH #6		13N 3W 8
8	407685 PIX mouthty	1.0.0.0.0.0.0.0.0.0.0.0.0.0.0.0.0.0.0.0	13 N 3W 8
9	407671 FINCH	and a static terms of a constant of a	13N 3W 8
10	410306 Finch#2		13 N 3W 8

6. That between the dates starting at 12 o'clock noon on September 1, 20 $\underline{//2}$ and ending at 12 o'clock noon on September 1, 20 $\underline{12}$ at least $\underline{1200.00}$ dollars worth of work and improvements were done and performed upon said claim(s) or upon one or more of a contiguous group of claims for the benefit of all, wholly or partly outside of a contiguous group of claims for the benefit of all, not including the location work.

7. That the following persons were employed to perform Martinez, Dominik Martinez, Rich	m the work and Improvements described herein: <u>12ma-Edwore</u> and Martinez, Jerry MC GOWN, Baroine Sha
Mason Shaw, Robert J. Martinez	y Edwin + Dows Colly Danald Halcomby
8. That the work and improvements performed were:	Hennan # Z, & Nick Dominges. Id Road Work Consisting of Filling
	pped + Tossed branches over grown
brush. Collected Samples	FOR Chemistry.
9. Dated: 3-25-(] Signature:	
SUBSCRIBED AND SWORN TO before me, a Notary	Public this 25th day of August 20 17
By: Donald Holcomb	
Notary Public Qot Color	JAKE CARLSON Notary Public – Arizona Yavapai County
My Commission Expires 04-19-21	My Comm. Expires Apr 19, 2021
	No of Claimer 210
Bureau of Land Management	No. of Claims: x \$10 =
Arizona State Office	Check No.: Init
www.blm.gov/az	Receipt No.:
	For BLM Use Only

Form: MCF108 Revised July 2014 Page 2 of 2

This form is available from the Arizona Geological Survey and may be reproduced.

United States Department of the Interior Bureau of Land Management DIV OF LANDS, MINRLS & ENERGY ONE N CENTRAL AVE PHOENIX, AZ 85004 -4427 Phone: 602-417-9200

Receipt

No:

3962974

Transaction #: 4072818 Date of Transaction: 08/28/2017

CUSTOMER:

DORIS H COLBY PO BOX 495 WINKELMAN,AZ 85192-0011 US

LINE #	QTY	DESCRIPTION	REMARKS	UNIT PRICE	TOTAL	
1	1.00	,	POL 2017/29 WAV	- n/a -	290.00	
	TOTAL: \$290.00					

		PAYMENT INFORMATION		•
1	AMOUNT:	290.00	POSTMARKED:	N/A
	TYPE:	CHECK	RECEIVED:	08/28/2017
	CHECK NO:	640		
	NAME:	COLBY, DORIS H		
		PO BOX 495		
		WINKELMAN AZ 85192-0011 US		

REMARKS

This receipt was generated by the automated BLM Collections and Billing System and is a paper representation of a portion of the official electronic record contained therein.

Form 3830-2 (October 2013)	UNI LU STATES DEPARTMENT OF THE INTER BUREAU OF LAND MANAGEN			353275 107665 110305	VED
	INTENANCE FEE WAIVER CER			FORM APPRO DMB NO. 1004	
	SEE INSTRUCTIONS ON PA		Exj	pires: Oct <mark>o</mark> ber 43979	31, 2016
 The undersigned and all rela of America on September 1, The undersigned have perfor the undersigned must file an The undersigned understand a notice of intent to hold rec The undersigned understand intent to hold for these sites The undersigned understand document with the BLM ma 	iled for the assessment year beginning on Se the parties owned ten or fewer mining claim 20/15 rmed the assessment work required by law for affidavit of assessment work with the Burea that if the assessment work obligation has ra- iting this condition must be recorded by the that mill and tunnel sites may also be listed is required to be filed with the BLM by the 1 and acknowledge that pursuant to 43 U.S.C. y result in a fine of up to \$250,000, a prison unnel sites for which this waiver from paym	ns, mill, or tunnel sites located a for each mining claim listed prior au of Land Management (BLM) not yet come due under 30 U.S.C December 30th following the fill on this waiver and be waived fr December 30th following the fill c. 1212 and 18 U.S.C. 1001, the term not to exceed five years, o	nd maintained on Feder r to filing this waiver an by the December 30th f C. 28 (for those claims in ling of this waiver. rom payment of the main ing of this waiver. filing or recording of a f r both.	al lands in the U d understand tha ollowing the filin h their first assess intenance fee, and	t by filing this form, ng of this waiver. ment year only), that a notice of
	CLAIM OR SITE NAME		BLM RECORDA	TION SERIAL	NUMBER
ChiPPe	WZ		3532	16	1
SIOUX			3532	75	
BUCK			40766	7	
BUTTE			40766	8	
Charoe	Kee		40266	9	
5. HOPI			40767	2	
NaVaJo			10767	8	
B.BIRCKF	DOT		40766	6	and an and an and a state of the state of th
FIDUR	Gold #8		40262	6	
IO. DOC			41030	5	
The owner(s) (claimants) of the	above mining claims and sites are:	Dari	a H Cor	Day	
Mary No.	na Hagan har.	Man P.OAG	n file di	in Ma	rus Lara
(Own	ner's Name - Please Print)		(Owner's Sign	nature)	1
310 Krug	CM	Kruger	~VII/e	TEXAS	1622
/Ov	wner's Mailing Address)	(City	y)	(State)	(Zip Code)
(Owr	ner's Name - Please Print)		(Owner's Sign	iature)	
(Ov	wner's Mailing Address)	(City	y)	(State)	(Zip Code)
(Owr	ner's Name - Please Print)		(Owner's Sigr		
	wner's Mailing Address)	(Cit	y)	(State) o	(Zip Code)
(O)					
	ner's Name - Please Print)		(Owner's Sigr	nature)	
(Owi	ner's Name - Please Print) wner's Mailing Address)	E E D		(State)	(Zip Code)

(Owner's Name - Please Print)	(Owne	er's Signature)
(Owner's Mailing Address)	(City)	(State) (Zip Code)
(Owner's Name - Please Print)	(Owne	er's Signature)
(Owner's Mailing Address)	(City)	(State) (Zip Code)
(Owner's Name - Please Print)	(Owne	er's Signature)
(Owner's Mailing Address)	(City)	(State) (Zip Code)
		a a sé a a a a a a a a a a a a a a a a a
	(Oum	er's Signature)
(Owner's Name - Please Print)	(Owild	in the second

18 U.S.C. 1001 and 43 U.S.C. 1212 make it a crime for any person knowingly and willfully to make to any department or agency of the United States any false, fictitious or fraudulent statements or representations as to any matter within its jurisdiction.

INSTRUCTIONS

- 1. This certification is made under the provisions of 43 U.S.C. § 1744 and 30 U.S.C. §28-28k and the regulations thereunder (43 CFR Part 3830).
- 2. The claimant(s) must fill in the dates in paragraph 1 for the beginning and ending of the assessment year for which this waiver is sought.
- 3. The claimant(s) must fill in the date in paragraph 2 for the beginning of the assessment year for which this waiver is sought.
- 4. All claim and site names and BLM serial numbers must be listed for the mining claims, mill sites, and tunnel sites for which the waiver is sought.
- 5. All owners of the mining claims, mill sites, and tunnel sites and their addresses must be given.
- 6. This waiver form must be signed by all the claimants or their designated agent, in original form. If an agent is designated, a notarized designation of agent, signed by all of the claimants with proper address given, must be submitted with this waiver.
- 7. This form must be filed no later than September 1st for the upcoming assessment year in the BLM State Office where the mining claims or sites are recorded, or the waiver cannot be granted by the BLM. (Example: To obtain a waiver for the assessment year 2012, which begins on September 1, 2011, you must qualify for and file for a waiver no later than September 1, 2011, in the proper BLM State Office.)
- 8. For all mining claims which require assessment work, you must record an affidavit of labor on or before the December 30th immediately following the filing of this waiver. For all other mining claims or sites waived, you must record a notice of intent to hold on or before the December 30th immediately following the filing of this waiver.
- 9. Mill and tunnel sites may also be listed on this waiver and be waived from payment of the maintenance fee. A notice of intent to hold for these sites is required to be filed by the December 30th following the filing of this waiver.

ANOZIAA, XILIECU.
AMOTION SYNN 28 PUN 2105
9E:21 0 00 75 W.
BECENTE OFFICE

ĽIJ

FOR OFFICIAL USE ONLY

(Continued on page 3)

(Form 3830-2, page 2)

When Recorded Return Document <u>Many N. Larman</u> <u>Poris H. Collex</u> <u>P. Box 495</u> <u>Winkel Man, AZ. 85192</u> Check here is this is a change of address. Telephone:	2015-0040582 ADL 08/25/2015 04:19:5 Page: 1 of 3 Leslie M. Hoffman OFFICIAL RECORDS OF AVAPAI COUNTY \$15.00 DORIS COLBY 353275 407665 4/0305				
E-mail address:	·				


AFFIDAVIT OF PERFORMANCE OF ANNUAL WORK			2015	<u> </u>
1. State of Arizona, County of <u>Yavapai</u> ss: 2. I (Name) <u>Motor N. Larman</u>	BLM Date Stamp	IOENIX, AR	5 AUG 28	1 AZ STAT
3. Reside at (Address) <u>310 Kroger Road</u> City Kroger Ville County <u>Denton</u>		RIZOWA	P 12: 36	
State <u>IX</u> Zip <u>76 22</u> being duly sworn, depose and say that I am	a citizen of the United	States,	more f	than

eighteen years of age, and that all of the facts set forth in this affidavit, subject to the provisions and penalties of 18 U.S.C. 1001 pertaining to the filing of false, fictitious, or fraudulent statements with the United States, are true and correct according to the best of my knowledge, information and belief. 4. Owner's name and address (If not shown in Items 1-3 above).

5. That I am personally acquainted with the mining claim(s). The work and improvements were made by and at the expense of the owner(s) of said claim(s). Said contiguous group of claims, listed on this document, are situated in the

-op,	per B	Q Sptishal) Mining District;	Yavapai	County	Arizona.	
Line No.	AMC NUMBER	CLAIM/SITE NAME	COUNTY RECORDER DATA (If available)	TWP	RNG	SEC
1	35327	Chippeliz	3924147	13 N	34	17-18
2	353275	Sioux	3724148	13 N	3 11	17-18
3	407667	BUCK		13 N	3 W	12
4	407668	Butte		13N	3 W	17
5	407669	CHAREOKEE		13 N	3W	18
6	407677	Hopi		13 N	3 10	17

Form: MCF108 Revised July 2014 Page 1 of 2



AFFIDAVIT OF PERFORMANCE ANNUAL WORK - page 2

	BLM Date Stamp		PHOENIX, ARIZONA	2015 AUG 28 P	
7 407678 Navajo		13 N	34	18	1
8 407666 Black foot		13 N	34	18	1
9 407676 Flour Gold &		13 N	34	18	1
10 410305 Doe		13 N	34	17-18	

6. That between the dates starting at 12 o'clock noon on September 1, $20 \underline{///}$ and ending at 12 o'clock noon on September 1, $20 \underline{/5}$ at least $3 \underline{/60}$ dollars worth of work and improvements were done and performed upon said claim(s) or upon one or more of a contiguous group of claims for the benefit of all, wholly or partly outside of a contiguous group of claims for the benefit of all, not including the location work.

7. That the following persons were employed to perform the work and improvements described herein:

00 2 8. That the work and improvements performed were: 9. Dated -25-15 Signature: man SUBSCRIBED AND SWORN TO before me, a Notary Public, this day of By: OFFICIAL SEAL Notary Public JOANN JORDAN Votary Public - State of Arizona My Commission Expires YAVAPAI COUNTY My Comm. Expires Feb. 7, 2018 No. of Claims: Bureau of Land Management Check No .: Arizona State Office www.blm.gov/az Receipt No .: For BLM Use Only

Form: MCF108 Revised July 2014 Page 2 of 2

This form is available from the Arizona Geological Survey and may be reproduced.

WORKED THE DEEP REVINES In The ROAD Filling THEM IN with Packs AND GRAVEL. THE BRUSH IS OVER GROWN SO BAD WE DEWNED AND TOSSED THE BRUSH. A LOT OF STAKES ARE MISSING DUE TO SOME COMPANY TRING TO OVER STAKE. TRYING TO REPLACE, STAKES THAT ARE MISSING AND MAKE A MAD OF THESE CLAIMS. DID EXTENSIVE SAMPLING AND CHEMISTRY WORK ON THESE CLAIMS,

People who preformed work and Improvements pameta, Roward and Dominik MARTINEZ, Doris And Edwin Colley, Bernice and Albert Hrck, Jessica And Jared Sikes, Shawn and Donald Holcomb, Lorraine Shaw, Jerry and YARA McCown, Nicole Kimberly, Ashley and Jeriminh LARMAN

υ 2

2015

AUG 28 P

12:3

HOENIX, ARIZONA

This document was prepared by: Mary Larman 310 Kruger Road Krugerville, Texas 76227

Return To: Mary Larman 310 Kruger Road Krugerville, Texas 76227

POWER OF ATTORNEY

OF

Mary Larman

NOTICE: THE POWERS GRANTED BY THIS DOCUMENT ARE BROAD AND SWEEPING. THEY ARE EXPLAINED IN THE POWER OF ATTORNEY ACT, CHAPTER XII, TEXAS PROBATE CODE. IF YOU HAVE ANY QUESTIONS ABOUT THESE POWERS, OBTAIN COMPETENT LEGAL ADVICE. THIS DOCUMENT DOES NOT AUTHORIZE ANYONE TO MAKE MEDICAL AND OTHER HEALTH-CARE DECISIONS FOR YOU. YOU MAY REVOKE THIS POWER OF ATTORNEY IF YOU LATER WISH TO DO SO.

DOC#514273021

I. PRINCIPAL AND ATTORNEY-IN-FACT

I, Mary Larman, who reside at 310 Kruger Road, Krugerville, Texas 76227, appoint the following person to serve as my attorney-in-fact, to act for me in any lawful way with respect to the subjects indicated below:

Doris Colby Dudleyville, Arizona

II. EFFECTIVE TIME

This power of attorney is effective immediately and will continue to be effective until my death or until I become disabled or incapacitated. My disability or incapacity will be determined by my physician (or a physician chosen by my attorney-in-fact if I do not have a physician or if my physician is unavailable) and set forth in a written certification.

Pursuant to the Health Insurance Portability and Accountability Act of 1996 ("HIPAA") and all other applicable state and federal laws, and exclusively for the purpose of making a determination of my incapacitation or incapability of managing my financial affairs and obtaining an affidavit of such incapacitation by a physician, I authorize any health care provider to disclose to the person named herein as my "attorney-in-fact" any pertinent individually identifiable health information sufficient to determine whether I am mentally or physically capable of managing my financial affairs. In exercising such authority, my attorney-in-fact constitutes my "personal representative" as defined by HIPAA.

5

28

III. POWERS OF ATTORNEY-IN-FACT

To the extent permitted by law, my attorney-in-fact may act in my name, place, and stead in any way that I myself could with respect to the following

YOUR ATTORNEY-IN-FACT SHALL BE AUTHORIZED TO ENGAGE ONLY IN THOSE ACTIVITIES THAT ARE INITIALED.



BUSINESS OPERATION TRANSACTIONS:

- Buy, sell, expand, reduce, or terminate a business interest, including but not limited to shares in a corporation, membership interests in a limited liability company, and partnership interests in a general, limited, or limited liability partnership.
- Manage and operate any business or business interest that I now have or later acquire, including but not limited to the authority to:
 - Enter into, amend, enforce, and terminate any business 0 contract.
 - Disburse, receive, and demand money in the operation of the business.
 - Merge, reorganize, or sell a business or part of a business.
 - Determine the location, nature, and method of operating the business.
 - Hire and discharge employees and agents. ۲
- If an agent is permitted by law to act for a principal, and subject to the terms of any partnership or operating agreement, perform any duty and exercise any right, power, or privilege that I have under a partnership or operating agreement, to enforce the terms of a partnership or operating agreement, and to defend, arbitrate, and settle any legal proceeding to which I am a party because of membership in a partnership or limited liability company.
- Exercise a right, power, or privilege that I have as the holder of a bond, share, or instrument of similar character and to defend, arbitrate, and settle any legal proceeding to which I am a party because of any bond, share, or similar instrument.

υ $\overline{\Sigma}$

Exercise all powers with respect to business operation transactions that I could if present and under no disability.

My attorney-in-fact is empowered to take all further action, including the payment of expenditures and the preparation and execution of all documents, as my attorney-in-fact deems necessary or appropriate to fully effectuate the purposes of the foregoing matters. CO ARIZONI

IV. **GENERAL PROVISIONS**

- 1) <u>Reliance By Third Parties.</u> I hereby agree that any third party receiving a duly executed copy of this document may rely on and act under it. Revocation or termination of this power of attorney will be ineffective as to a third party unless and until that third party receives actual notice or knowledge of the revocation or termination. For myself and for my heirs, executors, legal representatives, devisees, and assigns, I hereby agree to indemnify and hold harmless any third party from any and all claims because of good faith reliance on this instrument.
- 2) <u>Severability.</u> If any provision in this power of attorney is found to be invalid or unenforceable, this invalidity or unenforceability will not affect the other provisions of this document, and the other provisions will be given effect without the invalid or unenforceable provision.
- 3) <u>Revocation of Prior Powers of Attorney.</u> I revoke all durable powers of attorney naming me as principal executed prior to this document, specifically excluding any health care powers of attorney and advance health care directives.
- 4) <u>Revocation.</u> I may revoke this power of attorney at any time.
- 5) Duty to Inform and Account. My attorney-in-fact shall timely inform me of any actions taken pursuant to this power of attorney. Failure of my attorney-in-fact to inform timely, as to third parties, shall not invalidate any action of the attorney-in-fact. My attorney-in-fact shall provide an accounting for all funds handled and all acts performed as my attorney-infact, but only upon my request or the request of a personal representative or a fiduciary acting on my behalf. Any requirement of my attorney-infact to file inventories and accounts with the county clerk or with the court is specifically waived.
- 6) Compensation and Reimbursement. My attorney-in-fact is entitled to reasonable compensation for services provided on my behalf pursuant to this power of attorney. My attorney-in-fact will be reimbursed for all reasonable expenses incurred relating to his or her responsibilities under this power of attorney. ARIZON

U 2 w

- 7) <u>No Personal Benefit</u>. Except as specifically provided in this document, my attorney-in-fact may not personally benefit from any transaction engaged in or on my behalf, or use my assets to discharge any of his or her own legal obligations, excluding me and those I am legally obligated to support.
- 8) <u>Liability of Attorney-in-Fact.</u> All persons or entities that in good faith endeavor to carry out the provisions of this power of attorney will not be liable to me, my estate, or my heirs for any damages or claims arising because of their actions or inactions based on this power of attorney. My estate will indemnify and hold them harmless. A successor attorney-infact will not be liable for the acts of a prior attorney-in-fact.
- 9) <u>Copies.</u> A copy of this power of attorney shall be effective as an original for all purposes.

IN WITNESS WHEREOF, the undersigned has executed this power of attorney on the date set forth below.

Date: 7 Aug 2015 Mary Larman Signature of Mary Larman

DLM AZ STATE OFFIC 2015 AUG 28 P 12: 3 PHOENIX, ARIZONA

THE ATTORNEY-IN-FACT OR AGENT, BY ACCEPTING OR ACTING UNDER THE APPOINTMENT, ASSUMES THE FIDUCIARY AND OTHER LEGAL RESPONSIBILITIES OF AN AGENT.


ACKNOWLEDGMENT OF NOTARY PUBLIC

State of Texas lenton County of _

On this <u>7</u>th day of <u>HUJUS</u>, 20<u>15</u>, before me, the undersigned Notary Public, personally appeared Mary Larman, personally known to me (or proved to me on the basis of satisfactory evidence) to be the individual who signed the foregoing power of attorney and acknowledged to me that he or she executed the same in his or her authorized capacity, and that by such signature, the person executed the instrument.

Witness my hand and seal.

Signature of Notary Public:



2015 AUG 28 P 12: 3 Phoenix, Arizona

Form 3830-2	
(October 2013)	

UNITED STATES
DEPARTMENT OF THE INTERIOR
BUREAU OF LAND MANAGEMENT

MAINTENANCE FEE WAIVER CERTIFICATION

407665 FORM APPROVED OMB NO. 1004-0114 Expires: October 31, 2016

SEE INSTRUCTIONS ON PAGE 2

- This small miner waiver is filed for the assessment year beginning on September 1, 2015 and ending on September 1, 2016 1.
- The undersigned and all related parties owned ten or fewer mining claims, mill, or tunnel sites located and maintained on Federal lands in the United States 2 of America on September 1, 2015.
- 3. The undersigned have performed the assessment work required by law for each mining claim listed prior to filing this waiver and understand that by filing this form, the undersigned must file an affidavit of assessment work with the Bureau of Land Management (BLM) by the December 30th following the filing of this waiver.
- The undersigned understand that if the assessment work obligation has not yet come due under 30 U.S.C. 28 (for those claims in their first assessment year only), 4. a notice of intent to hold reciting this condition must be recorded by the December 30th following the filing of this waiver.
- The undersigned understand that mill and tunnel sites may also be listed on this waiver and be waived from payment of the maintenance fee, and that a notice of 5. intent to hold for these sites is required to be filed with the BLM by the December 30th following the filing of this waiver.
- 6. The undersigned understand and acknowledge that pursuant to 43 U.S.C. 1212 and 18 U.S.C. 1001, the filing or recording of a false, fictitious, or fraudulent document with the BLM may result in a fine of up to \$250,000, a prison term not to exceed five years, or both.
- 7. The mining claims, mill or tunnel sites for which this waiver from payment of the maintenance fees is requested are:

CLAIM OR SITE NAME	BLM RECORDA	ATION SERIA	L NUMBER
Rose	4074	,86	1
Plymouth	4074	579	
Plymouth #2	4076	80	
PIV MOUTH #3	4076	81	
PIVMOUTH #4	4076	82	
Plymouth #5	4076	.83	
PINMOUTH #10	4074	84	
Plymouth #7	4076	85	
Finch	4076	571	•
10. Finch #2	410:	306	
The owner(s) (claimants) of the above mining claims and sites are:			
	$\ $		
Donald E. Holcomb Jr. JE			
(Owner's Name - Please Print)	(Owner's Sig	nature)	0
P.O. Box 495 WINI	lelman	Ah.	85-192
(Owner's Mailing Address)	(City)	(State)	(Zip Code)
			C73
		mature) 5	
(Owner's Name - Please Print)	(Owner's Sig	inature) Cr	
	(City)	× (State)	(Zip:Code)
(Owner's Mailing Address)	(City)		
		T S	mm
(Owner's Name - Please Print)	(Owner's Sig	gnature) N	-11
		$\gg \omega$	
(Owner's Mailing Address)	(City)	(State)	(Zip Code)
	(0	matural	
(Owner's Name - Please Print)	(Owner's Sig	gnature)	
(Owner's Name - Please Print) (Owner's Mailing Address)	(Owner's Sig	gnature) (State)	(Zip Code)

(Owner's Name - Please Print)	(Owner	's Signature)	
(Owner's Mailing Address)	(City)	(State)	(Zip Code)
·			
(Owner's Name - Please Print)	(Owner	's Signature)	
(Owner's Mailing Address)	(City)	(State)	(Zip Code)
(Owner's Name - Please Print)	(Owner'	's Signature)	
(Owner's Mailing Address)	(City)	(State)	(Zip Code)
		• • • • • • • • • • • • • • • • • • •	uters for a sec
(Owner's Name - Please Print)	(Owner	's Signature)	······
			s <u>i a si si si si</u> si
(Owner's Mailing Address)	(City)	(State)	(Zip Code)

18 U.S.C. 1001 and 43 U.S.C. 1212 make it a crime for any person knowingly and willfully to make to any department or agency of the United States any false, fictitious or fraudulent statements or representations as to any matter within its jurisdiction.

INSTRUCTIONS

- 1. This certification is made under the provisions of 43 U.S.C. § 1744 and 30 U.S.C. §28-28k and the regulations thereunder (43 CFR Part 3830).
- 2. The claimant(s) must fill in the dates in paragraph 1 for the beginning and ending of the assessment year for which this waiver is sought.
- 3. The claimant(s) must fill in the date in paragraph 2 for the beginning of the assessment year for which this waiver is sought.
- 4. All claim and site names and BLM serial numbers must be listed for the mining claims, mill sites, and tunnel sites for which the waiver is sought.
- 5. All owners of the mining claims, mill sites, and tunnel sites and their addresses must be given.
- 6. This waiver form must be signed by all the claimants or their designated agent, in original form. If an agent is designated, a notarized designation of agent, signed by all of the claimants with proper address given, must be submitted with this waiver.
- 7. This form must be filed no later than September 1st for the upcoming assessment year in the BLM State Office where the mining claims or sites are recorded, or the waiver cannot be granted by the BLM. (Example: To obtain a waiver for the assessment year 2012, which begins on September 1, 2011, you must qualify for and file for a waiver no later than September 1, 2011, in the proper BLM State Office.)
- 8. For all mining claims which require assessment work, you must record an affidavit of labor on or before the December 30th immediately following the filing of this waiver. For all other mining claims or sites waived, you must record a notice of intent to hold on or before the December 30th immediately following the filing of this waiver.
- 9. Mill and tunnel sites may also be listed on this waiver and be waived from payment of the maintenance fee. A notice of intent to hold for these sites is required to be filed by the December 30th following the filing of this waiver.

ANOZIAA .XIMBOHA

SOIS AUG 28 P 12: 38

ELM AZ STATE OFFICE RECEIVED FOR OFFICIAL USE ONLY

(Continued on page 3)

(Form 3830-2, page 2)

4. .

When Recorded Return Document to: <u> Donolo</u> <u> E</u> , Holcomb	٩.	2015-0040580 08/25/2015 04:19:57 Leslie M. Hoffman OFFICIAL RECORDS OF YAVAPAI COUNTY \$15.00 DORIS COLBY
P.O. BOX 495- WINKEIMON AZ		IIIII Markani Malekatin' Alarkatika ing katalari katalarika ing katalarika ing katalarika ing katalarika ing ka
Check here is this is a change of address.		407665 410-305
E-mail address:		

AFFIDAVIT OF PERFORMANCE OF ANNUAL WORK				
1. State of Arizona, County of <u>VOVOPJI</u> ss: 2. I (Name) <u>DODJID E. HOICOMB</u> Jr. 3. Reside at (Address) <u>4244 Nopa</u> <u>Judicynille</u> <u>R. F.O. Box 495</u> City <u>WINHE/MON</u> County <u>PINJ</u>	BLM Date Stamp	PHOENIX, ARIZONA	2015 AUG 28 P 12: 3	SUM AZ STATE OFFIC
State AD Zip 85-19,2 being duly sworn, depose and say that I am			00	E.I
eighteen years of age, and that all of the facts set forth in this affidavit, sub U.S.C. 1001 pertaining to the filing of false, fictitious, or fraudulent stateme	lect to the provision	s and nor	altion (of 19

eighteen years of age, and that all of the facts set forth in this affidavit, subject to the provisions and penalties of 18 U.S.C. 1001 pertaining to the filing of false, fictitious, or fraudulent statements with the United States, are true and correct according to the best of my knowledge, information and belief. 4. Owner's name and address (If not shown in Items 1-3 above).

5. That I am personally acquainted with the mining claim(s). The work and improvements were made by and at the expense of the owner(s) of said claim(s). Said contiguous group of claims, listed on this document, are situated in the

ppi	Basis	م (optional) Mining District; _	yarapai	County,	Arizona.	
Line		CLAIM/SITE NAME	COUNTY RECORDER DATA (If available)	TWP	RNG	SEC
1	407686	ROSE		13 N	3W	11
2	407679	Plymouth		13 N	3W	8
3	407680	Ply mouth #2		13 N	3W	8
4	407681	Plymouth #3		13 N	3W	8
5	407682	Flymouth #4	-	13N	3W	8
6	407683	KIV MOUTH #5		13 M	30	8



Form: MCF108 Revised July 2014 Page 1 of 2

AFFIDAVIT OF PERFORMANCE OF ANNUAL WORK - page 2

	BLM Date Stamp		PHOENIX. ARI	2015 AUG 28 P	OLM AZ STATE Q
7 407684 P/V mouthto		13 N	32	i.s	
8 407685 P/V mouth #7		13N	3W	8	
9 407671 Filech		13N	3W	8]
10 4/0306 Finch #2		13N	3W	8	1

6. That between the dates starting at 12 o'clock noon on September 1, $20 \underbrace{14}_{4}$ and ending at 12 o'clock noon on September 1, $20 \underbrace{15}_{4}$ at least $\underbrace{4100, 60}_{4}$ dollars worth of work and improvements were done and performed upon said claim(s) or upon one or more of a contiguous group of claims for the benefit of all, wholly or partly outside of a contiguous group of claims for the benefit of all, not including the location work.

7. That the following persons were employed to perform the work and improvements described herein:

30

8. That the work and improvements performed were:

TIAC 9. Dated Signature SUBSCRIBED ORN TO before me. a Notary Public. 202 dav By: OFFICIAL SEAL JOANN JORDAN Notary Public-Notary Public - State of Arizona YAVAPAI COUNTY My Comm. Expires Feb. 7, 2018 My Commission Expires No. of Claims: _____ x \$10 =____ Bureau of Land Management Check No.: Init. **Arizona State Office** www.blm.gov/az Receipt No.: For BLM Use Only

Form: MCF108 Revised July 2014 Page 2 of 2

This form is available from the Arizona Geological Survey and may be reproduced.

ROAD WAS GENTING URRY BAD WE FILLED IN BAVINES WITH ROCK AND GRAVEL. DRUNED AND TOSSED THE BRUSH. Cleaned All The RASH AND OLD WOOD UP AT FINCH CABIN, DID EXTENSIVE, SAMPLING AND CHEMISTRY. Deople who Helper performe work AND Improvements. DAME/A, EDWARD, AND DOMINIK MARTINEZ, DOR'S AND EDWIN COIBY, BERNICE AND ALBERT HECK, JESSICA AND JARED SIKES, SHAWN AND DONALD HOLGOMD, LORRAINT SHAW, JERRY AND YARA MCCOWN, Nicole Kimberly, ASHLEY AND JERIMIAH LARMAN. HOENIX. ARIZONA 1 AUG 28 P 12:

Form 3830-2	
October 2013)	

UNITED STATES DEPARTMENT OF THE INTERIOR BUREAU OF LAND MANAGEMENT

MAINTENANCE FEE WAIVER CERTIFICATION

43979

FORM APPROVED OMB NO. 1004-0114 Expires: October 31, 2016

SEE INSTRUCTIONS ON PAGE 2

- 1
- This small miner waiver is filed for the assessment year beginning on September 1, <u>2015</u> and ending on September 1, <u>2016</u>. The undersigned and all related parties owned ten or fewer mining claims, mill, or tunnel sites located and maintained on Federal lands in the United States -2 of America on September 1, 2015.
- 3. The undersigned have performed the assessment work required by law for each mining claim listed prior to filing this waiver and understand that by filing this form, the undersigned must file an affidavit of assessment work with the Bureau of Land Management (BLM) by the December 30th following the filing of this waiver.
- 4. The undersigned understand that if the assessment work obligation has not yet come due under 30 U.S.C. 28 (for those claims in their first assessment year only), a notice of intent to hold reciting this condition must be recorded by the December 30th following the filing of this waiver.
- The undersigned understand that mill and tunnel sites may also be listed on this waiver and be waived from payment of the maintenance fee, and that a notice of 5. intent to hold for these sites is required to be filed with the BLM by the December 30th following the filing of this waiver.
- 6. The undersigned understand and acknowledge that pursuant to 43 U.S.C. 1212 and 18 U.S.C. 1001, the filing or recording of a false, fictitious, or fraudulent document with the BLM may result in a fine of up to \$250,000, a prison term not to exceed five years, or both.
- 7. The mining claims, mill or tunnel sites for which this waiver from payment of the maintenance fees is requested are:

CLAIM OR SITE NAME	BLM RECORDATION SERIAL NUMBER
1. OWI	43979 1
2.Commissany	43980
3.C.Ommissahl (2)	43981
4. Flour Gold	43982
5. Flour Gold (2)	43983
6. Flour Gold (3)	43984
7. Flour Gold (4)	43985
8. Flour Gold (5)	43986
9.Flour Gold (6)	43987
10.	

The owner(s) (claimants) of the above mining claims and sites are:

515 (Owner's Name - Please Print)

(Owner's Signature)

(State)

(Zip Code)

vw/ 9/10/20

(Owner's Mailing Address)

(City)

(City)

(Owner's Name - Please Print)		(Owner's Signature)	1 20
(Owner's Mailing Address)	(City)	(State)	(7)
		AR	Loren I from
(Owner's Name - Please Print)		(Owner's Signature)	, , , , , , , , , , , , , , , , , , ,
(Owner's Mailing Address)	(City)	(State)	
(Owner's Mailing Address)	(City)		
(Owner's Name - Please Print)	TERE	(Owner's Signature)	

(Owner's Mailing Address)

(Owner's Name - Please Print)		(Owne	er's Signature)	
	•			
(Owner's Mailing Address)		(City)	(State)	(Zip Cod
·				
(Owner's Name - Please Print)		(Owne	er's Signature)	
(Owner's Mailing Address)		(City)	(State)	(Zip Cod
		~~~~~		
			· · · · · · · · · · · · · · · · · · ·	
(Owner's Name - Please Print)		(Owne	r's Signature)	
(Owner's Mailing Address)		(City)	(State)	(Zip Coc
(Owner's Name - Please Print)		(Owne	er's Signature)	
(Owner's Mailing Address)		(City)	(State)	(Zip Cod

18 U.S.C. 1001 and 43 U.S.C. 1212 make it a crime for any person knowingly and willfully to make to any department or agency of the United States any false, fictitious or fraudulent statements or representations as to any matter within its jurisdiction.

#### INSTRUCTIONS

- 1. This certification is made under the provisions of 43 U.S.C. § 1744 and 30 U.S.C. §28-28k and the regulations thereunder (43 CFR Part 3830).
- 2. The claimant(s) must fill in the dates in paragraph 1 for the beginning and ending of the assessment year for which this waiver is sought.

3. The claimant(s) must fill in the date in paragraph 2 for the beginning of the assessment year for which this waiver is sought.

- 4. All claim and site names and BLM serial numbers must be listed for the mining claims, mill sites, and tunnel sites for which the waiver is sought.
- 5. All owners of the mining claims, mill sites, and tunnel sites and their addresses must be given.
- 6. This waiver form must be signed by all the claimants or their designated agent, in original form. If an agent is designated, a notarized designation of agent, signed by all of the claimants with proper address given, must be submitted with this waiver.
- 7. This form must be filed no later than September 1st for the upcoming assessment year in the BLM State Office where the mining claims or sites are recorded, or the waiver cannot be granted by the BLM. (Example: To obtain a waiver for the assessment year 2012, which begins on September 1, 2011, you must qualify for and file for a waiver no later than September 1, 2011, in the proper BLM State Office.)
- 8. For all mining claims which require assessment work, you must record an affidavit of labor on or before the December 30th immediately following the filing of this waiver. For all other mining claims or sites waived, you must record a notice of intent to hold on or before the December 30th immediately following the filing of this waiver.
- 9. Mill and tunnel sites may also be listed on this waiver and be waived from payment of the maintenance fee. A notice of intent to hold for these sites is required to be filed by the December 30th following the filing of this waiver.

ANOZIAA ,XIMBOHA

2012 VIC 38 B 13: 34

SUM AZ STATE OFFICE

FOR OFFICIAL USE ONLY

(Continued on page 3)

(Form 3830-2, page 2)

174 KS	When Recorded Return Documen Doh IS H. $SolbyF_{10}, BoX 495WINKP I Mah, AZ$ . $85^{-}192$ Check here is this is a change of address.	2015-0040581 ADL 08/25/2015 04:19:5 Page: 1 of 3 Leslie M. Hoffman OFFICIAL RECORDS OF HVAPAI COUNTY \$15.00 DORIS COLBY 43979
-	Telephone:	
	E-mail address:	

AFFIDAVIT OF PERFORMANCE OF ANNUAL WORK			•	20	1
1. State of Arizona, County of <u>XZVZP31</u> ss:	BLM Date		HOEN	2015 AUG	MAZ
2. I (Name) <u><i>Pohis</i></u> <u>H</u> , <u>Colby</u> 3. Reside at (Address) <u>4244</u> <u>NoPal</u>	Stamp		IX, AF	28	STAT
Dudlex Ville, AT. P.O. Box 495			RIZON	ä d	EOFF
City Winkelman County PINZ/		waltum - down the design of the	D	ω	2
Statery 7 7in 85192 being duly guern danage and any that I am					

State Trad. Zip 8 217 2 being duly sworn, depose and say that I am a citizen of the United States, more than eighteen years of age, and that all of the facts set forth in this affidavit, subject to the provisions and penalties of 18 U.S.C. 1001 pertaining to the filing of false, fictitious, or fraudulent statements with the United States, are true and correct according to the best of my knowledge, information and belief. 4. Owner's name and address (If not shown in Items 1-3 above).

5. That I am personally acquainted with the mining claim(s). The work and improvements were made by and at the expense of the owner(s) of said claim(s). Said contiguous group of claims, listed on this document, are situated in the

pe	Basis	a (optional) Mining District;	yarapai	County,	Arizona.	
Line No.	AMC NUMBER	CLAIM/SITE NAME	COUNTY RECORDER DATA (If available)	TWP	RNG	SEC
1	43919	ow/	152 151	13 N	3W	18219
2	43980	Commissary	1401581	13 N	32	1841
3	43981	Commissary	1461477	13 N	3W	18
4	43982	Flour Gold	1431173	13 N	3W	18
5	43983	Flour Gold 3	1431349	13 N	3W	18
6	43984	Flour Golt3	143 13 50	13 N	34	18

AUG 3 1 2015

Form: MCF108 Revised July 2014 Page 1 of 2

	BLM Date Stamp		PHOENIX, ARIZONA	2015 AUG 28 🏳 12: 🕇	BLM AZ STATE OFFICE
7 43 985 Flour #4	43985	13N	3W	18	Ï'
8 43986 Flour #5	43986	13N	3W	18	1
9 43987 Flour #6	43981	13 N	3W	18	1
10					1

6. That between the dates starting at 12 o'clock noon on September 1, 20  $\underline{//}$  and ending at 12 o'clock noon on September 1, 20  $\underline{//}$  at least \$  $\underline{5500}$  dollars worth of work and improvements were done and performed upon said claim(s) or upon one or more of a contiguous group of claims for the benefit of all, wholly or partly outside of a contiguous group of claims for the benefit of all, not including the location work.

7. That the following persons were employed to perform the work and improvements described herein:

8. That the work and improvements performed were: ached 9. Dated: 8-25- 15 Signature: n SUBSCRIBED AND SWORN TO before me, a Notary Public, this day of 20 By: OFFICIAL SEAL ATUID) Notary Public JOANN JORDAN Notary Public - State of Arizona YAVAPAI COUNTY My Commission Expires 2 mil My Comm. Expires Feb. 7, 2018 No. of Claims: _____ x \$10 =___ **Bureau of Land Management** Check'No.: _____ Init. **Arizona State Office** www.blm.gov/az Receipt No.: For BLM Use Only

Form: MCF108 Revised July 2014 Page 2 of 2

This form is available from the Arizona Geological Survey and may be reproduced.

WORKED THE ROAD IN THE WASH ON EnTRANCE. SKID DRUG THE WITSH ON ENTRANCE. SKID DRUG THE ROAD INAFRIC AREAS TO THE MAIN SHAFT #4. TOOK MORE SAMPLES IN THE BOTTOM OF THE TRENCH. STARTED RECTAINING THE BOTTOM OF THE TRENCH. STARTED 2 DAYS WE HAD THE BACKOE. THROUGH THE YEAR SAMPLING ON #4 Shows 900D VALUES. STAKES ARE MISSING ON #4 SHOWS 900D VALUES. STAKES ARE Missing All over This SET OF CLAIMS, AS WR HAVE PROBLEMS EVERY YEAR, WE ARE Finding AlliAnce mining STAKES THEOUGH THE PROPERTY INSTEAD OF OUR OWN. OUR LAWYER HAS CONTACTED THEM REMOURDLYS TIMES OF HOW DID THESE CLAIMS HAVE BEEN Held. People who DREFORMED THE WORK AND IMPROVMENTS. JESSICA + JARED SIKES, DAM, EDWARD AND DOMINIK MARTINEZ, SHAWN - DONALD Hakomb, BERNICE AND AlbERT HECK, EDWIN AND DORIS COLBY, LORRAINE SHAW, JERRY McCown, Nichole And KIMBERLY, Ashley AND JERMIAH LARMAN YARA MCOWN ENIX, ARIZOMA THE OFF υ 2 6

¢

United States Department of the Interior Bureau of Land Management LANDS/RECREATION & PLANNING ONE N CENTRAL AVE PHOENIX, AZ 85004 -2203 Phone: 602-417-9200

Receipt

No:

3379798

Transaction #: 3478061 Date of Transaction: 08/28/2015

CUSTOMER:

DORIS H COLBY PO BOX 495 WINKELMAN,AZ 85292-0495 US

LINE #	QTY	DESCRIPTION	REMARKS	UNIT PRICE	TOTAL
1	1.00		POL 2015/29 WAV	- n/a -	290.00
			TOTA	AL:	\$290.00

		PAYMENT INFORMATION		
1	AMOUNT:	290.00	POSTMARKED:	N/A
	TYPE:	CHECK	RECEIVED:	08/28/2015
	CHECK NO:	541		
		COLBY, DORIS H PO BOX 495 WINKELMAN AZ 85292-0495 US		

#### REMARKS

This receipt was generated by the automated BLM Collections and Billing System and is a paper representation of a portion of the official electronic record contained therein.

122	NT	n Kan	ontă entă patața		and a second sec	A
	AUG	3	apress	201	5	
B	Y: J	r	Campelina	adda ywy Arfan a cynag y add	andre serve e argentes	JULA managements

Form 3830-2	
October 2013)	

	UNITED STATES
I	DEPARTMENT OF THE INTERIOR
В	UREAU OF LAND MANAGEMENT

MAINTENANCE FEE WAIVER CERTIFICATION

# 407665

FORM APPROVED OMB NO. 1004-0114 Expires: October 31, 2016

#### SEE INSTRUCTIONS ON PAGE 2

- 1. This small miner waiver is filed for the assessment year beginning on September 1,2015 and ending on September 1,2016.
- The undersigned and all related parties owned ten or fewer mining claims, mill, or tunnel sites located and maintained on Federal lands in the United States of America on September 1, 2015.
- 3. The undersigned have performed the assessment work required by law for each mining claim listed prior to filing this waiver and understand that by filing this form, the undersigned must file an affidavit of assessment work with the Bureau of Land Management (BLM) by the December 30th following the filing of this waiver.
- 4. The undersigned understand that if the assessment work obligation has not yet come due under 30 U.S.C. 28 (for those claims in their first assessment year only), a notice of intent to hold reciting this condition must be recorded by the December 30th following the filing of this waiver.
- 5. The undersigned understand that mill and tunnel sites may also be listed on this waiver and be waived from payment of the maintenance fee, and that a notice of intent to hold for these sites is required to be filed with the BLM by the December 30th following the filing of this waiver.
- 6. The undersigned understand and acknowledge that pursuant to 43 U.S.C. 1212 and 18 U.S.C. 1001, the filing or recording of a false, fictitious, or fraudulent document with the BLM may result in a fine of up to \$250,000, a prison term not to exceed five years, or both.
- 7. The mining claims, mill or tunnel sites for which this waiver from payment of the maintenance fees is requested are:

CLAIM OR SITE NAME	BLM RECORDATION SERI	AL NUMBER
1. Finch #3	41030	7 1
2. FINCH #4	410302	8
3. FINCH #5	407672	2
A. FINCH #6	407673	5
FINCH #7	410309	2
FINCH #8	410310	2
FINCH #9	40767	4
8. Javelina	4/03/2	2
Jack Rabbit	41031	1
10. APache	40766	5
The owner(s) (claimants) of the above mining claims and sites are:		
Pamela F. Martinez (Owner's Name - Please Print) 1718 Si Magdina Ave 1	(Owner's Signature)	85711
(Owner's Mailing Address)	(City) (State)	(Zip Code)
(Owner's Name - Please Print)	(Owner's Signature)	
(Owner's Name - Frease Frint)	(Owner's Signature)	
(Owner's Mailing Address)	(City) (State)	(Zip Code)
(Owner's Name - Please Print)	(Owner's Signature)	
(Owner's Mailing Address) $\forall \mathbb{N} \Theta \mathbb{Z}   \mathbb{Y} \forall \mathbb{Y}$	INBOHC (City) (State)	(Zip Code)
29 b 1:51	9NV SIOZ	
(Owner's Name - Please Print)	(O	
(Owner's Mailing Address)	(City) (State)	(Zip Code)
(Continued on page 2) SEP 10 2015		NW 9/10

(Owner's Name - Please Print)			(Owner's Signature)	
(Owner's Mailing Address)	and the state	(City)	(State)	(Zip Code)
· · · · · · · · · · · · · · · · · · ·				
(Owner's Name - Please Print)			(Owner's Signature)	
(Owner's Mailing Address)		(City)	(State)	(Zip Code)
(Owner's Name - Please Print)	<u> </u>		(Owner's Signature)	
(Owner's Mailing Address)		(City)	(State)	(Zip Code)
(Owner's Name - Please Print)			(Owner's Signature)	
C C 4.5 4.33			ta Const. Agente in	at a second
(Owner's Mailing Address)		(City)	(State)	(Zip Code)

18 U.S.C. 1001 and 43 U.S.C. 1212 make it a crime for any person knowingly and willfully to make to any department or agency of the United States any false, fictitious or fraudulent statements or representations as to any matter within its jurisdiction.

#### INSTRUCTIONS

- 1. This certification is made under the provisions of 43 U.S.C. § 1744 and 30 U.S.C. §28-28k and the regulations thereunder (43 CFR Part 3830).
- 2. The claimant(s) must fill in the dates in paragraph 1 for the beginning and ending of the assessment year for which this waiver is sought.
- 3. The claimant(s) must fill in the date in paragraph 2 for the beginning of the assessment year for which this waiver is sought.
- 4. All claim and site names and BLM serial numbers must be listed for the mining claims, mill sites, and tunnel sites for which the waiver is sought.
- 5. All owners of the mining claims, mill sites, and tunnel sites and their addresses must be given.
- 6. This waiver form must be signed by all the claimants or their designated agent, in original form. If an agent is designated, a notarized designation of agent, signed by all of the claimants with proper address given, must be submitted with this waiver.
- 7. This form must be filed no later than September 1st for the upcoming assessment year in the BLM State Office where the mining claims or sites are recorded, or the waiver cannot be granted by the BLM. (Example: To obtain a waiver for the assessment year 2012, which begins on September 1, 2011, you must qualify for and file for a waiver no later than September 1, 2011, in the proper BLM State Office.)
- 8. For all mining claims which require assessment work, you must record an affidavit of labor on or before the December 30th immediately following the filing of this waiver. For all other mining claims or sites waived, you must record a notice of intent to hold on or before the December 30th immediately following the filing of this waiver.
- 9. Mill and tunnel sites may also be listed on this waiver and be waived from payment of the maintenance fee. A notice of intent to hold for these sites is required to be filed by the December 30th following the filing of this waiver.



2015-00405 08/25/2015 Leslie M OFFICIAL R DORIS COLBY DORIS COLBY		DL 4 Page I COUNTY	10 1 of \$15.0	305
	olen, i+kolen kant	an pantoki	u). Mi	
Winkelman 85192		4	07	665
Check here is this is a change of address.				
Telephone:				
E-mail address:				
			2	1
AFFIDAVIT OF PERFORMANCE OF ANNUAL WORK				$\geq$
1. State of Arizona, County of		OENIX.	AUG	REC
	BLM Date	X. P	26	SM
2.1 (Name) Pamela F Martinez	Stamp	50	σ	ME
3. Reside at (Address) 118 S. Magnolia Ave		ARIZON		-71
ۍ ۲		A	27	5.3
City TUCSON County Pima				
State AZZip 85711 being duly sworn, depose and say that I am	a citizen of the Un	ited States	more	than
eignieen years of age, and that all of the facts set forth in this affidavit, sub	piect to the provision	ns and ner	nalties	of 18
U.S.C. 1001 pertaining to the filing of false, fictitious, or fraudulent statemet correct according to the best of my knowledge, information and belief.	ents with the United	States, ar	e true a	and
4. Owner's name and address (If not shown in Items 1-3 above).				

5. That I am personally acquainted with the mining claim(s). The work and improvements were made by and at the expense of the owner(s) of said claim(s). Said contiguous group of claims, listed on this document, are situated in the

Co	PT	per Basi	(optional) Mining District;	Yarapai		, Arizona.	
	Line No.	AMC NUMBER	CLAIM/SITE NAME	COUNTY RECORDER DATA (If available)	TWP	RNG	SEC
	1	410307	Finch#3		13N	3W	8
	2	410308	Finch#4		13N:	3W	8
	3	407672	Finch #5		13N	3W	8
4	4	407673	Finchtb		13N	3W	8
ł	5	410309	Finchty		13N	3W	8
6	6	40310	Finch #8		13N	3W	8

Form: MCF108 Revised July 2014 Page 1 of 2 AUG 2 7 2015 Reference

# AFFIDAVIT OF PERFORMANCE ANNUAL WORK - page 2

1

BLM Date Stamp	PHOENIX, ARIZONA	2015 AUG 26 P 1: 2	
----------------------	------------------	--------------------	--

7		Finch #9	13	, N	3W	8
8	410312		13	N	3W	18
		Jack Rabb; t	3.		31	18
10	407665	Apache	13.	$\mathcal{N}$	3N	18

6. That between the dates starting at 12 o'clock noon on September 1, 20/4/2 and ending at 12 o'clock noon on September 1, 20/4/2 at least  $\frac{4}{10}$  dollars worth of work and improvements were done and performed upon said claim(s) or upon one or more of a contiguous group of claims for the benefit of all, wholly or partly outside of a contiguous group of claims for the benefit of all, not including the location work.

7. That the following persons were employed to perform the work and improvements described herein:

A-tachment X See 8. That the work and improvements performed were: 9. Dated Signature SUBSCRIBED AND SW before me, a Notary Public, this By: OFFICIAL SEAL **Notary Public** JOANN JORDAN Notary Public - State of Arizona YAVAPAI COUNTY My Commission Expires Comm. Expires Feb. 7, 2018 No. of Claims: 00 x \$10 =**Bureau of Land Management** Check No.: Arizona State Office www.blm.gov/az Receipt No.: 3 For BLM Use Only

Form: MCF108 Revised July 2014 Page 2 of 2

This form is available from the Arizona Geological Survey and may be reproduced.

× Upper Finch, Jack Rabbit, & Apache Road was getting very bad. We filled Trenchs with rock and gravel. silled in Brush was very over grown. We chopped and tossed all the brush. Didextensive Sampling & testing on this set of Claims consontrating on a Large part on the Eastside. I am trying to replace and Map entire set of Claims. People who performed the work & improvements Pamela Martinez, Edward Martinez, Dominik Martinez, Doris Colby, Edwin Colby, Bernice Heck, Albert Heck, Jessica Sikes, Jared Sikes, Shawn Holcomb, Donald Holcomb JR., Lorraine Shaw, Jerry M. Cown, Yara McCown, Nichole Kimberly, Ashlei Larman, Jermiah Larman

### United States Department of the Interior Bureau of Land Management LANDS/RECREATION & PLANNING ONE N CENTRAL AVE PHOENIX, AZ 85004 -2203 Phone: 602-417-9200

Receipt

No:

3377340

Transaction #: 3475584 Date of Transaction: 08/26/2015

**CUSTOMER:** 

PAMELA MARTINEZ 1718 S MAGNOLIA AVE TUCSON,AZ 85711-5844 US

LINE #	QTY	DESCRIPTION	REMARKS	UNIT PRICE	TOTAL	
1	1.00	LOCATABLE MINERALS / MINING CLAIMS- NOT NEW-UNADJUD,ONE AUTH NO. ONLY / MINING CLAIM MONEY RECEIVED <b>CASES:</b> AMC410307/\$100.00	2016 WAIV & 2015 POL (10)	- n/a -	100.00	
	TOTAL: \$100.00					

		PAYMENT INFORMATION		
1	AMOUNT:	100.00	POSTMARKED:	N/A
	TYPE:	CASH	RECEIVED:	08/26/2015
		MARTINEZ, PAMELA 1718 S MAGNOLIA AVE TUCSON AZ 85711-5844 US		

#### REMARKS

This receipt was generated by the automated BLM Collections and Billing System and is a paper representation of a portion of the official electronic record contained therein.

	NI	ERE	ΞŃ
P	AUG	2 7 2015	
BY:_		Rom	IJ

When Recorded Return Documero: <u>Hame la F. Martin e.z</u> <u>Go Doris Colby</u> <u>RO. Box 495</u> <u>WinKelman, Az. 85192</u> Check here is this is a change of address. Telephone: E-mail address:	2016-0041335 08/22/2016 11 Leslie M. Hoff OFFICIAL RECORDS OF YAVAPAI COUNTY \$15.00 PAMELA MARTINEZ 4071665 40305
E-mail address:	

AFFIDAVIT OF PERFORMANCE OF ANNUAL WORK 1. State of Arizona, County of <u>Yava Pai</u> ss: 2. I (Name) <u>Pamela</u> F. <u>Martinez</u>	BLM Date Stamp		PHOENIX.	2016 AUG 23	BLM AZ STAT
3. Reside at (Address) 1718 S. Magnalia			ARIZO	D	ATE OFFI
city Tucson County Pima			MA	: 02	TICE
State AZZip 85711 being duly sworn, depose and say that I am	a citizen of the	e United	States	. more	than

eighteen years of age, and that all of the facts set forth in this affidavit, subject to the provisions and penalties of 18 U.S.C. 1001 pertaining to the filing of false, fictitious, or fraudulent statements with the United States, are true and correct according to the best of my knowledge, information and belief. 4. Owner's name and address (If not shown in Items 1-3 above).

5. That I am personally acquainted with the mining claim(s). The work and improvements were made by and at the expense of the owner(s) of said claim(s). Said contiguous group of claims, listed on this document, are situated in the

Copp	per Basin	_ (optional) Mining District; _	Yavapai	County,	Arizona.	
Lir No		CLAIM/SITE NAME	COUNTY RECORDER DATA (If available)	TWP	RNG	SEC
1	410307	Finch #3		13N	3W	8
2	410308	Finch#4		13N	3W	8
3	407672	Finch# 5		13N	·3W	8
4	407673	Finch#6		13N	3W	8
5	410309	Finch # 7		13N	3W	8
6	4/10310	Finch#8		13N	3W	8

Form: MCF108 Revised July 2014 Page 1 of 2 7

8

9

10

	BLM Date Stamp		HOENIX, ARIZONA	AUG 2	RECEIVED
107674 Finch #9		13N	3W	8	1
10312 Javeling		13N	3W	18	1
10311 Jack Rabbit		13N	3W	18	
107665 Apache		13N	3W	18	]

6. That between the dates starting at 12 o'clock noon on September 1,  $20 \underbrace{15}_{5}$  and ending at 12 o'clock noon on September 1,  $20 \underbrace{16}_{5}$  at least  $\underbrace{1, 000}_{5}$  at least  $\underbrace{1, 000}_{5}$  dollars worth of work and improvements were done and performed upon said claim(s) or upon one or more of a contiguous group of claims for the benefit of all, wholly or partly outside of a contiguous group of claims for the benefit of all, not including the location work.

7. That the following persons were employed to perform the work and improvements described herein: PamMartinez, Dominik Martinez, Chrismartinez, Jerry McCawn, Edward by, Doris Colby Donald Holcomb, Lorraine Shaw, Jeremiah Larman, Mary Larman, Edward Machinez

8. That the work and improvements performed were: Did read work consisting of filling in crevisis with rock edir

Lopped and tassed branches of Mullein & pulled as requested rown brust Seed by Fores Ch<u>emistry</u> SO AN An 1 1 ŧ.

SUBSCRIBED AND SWORN TO before me, a Notary Public, this 22nd day of <u>Alamat</u> 202016 By: <u>AMUA</u> F. <u>MAVHINES</u> Notary Public <u>DV AUG</u> <u>DV AUG</u> My Commission Expires <u>D</u> 772018 No. of Claims: <u>(C) x \$10 = [CC, CC</u>	s. Dated. 0.00 5. Signature: 4 amelo	V Carling
By: <u>AMULA</u> F. <u>MUVINUS</u> Notary Public <u>DUUL</u> <u>DV</u> <u>MUS</u> My Commission Expires <u>D</u> <u>17</u> <u>2018</u> No. of Claims: <u>V</u> x \$10 = 700, 00	SUBSCRIBED AND SWORN TO before me, a Notary	Public, this 22nd say of ALAMAT 20,2016
My Commission Expires $\frac{9}{7}$ $\frac{7}{2018}$ $\frac{9}{11}$ $\frac{7}{2018}$ $\frac{100}{110}$ $\frac{100}{110}$ $\frac{100}{100}$ $\frac$	By: Jamela F Martine	3
My Commission Expires $\frac{1}{2018}$ $\frac{1}{7018}$ $\frac{1}{7018}$ $\frac{1}{7018}$ $\frac{1}{7018}$ $\frac{1}{7000}$ $\frac{1}{7000}$ $\frac{1}{7000}$ $\frac{1}{7000}$ $\frac{1}{7000}$ $\frac{1}{7000}$ $\frac{1}{70000}$ $\frac{1}{70000}$ $\frac{1}{700000000}$ $\frac{1}{700000000000000000000000000000000000$	Notary Public DUUV	CFFICIAL SEAL
No. of Claims: $10 \times 10^{-100, 000}$	My Commission Expires	YAVAPAL COLINITY
Bureau of Land Management       Check No.:       C       Init.       State         Arizona State Office       www.blm.gov/az       Receipt No.:       State       State         Www.blm.gov/az       For BLM Use Only       For BLM Use Only       State       State		No. of Claims: $\ \ \ \ \ \ \ \ \ \ \ \ \ \ \ \ \ \ \ $

Form: MCF108 Revised July 2014 Page 2 of 2

This form is available from the Arizona Geological Survey and may be reproduced.

United States Department of the Interior Bureau of Land Management DIV OF LANDS, MINRLS & ENERGY ONE N CENTRAL AVE PHOENIX, AZ 85004 -4427 Phone: 602-417-9200

Receipt

No:

3638418

Transaction #: 3742321 Date of Transaction: 08/23/2016

**CUSTOMER:** 

PAMELA MARTINEZ 1718 S MAGNOLIA AVE TUCSON,AZ 85711-5844 US

LINE #	QTY	DESCRIPTION	REMARKS	UNIT PRICE	TOTAL	
1	1.00	LOCATABLE MINERALS / MINING CLAIMS- NOT NEW-UNADJUD,ONE AUTH NO. ONLY / MINING CLAIM MONEY RECEIVED CASES: AMC410307/\$100.00	2016 POL &2017 WAIV (10)	- n/a -	100.00	
	TOTAL: \$100.00					

PAYMENT INFORMATION					
NOTE: It	NOTE: Items will appear on credit card statement as "Bureau of Land Mgmt CO".				
1	AMOUNT:	100.00	POSTMARKED: N/A		
	TYPE:	CREDIT CARD	RECEIVED: 08/23/2016		
	NAME:	MARTINEZ, PAMELA 1718 S MAGNOLIA AVE TUCSON AZ 85711-5844 US			
	CARD NO:	XXXXXXXXXXX9917	AUTH CODE: 030217		
	NAME ON CARD:	PAMELA F MARTINEZ			
	EXPIRES: 01/2019				
	SIGNATURE:				

REMARKS

This receipt was generated by the automated BLM Collections and Billing System and is a paper representation of a portion of the official electronic record contained therein.

3 2 4 2016

http://ilmnirm0ap301/cgibin/cbsp/zorder

When Recorded Return Docum o: Nonald E, Howomb Jr, P.O. Box 495 Din Kelman Az 85192	2016-0041346 ADL 08/22/2016 11 26 AM Page: 1 of 2 Leslie M. Hof OFFICIAL RECOLLED F YAVAPAI COUNTY \$15.00 DORIS COLBY 407665
Check here is this is a change of address. Telephone:	410305
E-mail address:	

AFFIDAVIT OF PERFORMANCE OF ANNUAL WORK	[			
1. State of Arizona, County of <u>Vava pai</u> ss: 2. I (Name) <u>Don ald E. Holcomb Tr</u> 3. Reside at (Address) <u>4244 No pal</u> <u>DuddLe ville Az. P.D. Box 495</u> City <u>WinKelman</u> <u>-</u> County <u>pihal</u>	BLM Date Stamp	PHOENIX. ARIZON	2016 AUG 23 P 1: 1	BLM AZ STATE OFFI
State <u>AZZip</u> <u>83192</u> being duly sworn, depose and say that I am a eighteen years of age, and that all of the facts set forth in this affidavit, subj U.S.C. 1001 pertaining to the filing of false, fictitious, or fraudulent statement correct according to the best of my knowledge, information and belief. 4. Owner's name and address (If not shown in Items 1-3 above).	a citizen of the United ect to the provisions an nts with the United Sta	➢ States, nd pena tes, are	The second secon	han f 18 nd

5. That I am personally acquainted with the mining claim(s). The work and improvements were made by and at the expense of the owner(s) of said claim(s). Said contiguous group of claims, listed on this document, are situated in the

Line No.	AMC NUMBER	CLAIM/SITE NAME	COUNTY RECORDER DATA (If available)	TWP	RNG	SEC
1	407686	Rose		13N	3W	17
2	407679	StymoTh		13N	3W	8
3	407680	Plymouth #2		13N	3W	8
4.	407681	Ply moth #3		13N	3W	8
5	407682	Plymouth 4		13N	3W	8
6	40768	Plymouth #5	1	IRN	ZW	e e

Form: MCF108 Revised July 2014 Page 1 of 2

#### AFFIDAVIT OF PERFORMANCE ANNUAL WORK - page 2

· .						
•		•	BLM Date Stamp			MIL AIR 23
		÷.			ARIZONA	
7	407689 Plymouth 6		····	13 N	3W	8
8	407685 Plymouthy		•	13N	3W	8
9.	407671 Finch			13N	3W	8
10	410306 Finch #2		-	13N	30	8

6. That between the dates starting at 12 o'clock noon on September 1, 20  $\underline{/5}$  and ending at 12 o'clock noon on September 1, 20  $\underline{/6}$  at least  $\underline{/ 000}$  dollars worth of work and improvements were done and performed upon said claim(s) or upon one or more of a contiguous group of claims for the benefit of all, wholly or partly outside of a contiguous group of claims for the benefit of all, not including the location work.

7. That the following persons were employed to perform the work and improvements described herein: Denald HolComb Edwind Poris Colby, Mary Larman, Jeremish Larman, Pam MonTinezedwardm. Dominik Mantinez, Chris Montinez, Jerry McCoww, Lornsine Shaw.

in crevisis with rocke dirt 8. That the work and improvements performed were: Dic consis of filling ina 'seed rownbrus 9. Dated 20 day of SUBSCRIBED AND SWORN TO before me, a Notary OM Notary Public OFFICIAL SEAL BROOKE M. SHAFFER My Commission Expires of Arizona Notary Public - St N.00 28.201 No. of Claims: **Bureau of Land Management** Init Check No .: Arizona State Office www.blm.gov/az Receipt No.: For BLM Use Only

Form: MCF108
<b>Revised July 2014</b>
Page 2 of 2

This form is available from the Arizona Geological Survey and may be reproduced.

## United States Department of the Interior Bureau of Land Management DIV OF LANDS, MINRLS & ENERGY ONE N CENTRAL AVE PHOENIX, AZ 85004 -4427 Phone: 602-417-9200

Receipt

No:

3638492

Transaction #: 3742397 Date of Transaction: 08/23/2016

**CUSTOMER:** 

DONALD HOLCOMB PO BOX 495 WINKELMAN,AZ 85192-0011 US


LINE #	QIY	DESCRIPTION	REMARKS	UNIT PRICE	TOTAL
1	1.00	UCANTE V Z MATATINIC + CT ATM MICANTE V REC'ETVED.	2016 POL &2017 WAIV (10)	- n/a -	100.00
			ΤΟΤΑ	AL:	\$100.00

PAYMENT INFORMATION				
1	AMOUNT:	100.00	POSTMARKED:	N/A
	TYPE:	CASH	RECEIVED:	08/23/2016
	11 1	HOLCOMB, DONALD PO BOX 495 WINKELMAN AZ 85192-0011 US		

#### REMARKS

This receipt was generated by the automated BLM Collections and Billing System and is a paper representation of a portion of the official electronic record contained therein.

When Recorded Return Docur				
Mary Nora Haan Larman				
Doris Hagan Colhy				
P.O. Box 495				
WinKelman, AZ. 85-192				
Check here is this is a change of address.				
Telephone:				
E-mail address:				



AFFIDAVIT OF PERFORMANCE OF ANNUAL WORK OD 2016 PHOENIX, ARIZON 5 1. State of Arizona, County of SS: BLM D AUG 2. I (Name) Date 0 erman a Stamp 3. Reside at (Address) lle City k lei Dr County State X Zip 76227 being duly sworn, depose and say that I am a citizen of the United States, more than

eighteen years of age, and that all of the facts set forth in this affidavit, subject to the provisions and penalties of 18 U.S.C. 1001 pertaining to the filing of false, fictitious, or fraudulent statements with the United States, are true and correct according to the best of my knowledge, information and belief. 4. Owner's name and address (If not shown in Items 1-3 above).

5. That I am personally acquainted with the mining claim(s). The work and improvements were made by and at the expense of the owner(s) of said claim(s). Said contiguous group of claims, listed on this document, are situated in the

<u>-opper Basi</u> (optional) Mining District; <u>Vavapa</u> County, Arizona.						
Line No.	AMC NUMBER	CLAIM/SITE NAME	COUNTY RECORDER DATA (If available)	TWP	RNG	SEC
1	353276	Chippewa	3724147	13N	34	17-18
2	353275	SIOUX	3724148	13 N	3W	17-18
3	407667	Buck		13N	3W	17
4	407668	Butte		13N	34	17
5	407669	Charcokee		13 N	3W	18
6	107677	Hopi		13 N	34	17

Form: MCF108 Revised July 2014 Page 1 of 2

#### AFFIDAVIT OF PERFORMANCE____NNUAL WORK - page 2

7

8

9

10

40

	· .					
	•			На	2016	
	,	BLM Date Stamp		PHOENIX, ARIZON	AUG 23	0 7 7
				ARIZO		IVEN
		·				
7678 Navajo			13N	3W	18	
7666 BlackFoot			13N	3W	18	
7676 Flour Golds			13 N	3 W	18	
0305 Doe			13 N	3W	17-18	

6. That between the dates starting at 12 o'clock noon on September 1, 20 <u>15</u> and ending at 12 o'clock noon on September 1, 20 <u>16</u> at least \$ <u>1000</u> dollars worth of work and improvements were done and performed upon said claim(s) or upon one or more of a contiguous group of claims for the benefit of all, wholly or partly outside of a contiguous group of claims for the benefit of all, not including the location work.

7. That the following persons were employed to perform	n the work and improvements described herein: Mary Larman				
JONAID HOICOME, Edwing Doris COIBE, PE	M Martinez, Dominin Maninez, Chris Martine, 11) d Terem; 26 Larman, Edward Martinez				
	ilroad work consisting of fillin cravisis with roc				
o. That the work and improvements periorned were.					
& dirit. Lopped & tassed branches on	ver grownbrush. Gut off seed parts of / Juller				
Epulled as requested by Forest Service. Co					
9. Dated: fall-30/6Signature: paris f	agan Colley P.O.A. MENY Hagan				
SUBSCRIBED AND SWORN TO before me, a Notary	Public, this $\frac{12}{10}$ day of $\frac{AU4}{20}$				
By: DORIS Hagan Calby PDA For Mary Hagan Larman					
Notary Public Mart					
My Commission Expires	OFFICIAL SEAL BROOKE M SHAFFER				
	Notary Public . State of Arizona				
	No. of Claimer My Comm. Express Aug. 28, 2018				
Bureau of Land Management Arizona State Office	Cheek No:: Init				
www.bim.gov/az	Receipt No.: <u>363844</u> 7				
	For BLM Use Only				

Form: MCF108 Revised July 2014 Page 2 of 2

This form is available from the Arizona Geological Survey and may be reproduced.

This document was prepared by: Mary Larman 310 Kruger Road Krugerville, Texas 76227

Return To: Mary Larman 310 Kruger Road Krugerville, Texas 76227

## **POWER OF ATTORNEY**

#### OF

## Mary Larman

NOTICE: THE POWERS GRANTED BY THIS DOCUMENT ARE BROAD AND SWEEPING. THEY ARE EXPLAINED IN THE POWER OF ATTORNEY ACT, CHAPTER XII, TEXAS PROBATE CODE. IF YOU HAVE ANY QUESTIONS ABOUT THESE POWERS, OBTAIN COMPETENT LEGAL ADVICE. THIS DOCUMENT DOES NOT AUTHORIZE ANYONE TO MAKE MEDICAL AND OTHER HEALTH-CARE DECISIONS FOR YOU. YOU MAY REVOKE THIS POWER OF ATTORNEY IF YOU LATER WISH TO DO SO.

<u>ा</u> _____ HOENIX, ARIZONA AZ STATE OFFICE AUG 23 PI: 17

DOC#514273021

## I. PRINCIPAL AND ATTORNEY-IN-FACT

I, Mary Larman, who reside at 310 Kruger Road, Krugerville, Texas 76227, appoint the following person to serve as my attorney-in-fact, to act for me in any lawful way with respect to the subjects indicated below:

Doris Colby Dudleyville, Arizona

### II. EFFECTIVE TIME

This power of attorney is effective immediately and will continue to be effective until my death or until I become disabled or incapacitated. My disability or incapacity will be determined by my physician (or a physician chosen by my attorney-in-fact if I do not have a physician or if my physician is unavailable) and set forth in a written certification.

Pursuant to the Health Insurance Portability and Accountability Act of 1996 ("HIPAA") and all other applicable state and federal laws, and exclusively for the purpose of making a determination of my incapacitation or incapability of managing my financial affairs and obtaining an affidavit of such incapacitation by a physician, I authorize any health care provider to disclose to the person named herein as my "attorney-in-fact" any pertinent individually identifiable health information sufficient to determine whether I am mentally or physically capable of managing my financial affairs. In exercising such authority, my attorney-in-fact constitutes my "personal representative" as defined by HIPAA.

# III. POWERS OF ATTORNEY-IN-FACT

To the extent permitted by law, my attorney-in-fact may act in my name, place, and stead in any way that I myself could with respect to the following matters:

# YOUR ATTORNEY-IN-FACT SHALL BE AUTHORIZED TO ENGAGE ONLY IN THOSE ACTIVITIES THAT ARE INITIALED.

PHOENIX, ARIZONA

ZOIP VICE 33 D 1: 1 J

BLM AZ STATE OFFICE

2



# BUSINESS OPERATION TRANSACTIONS:

- Buy, sell, expand, reduce, or terminate a business interest, including but not limited to shares in a corporation, membership interests in a limited liability company, and partnership interests in a general, limited, or limited liability partnership.
- Manage and operate any business or business interest that I now have or later acquire, including but not limited to the authority to:
  - Enter into, amend, enforce, and terminate any business contract.
  - Disburse, receive, and demand money in the operation of the business.
  - Merge, reorganize, or sell a business or part of a business.
  - Determine the location, nature, and method of operating the business.
  - Hire and discharge employees and agents.
- If an agent is permitted by law to act for a principal, and subject to the terms of any partnership or operating agreement, perform any duty and exercise any right, power, or privilege that I have under a partnership or operating agreement, to enforce the terms of a partnership or operating agreement, and to defend, arbitrate, and settle any legal proceeding to which I am a party because of membership in a partnership or limited liability company.
- Exercise a right, power, or privilege that I have as the holder of a bond, share, or instrument of similar character and to defend, arbitrate, and settle any legal proceeding to which I am a party because of any bond, share, or similar instrument.
- Exercise all powers with respect to business operation transactions that I could if present and under no disability.

My attorney-in-fact is empowered to take all further action, including the payment of expenditures and the preparation and execution of all documents, as my attorney-in-fact deems necessary or appropriate to fully effectuate the purposes of the foregoing matters.

SOL6 AUG 23 P 1: 16

BLM AZ STATE OFFICE

## IV. GENERAL PROVISIONS

- <u>Reliance By Third Parties.</u> I hereby agree that any third party receiving a duly executed copy of this document may rely on and act under it. Revocation or termination of this power of attorney will be ineffective as to a third party unless and until that third party receives actual notice or knowledge of the revocation or termination. For myself and for my heirs, executors, legal representatives, devisees, and assigns, I hereby agree to indemnify and hold harmless any third party from any and all claims because of good faith reliance on this instrument.
- Severability. If any provision in this power of attorney is found to be invalid or unenforceable, this invalidity or unenforceability will not affect the other provisions of this document, and the other provisions will be given effect without the invalid or unenforceable provision.
- 3) <u>Revocation of Prior Powers of Attorney</u>. I revoke all durable powers of attorney naming me as principal executed prior to this document, specifically excluding any health care powers of attorney and advance health care directives.
- 4) <u>Revocation.</u> I may revoke this power of attorney at any time.
- 5) <u>Duty to Inform and Account.</u> My attorney-in-fact shall timely inform me of any actions taken pursuant to this power of attorney. Failure of my attorney-in-fact to inform timely, as to third parties, shall not invalidate any action of the attorney-in-fact. My attorney-in-fact shall provide an accounting for all funds handled and all acts performed as my attorney-in-fact, but only upon my request or the request of a personal representative or a fiduciary acting on my behalf. Any requirement of my attorney-in-fact to file inventories and accounts with the county clerk or with the court is specifically waived.
- 6) <u>Compensation and Reimbursement.</u> My attorney-in-fact is entitled to reasonable compensation for services provided on my behalf pursuant to this power of attorney. My attorney-in-fact will be reimbursed for all reasonable expenses incurred relating to his or her responsibilities under this power of attorney.

SOIN ANG 23 P 1: 16

- 7) <u>No Personal Benefit.</u> Except as specifically provided in this document, my attorney-in-fact may not personally benefit from any transaction engaged in or on my behalf, or use my assets to discharge any of his or her own legal obligations, excluding me and those I am legally obligated to support.
- 8) <u>Liability of Attorney-in-Fact.</u> All persons or entities that in good faith endeavor to carry out the provisions of this power of attorney will not be liable to me, my estate, or my heirs for any damages or claims arising because of their actions or inactions based on this power of attorney. My estate will indemnify and hold them harmless. A successor attorney-infact will not be liable for the acts of a prior attorney-in-fact.
- 9) <u>Copies.</u> A copy of this power of attorney shall be effective as an original for all purposes.

IN WITNESS WHEREOF, the undersigned has executed this power of attorney on the date set forth below.

Date: 7 Aug 2015 Mary Zar Signature of Mary Larman

BLM AZ STATE OFFICE 2016 AUG 23 P 1: 14 2HOENIX, ARIZONA

THE ATTORNEY-IN-FACT OR AGENT, BY ACCEPTING OR ACTING UNDER THE APPOINTMENT, ASSUMES THE FIDUCIARY AND OTHER LEGAL RESPONSIBILITIES OF AN AGENT.


## ACKNOWLEDGMENT OF NOTARY PUBLIC

State of Texas enton County of

On this 77 day of 4445, 20/5, before me, the undersigned Notary Public, personally appeared Mary Larman, personally known to me (or proved to me on the basis of satisfactory evidence) to be the individual who signed the foregoing power of attorney and acknowledged to me that he or she executed the same in his or her authorized capacity, and that by such signature, the person executed the instrument.

Witness my hand and seal.

Signature of Notary Public:



RECEIVED LM AZ STATE OFFICE 2016 AUG 23 P 1: 11 2HOENIX. ARIZONA

#### United States Department of the Interior Bureau of Land Management DIV OF LANDS, MINRLS & ENERGY ONE N CENTRAL AVE PHOENIX, AZ 85004 -4427 Phone: 602-417-9200

Receipt

No:

3638447

Transaction #: 3742347 Date of Transaction: 08/23/2016

CUSTOMER:

MARY LARMAN 310 KRUGER RD KRUGERVILLE,TX 76227-9534 US

LINE #	QTY	DESCRIPTION	REMARKS	UNIT PRICE	TOTAL
1	1.00		2016 POL & 2017 WAIV (10)	- n/a -	100.00
TOTAL: \$100.0					

		PAYMENT INFORMATION		
1	AMOUNT:	100.00	POSTMARKED:	N/A
	TYPE:	CASH	RECEIVED:	08/23/2016
		LARMAN, MARY 310 KRUGER RD KRUGERVILLE TX 76227-9534 US		

#### REMARKS

This receipt was generated by the automated BLM Collections and Billing System and is a paper representation of a portion of the official electronic record contained therein.

MAINTENANCE FEE WAIVER CERTIFICATION SEE INSTRUCTIONS ON PAGE 2	OMB NO. 1004-0114 Expires: October 31, 2016
In 3830-2 (cober 2013) UNITY TES DEPARTMENT 3 INTERIOR BUREAU OF LAND MANAGEMENT 362	FORMAPPROVED

This small miner waiver is filed for the assessment year beginning on September 1, 2016 and ending on September 1, 2016. The undersigned and all related parties owned ten or fewer mining claims, mill, or tunnel sites located and maintained on Federal lands in the United States of America on September 1, 2016 The undersigned have performed the assessment work required by law for each mining claim listed prior to filing this waiver and understand that by filing this form,

The undersigned have performed the assessment work required by law for each mining claim listed prior to filing this waiver and understand that by filing this form, the undersigned must file an affidavit of assessment work with the Bureau of Land Management (BLM) by the December 30th following the filing of this waiver. The undersigned understand that if the assessment work obligation has not yet come due under 30 U.S.C. 28 (for those claims in their first assessment year only), a notice of intent to hold reciting this condition must be recorded by the December 30th following the filing of this waiver.

The undersigned understand that mill and tunnel sites may also be listed on this waiver and be waived from payment of the maintenance fee, and that a notice of intent to hold for these sites is required to be filed with the BLM by the December 30th following the filing of this waiver.

The undersigned understand and acknowledge that pursuant to 43 U.S.C. 1212 and 18 U.S.C. 1001, the filing or recording of a false, fictitious, or fraudulent document with the BLM may result in a fine of up to \$250,000, a prison term not to exceed five years, or both.

The mining claims, mill or tunnel sites for which this waiver from payment of the maintenance fees is requested are:

CLAIM OR SITE NAME			BLM RECORDATION SERIAL NUMBER			
Rose			407680	2	V	
PINMOUTH			40767	7		
Plymouth#2			407680	2		
PIVMOUTH#3			407681			
Plymouth # 4			402682			
Plymouth #5			40768=	3		
PIX MOUTH FG			407684	/		
PIV mouth #7			40768:	)		
FINCH			40767	1		
O. FINCH #2			410.30	6		
he owner(s) (claimants) of the above mining claims and sites a	<b>IE:</b> .		7			
			XUL	)		
Donald F. Holcomb J	P		XX			
(Owner's Name - Please Print)		1. 1. 1/2	(Owner's S	ignature)	CAR	
1.0 BOX 493		WINER	man	<u>HE</u>	27100	
(Owner's Mailing Address)	-	))	City)	(State)	(Zip Code)	
(Owner's Name - Please Print)	(Owner's Name - Please Print)		(Owner's Signature)			
(Owner's Mailing Address)		(	City)	(State)	(Zip Code)	
(Owner's Name - Please Print)	ale.		(Owner's S	Signature)		
(Owner's Mailing Address)	ANDZIAK	) SHOEMIX V	City)	(State)	(Zip Code)	
		······································	a ana wa ata ana wa ana ma ana ata dor da ata ban di	64 65 65 65 75 66 64 64 64 65 65		
N 2 - 2	01:1 d	SOID AUG 23			and the same of th	
(Owner's Name - Please Print)	IF OFFICE	ALS ZA MUR	(Owner's	Signature)		
	AED	ATS ZA MJ8	(City)	(State)	(Zip Code)	
(Owner's Mailing Address)	an a		Particular in the second se	The subscription of the su		
(Continued on page 2)			SEP 7	2016	NL	
			BY: K	2	RS	

1 Minuta Diana Tila Data	-	an a			. *
(Owner's Name - Please Print)		•	(Owner	's Signature)	
(Owner's Mailing Address)		(0	lity)	(State)	(Zip Code)
			*****		
(Owner's Name - Please Print)			(Owner	's Signature)	
(Owner's Mailing Address)		(C	ity)	(State)	(Zip Code)
			******	· · · · · · · · · · · · · · · · · · ·	********
(Owner's Name - Please Print)	n an		(Owner'	s Signature)	
(Owner's Mailing Address)		(Ci	ty)	(State)	(Zip Code)
(Owner's Name - Please Print)			·····		
(Dun - 2 M - 3) - A 11	. · ·		(Owner a	signature)	. *
(Owner's Mailing Address)		(Ci	y)	(State)	(Zip Code)

false, fictitious or fraudulent statements or representations as to any matter within its jurisdiction. lly to make to any department or agency of the United States any

#### INSTRUCTIONS

This certification is made under the provisions of 43 U.S.C. § 1744 and 30 U.S.C. §28-28k and the regulations thereunder (43 CFR Part 3830).

The claiment(s) must fill in the dates in paragraph 1 for the beginning and ending of the assessment year for which this waiver is sought. The claimant(s) must fill in the date in paragraph 2 for the beginning of the assessment year for which this waiver is sought.

All claim and site names and BLM serial numbers must be listed for the mining claims, mill sites, and tunnel sites for which the waiver is sought. All owners of the mining claims, mill sites, and tunnel sites and their addresses must be given.

This waiver form must be signed by all the claimants or their designated agent, in original form. If an agent is designated, a notarized designation of agent, signed by all of the claimants with proper address given, must be submitted with this waiver.

This form must be filed no later than September 1st for the upcoming assessment year in the BLM State Office where the mining claims or sites are recorded, or the waiver cannot be granted by the BLM. (Example: To obtain a waiver for the assessment year 2012, which begins on September 1, 2011, you must qualify for and file for a waiver no later than September 1, 2011, in the proper BLM State Office.) For all mining claims which require assessment work, you must record an affidavit of labor on or before the December 30th immediately following the

filing of this waiver. For all other mining claims or sites waived, you must record a notice of intent to hold on or before the December 30th immediately

Mill and tunnel sites may also be listed on this waiver and be waived from payment of the maintenance fee. A notice of intent to hold for these sites is required to be filed by the December 30th following the filing of this waiver.

ANOZINA 'XINJOHC' BLM AZ STATE OFFICE

UNITED	TES
DEPARTMENT O	E INTERIOR

om	383	0-2	
Octo			

# BUREAU OF LAND MANAGEMENT 3:

FORM APPROVED OMB NO. 1004-0114 Expires: October 31, 2016 407665 410305

## SEE INSTRUCTIONS ON PAGE 2

This small miner waiver is filed for the assessment year beginning on September 1,  $\frac{2D}{6}$  and ending on September 1,  $\frac{2D}{76}$ .  $\cancel{7}$  M The undersigned and all related parties owned ten or fewer mining claims, mill, or tunnel sites located and maintained on Federal lands in the United States of America on September 1,  $\frac{2D}{40}$ .

The undersigned have performed the assessment work required by law for each mining claim listed prior to filing this waiver and understand that by filing this form, the undersigned must file an affidavit of assessment work with the Bureau of Land Management (BLM) by the December 30th following the filing of this waiver. The undersigned understand that if the assessment work obligation has not yet come due under 30 U.S.C. 28 (for those claims in their first assessment year only), a notice of intent to hold reciting this condition must be recorded by the December 30th following the filing of this waiver.

350

a notice of intent to hold reciting this condition must be recorded by the December Join billowing the hing of this waiver. The undersigned understand that mill and tunnel sites may also be listed on this waiver and be waived from payment of the maintenance fee, and that a notice of intent to hold for these sites is required to be filed with the BLM by the December 30th following the filing of this waiver.

intent to hold for mess sites is required to be med with the DLAN by the December Join Uniowing the initial of and with the SLAN by the filing of a false, fictitious, or fraudulent The undersigned understand and acknowledge that pursuant to 43 U.S.C. 1212 and 18 U.S.C. 1001, the filing or recording of a false, fictitious, or fraudulent document with the BLM may result in a fine of up to \$250,000, a prison term not to exceed five years, or both.

The mining claims, mill or tunnel sites for which this waiver from payment of the maintenance fees is requested are:

CLAIM OR SITE NAME	BLM RECORDATION SERIAL NUMBER
Engl #3	410307
FINCH	410308
- Finch 4	407672
Finch # 5	407673
Finch #7	410309
Frah #8	410310
Ench #9	407674
have ling	410312
. Lack Rabbit	410311
10. Apache	407665

The owner(s) (claimants) of the above mining claims and sites are:

Pamela F. Martinez (Owner's Name - Please Print) 20, Bar 495 Winkelman Az	Pamela 7 Owner 85192	Mastina r's Signature)	7
(Owner's Mailing Address)	(City)	(State)	(Zip Code)
(Owner's Name - Please Print)	(Owne	er's Signature)	
(Owner's Name - Please Print) (Owner's Mailing Address)	(Owne (City)	er's Signature) (State)	(Zip Code)

(Owner's Mailing Address)	PHOENIX, ARIZONA	(City)	(State) (Zip Code)
(Owner's Name - Please Print)	3019 VICE 53 15 1:05	(Owner's Signatu	re)
(Owner's Mailing Address)	RECEIVED RECEIVED	(City)	(State) (Zip Code

(Continued on nave 2)

(Owner's Name - Please Print)				
( LIGRA - LINK)		(0	Owner's Signature)	
(Owner's Mailing Address)		(City)	(State)	(Zip Code)
		建合化 经 第 第 日 合 當 良 武 臣 在 我 是 史 史 圣 王 圣	die inn die sie am inn die die jaat die die die die inn ien van die p	
(Owner's Name - Please Print)		(0	wner's Signature)	
(Owner's Mailing Address)				
		(City)	(State)	(Zip Code)
(Dunna 1) 27	- 			
(Owner's Name - Please Print)		(01	wner's Signature)	
(Owner's Mailing Address)		(City)	(State)	
		*****	(State)	(Zip Code)
(Owner's Name - Please Print)		(Qu	vner's Signature)	* . 
		(en	oignamic)	· .
(Owner's Mailing Address)		(City)	(State)	(Zip Code)

bus or fraudulent statements or representations as to any matter within its jurisdiction. te to any department or agency of the United States any

#### INSTRUCTIONS

This certification is made under the provisions of 43 U.S.C. § 1744 and 30 U.S.C. §28-28k and the regulations thereunder (43 CFR Part 3830).

The claimant(s) must fill in the dates in paragraph 1 for the beginning and ending of the assessment year for which this waiver is sought. The claimant(s) must fill in the date in paragraph 2 for the beginning of the assessment year for which this waiver is sought.


All claim and site names and BLM serial numbers must be listed for the mining claims, mill sites, and tunnel sites for which the waiver is sought. All owners of the mining claims, mill sites, and tunnel sites and their addresses must be given. This waiver form must be signed by all the claimants or their designated agent, in original form. If an agent is designated, a notarized designation of

agent, signed by all of the claimants with proper address given, must be submitted with this waiver. This form must be filed no later than September 1st for the upcoming assessment year in the BLM State Office where the mining claims or sites are

recorded, or the waiver cannot be granted by the BLM. (Example: To obtain a waiver for the assessment year 2012, which begins on September 1, 2011, you must qualify for and file for a waiver no later than September 1, 2011, in the proper BLM State Office.) For all mining claims which require assessment work, you must record an affidavit of labor on or before the December 30th immediately following the

filing of this waiver. For all other mining claims or sites waived, you must record a notice of intent to hold on or before the December 30th immediately

Mill and tunnel sites may also be listed on this waiver and be waived from payment of the maintenance fee. A notice of intent to hold for these sites is required to be filed by the December 30th following the filing of this waiver.



Form 3830-2 (October 2013)	ED STATES DEPARTMENT OF THE INTERIOR BUREAU OF LAND MANAGEMENT	353275 407665 410305 FORM APPROVED OMB NO. 1004-0114
	SEE INSTRUCTIONS ON PAGE 2	Expires: October 31, 2016
	er is filed for the assessment year beginning on September 1, 2016 at	and ending on September 1, 21 .

2.	The undersigned and all related parties owned	ten or	fewer mining claims, mi	II, or tunnel sites locate	d and maintained on Federal	lands in the United States
	The undersigned and all related parties owned of America on September 1, $\frac{2016}{16}$	AC.	,, j	,		

3. The undersigned have performed the assessment work required by law for each mining claim listed prior to filing this waiver and understand that by filing this form, the undersigned must file an affidavit of assessment work with the Bureau of Land Management (BLM) by the December 30th following the filing of this waiver.

The undersigned understand that if the assessment work obligation has not vet come due under 30 U.S.C. 28 (for those claims in their first assessment year only), 4. a notice of intent to hold reciting this condition must be recorded by the December 30th following the filing of this waiver.

The undersigned understand that mill and tunnel sites may also be listed on this waiver and be waived from payment of the maintenance fee, and that a notice of 5. intent to hold for these sites is required to be filed with the BLM by the December 30th following the filing of this waiver.

6. The undersigned understand and acknowledge that pursuant to 43 U.S.C. 1212 and 18 U.S.C. 1001, the filing or recording of a false, fictitious, or fraudulent document with the BLM may result in a fine of up to \$250,000, a prison term not to exceed five years, or both.

7. The mining claims, mill or tunnel sites for which this waiver from payment of the maintenance fees is requested are:

CLAIM OR SITE NAME	BLM RECORDATION SERIAL NUMBER
1. Chippewa	353276
2. Sioux	353275 V
3. Buck	407667
4. Butte	407668
5. Chareokee	407669
6. HODE	407677
7. Navajo	407678
8. Black Feet	407666
9. Flour Gold#8	407676
10. Doe	410305

	770303
The owner(s) (claimants) of the above mining claims and sites are: Mary Nora Hagan Larman (Owner's Name - Please Print)	Doris Hagan Calby Pa (Owner's Signature) Pa
310 Kruger Rd. Krugerville Owner's Mailing Address	(City) (State) (Zip Code)
Doris Hagan Colby (Owner's Name) Please Print) P.O. Box 495 Winkerman, Address) 85192	Doine Hagan Calley Winkifman 23. 85192 (City) (State) (Zip Code)
(Owner's Name - Please Print)	(Owner's Signature)
(Owner's Mailing Address) <b>VNOZINA</b> 'XIN3	OHe (City) (State) (Zip Code)
(Owner's Name - Please Print)	9107 (Owner's Signature)

	(Owner's Name - Please Print)		(Owner's Signat	ture)	
	ICE	FID FIATS STATE OFF			
	(Owner's Mailing Address)	RECEIVED	(City)	(State)	(Zip Code)
Continued on page 2)			Concesting 18 18 meteorality 18 200 10		
			SEP 8 2016	NL	
			Viel a Viello	RS	
			RS W	9.8	

(Owner's Name - Please Print)		the appropriate the	(Owner's Signature)	
	,			
(Owner's Mailing Address)		(City)	(State)	(Zip Code
(Owner's Name - Please Print)			(Owner's Signature)	
		a Artista anti-		
(Owner's Mailing Address)		(City)	(State)	(Zip Code
•			· · · ·	<u></u>
(Owner's Name - Please Print)			(Owner's Signature)	
(Owner's Mailing Address)		(City)	(State)	(Zip Code
(Owner's Name - Please Print)			(Owner's Signature)	
(Owner's Mailing Address)	·····	(City)	(State)	(Zip Code

18 U.S.C. 1001 and 43 U.S.C. 1212 make it a crime for any person knowingly and willfully to make to any department or agency of the United States any false, fictitious or fraudulent statements or representations as to any matter within its jurisdiction.

#### INSTRUCTIONS

- 1. This certification is made under the provisions of 43 U.S.C. § 1744 and 30 U.S.C. §28-28k and the regulations thereunder (43 CFR Part 3830).
- 2. The claimant(s) must fill in the dates in paragraph 1 for the beginning and ending of the assessment year for which this waiver is sought.
- 3. The claimant(s) must fill in the date in paragraph 2 for the beginning of the assessment year for which this waiver is sought.
- 4. All claim and site names and BLM serial numbers must be listed for the mining claims, mill sites, and tunnel sites for which the waiver is sought.
- 5. All owners of the mining claims, mill sites, and tunnel sites and their addresses must be given.
- 6. This waiver form must be signed by all the claimants or their designated agent, in original form. If an agent is designated, a notarized designation of agent, signed by all of the claimants with proper address given, must be submitted with this waiver.
- 7. This form must be filed no later than September 1st for the upcoming assessment year in the BLM State Office where the mining claims or sites are recorded, or the waiver cannot be granted by the BLM. (Example: To obtain a waiver for the assessment year 2012, which begins on September 1, 2011, you must qualify for and file for a waiver no later than September 1, 2011, in the proper BLM State Office.)
- 8. For all mining claims which require assessment work, you must record an affidavit of labor on or before the December 30th immediately following the filing of this waiver. For all other mining claims or sites waived, you must record a notice of intent to hold on or before the December 30th immediately following the filing of this waiver.
- 9. Mill and tunnel sites may also be listed on this waiver and be waived from payment of the maintenance fee. A notice of intent to hold for these sites is required to be filed by the December 30th following the filing of this waiver.

	VNORIGIFICIAL USE ONLY XINJOHd
the set of the	d EZ pour
 	JJJJJJJJJJJJJJJJJJJJJJJJJJJJJJJJJJJJJJ

This document was prepared by: Mary Larman 310 Kruger Road Krugerville, Texas 76227

Return To: Mary Larman 310 Kruger Road Krugerville, Texas 76227


. 1

# **POWER OF ATTORNEY**

#### OF

## Mary Larman

NOTICE: THE POWERS GRANTED BY THIS DOCUMENT ARE BROAD AND SWEEPING. THEY ARE EXPLAINED IN THE POWER OF ATTORNEY ACT, CHAPTER XII, TEXAS PROBATE CODE. IF YOU HAVE ANY QUESTIONS ABOUT THESE POWERS, OBTAIN COMPETENT LEGAL ADVICE. THIS DOCUMENT DOES NOT AUTHORIZE ANYONE TO MAKE MEDICAL AND OTHER HEALTH-CARE DECISIONS FOR YOU. YOU MAY REVOKE THIS POWER OF ATTORNEY IF YOU LATER WISH TO DO SO.



DOC#514273021

# I. PRINCIPAL AND ATTORNEY-IN-FACT

I, Mary Larman, who reside at 310 Kruger Road, Krugerville, Texas 76227, appoint the following person to serve as my attorney-in-fact, to act for me in any lawful way with respect to the subjects indicated below:

Doris Colby Dudleyville, Arizona

# II. EFFECTIVE TIME

This power of attorney is effective immediately and will continue to be effective until my death or until I become disabled or incapacitated. My disability or incapacity will be determined by my physician (or a physician chosen by my attorney-in-fact if I do not have a physician or if my physician is unavailable) and set forth in a written certification.

Pursuant to the Health Insurance Portability and Accountability Act of 1996 ("HIPAA") and all other applicable state and federal laws, and exclusively for the purpose of making a determination of my incapacitation or incapability of managing my financial affairs and obtaining an affidavit of such incapacitation by a physician, I authorize any health care provider to disclose to the person named herein as my "attorney-in-fact" any pertinent individually identifiable health information sufficient to determine whether I am mentally or physically capable of managing my financial affairs. In exercising such authority, my attorney-in-fact constitutes my "personal representative" as defined by HIPAA.

# III. POWERS OF ATTORNEY-IN-FACT

To the extent permitted by law, my attorney-in-fact may act in my name, place, and stead in any way that I myself could with respect to the following matters:

# YOUR ATTORNEY-IN-FACT SHALL BE AUTHORIZED TO ENGAGE ONLY IN THOSE ACTIVITIES THAT ARE INITIALED.

AHOENIX, ARIZOUA

Z010 VNC 53 D 1: 1 J

BLM AZ STATE OFFICT

2



# **BUSINESS OPERATION TRANSACTIONS:**

- Buy, sell, expand, reduce, or terminate a business interest, including but not limited to shares in a corporation, membership interests in a limited liability company, and partnership interests in a general, limited, or limited liability partnership.
- Manage and operate any business or business interest that I now have or later acquire, including but not limited to the authority to:
  - Enter into, amend, enforce, and terminate any business contract.
  - Disburse, receive, and demand money in the operation of the business.
  - Merge, reorganize, or sell a business or part of a business.
  - Determine the location, nature, and method of operating the business.
  - Hire and discharge employees and agents.
- If an agent is permitted by law to act for a principal, and subject to the terms of any partnership or operating agreement, perform any duty and exercise any right, power, or privilege that I have under a partnership or operating agreement, to enforce the terms of a partnership or operating agreement, and to defend, arbitrate, and settle any legal proceeding to which I am a party because of membership in a partnership or limited liability company.
- Exercise a right, power, or privilege that I have as the holder of a bond, share, or instrument of similar character and to defend, arbitrate, and settle any legal proceeding to which I am a party because of any bond, share, or similar instrument.
- Exercise all powers with respect to business operation transactions that I could if present and under no disability.

My attorney-in-fact is empowered to take all further action, including the payment of expenditures and the preparation and execution of all documents, as my attorney-in-fact deems necessary or appropriate to fully effectuate the purposes of the foregoing matters.

SOIN ANG 23 D 1: 10 RECEIVED

# IV. GENERAL PROVISIONS

.

- 1) <u>Reliance By Third Parties.</u> I hereby agree that any third party receiving a duly executed copy of this document may rely on and act under it. Revocation or termination of this power of attorney will be ineffective as to a third party unless and until that third party receives actual notice or knowledge of the revocation or termination. For myself and for my heirs, executors, legal representatives, devisees, and assigns, I hereby agree to indemnify and hold harmless any third party from any and all claims because of good faith reliance on this instrument.
- Severability. If any provision in this power of attorney is found to be invalid or unenforceable, this invalidity or unenforceability will not affect the other provisions of this document, and the other provisions will be given effect without the invalid or unenforceable provision.
- 3) <u>Revocation of Prior Powers of Attorney.</u> I revoke all durable powers of attorney naming me as principal executed prior to this document, specifically excluding any health care powers of attorney and advance health care directives.
- 4) <u>Revocation.</u> I may revoke this power of attorney at any time.
- 5) Duty to Inform and Account. My attorney-in-fact shall timely inform me of any actions taken pursuant to this power of attorney. Failure of my attorney-in-fact to inform timely, as to third parties, shall not invalidate any action of the attorney-in-fact. My attorney-in-fact shall provide an accounting for all funds handled and all acts performed as my attorney-in-fact, but only upon my request or the request of a personal representative or a fiduciary acting on my behalf. Any requirement of my attorney-in-fact to file inventories and accounts with the county clerk or with the court is specifically waived.
- 6) <u>Compensation and Reimbursement.</u> My attorney-in-fact is entitled to reasonable compensation for services provided on my behalf pursuant to this power of attorney. My attorney-in-fact will be reimbursed for all reasonable expenses incurred relating to his or her responsibilities under this power of attorney.

RECEIVED I: 16

7) <u>No Personal Benefit.</u> Except as specifically provided in this document, my attorney-in-fact may not personally benefit from any transaction engaged in or on my behalf, or use my assets to discharge any of his or her own legal obligations, excluding me and those I am legally obligated to support.

- 8) <u>Liability of Attorney-in-Fact.</u> All persons or entities that in good faith endeavor to carry out the provisions of this power of attorney will not be liable to me, my estate, or my heirs for any damages or claims arising because of their actions or inactions based on this power of attorney. My estate will indemnify and hold them harmless. A successor attorney-infact will not be liable for the acts of a prior attorney-in-fact.
- 9) <u>Copies.</u> A copy of this power of attorney shall be effective as an original for all purposes.

IN WITNESS WHEREOF, the undersigned has executed this power of attorney on the date set forth below.

Date: 7 Aug 2015 Mary Zar Signature of Mary Larman

PLM AZ STATE OFFICI 2016 AUG 23 P 1: 11 2110ENIX, ARIZONA

THE ATTORNEY-IN-FACT OR AGENT, BY ACCEPTING OR ACTING UNDER THE APPOINTMENT, ASSUMES THE FIDUCIARY AND OTHER LEGAL RESPONSIBILITIES OF AN AGENT.

# ACKNOWLEDGMENT OF NOTARY PUBLIC


State of Texas County of

· · · · ·

On this <u>77</u> day of <u>*MUAUS*</u>, 20/5, before me, the undersigned Notary Public, personally appeared Mary Larman, personally known to me (or proved to me on the basis of satisfactory evidence) to be the individual who signed the foregoing power of attorney and acknowledged to me that he or she executed the same in his or her authorized capacity, and that by such signature, the person executed the instrument.

Witness my hand and seal.

Signature of Notary Public:



NLM AZ STATE OFFICE 2016 AUG 23 P 1: 11 2016 AUG 23 P 1: 11 Form 3830-2 (September 2010)

## UN STATES DEPARTME OF THE INTERIOR BUREAU OF LAND MANAGEMENT

#### MAINTENANCE FEE WAIVER CERTIFICATION

#### AMC 907665 910305 FORM APPROVED

OMB NO. 1004-0114 Expires: August 31, 2013

SEE INSTRUCTIONS ON PAGE 2

- 1. This small miner waiver is filed for the assessment year beginning on September 1, 2014 and ending on September 1, 2015.
- The undersigned and all related parties owned ten or fewer mining claims, mill, or tunnel sites located and maintained on Federal lands in the United States of America on September 1, 2014.

3. The undersigned have performed the assessment work required by law for each mining claim listed prior to filing this waiver and understand that by filing this form, an affidavit of assessment work must be recorded by the December 30th following the filing of this waiver.

- 4. The undersigned understand that if the assessment work obligation has not yet come due under 30 U.S.C. 28 (for those claims in their first assessment year only), a notice of intent to hold reciting this condition must be recorded by the December 30th following the filing of this waiver.
- 5. The undersigned understand that mill and tunnel sites may also be listed upon this waiver and be waived from payment of the maintenance fee, and that a notice of intent to hold for these sites is required to be recorded by the December 30th immediately following the filing of this waiver.
- The undersigned understand and acknowledge that pursuant to 43 U.S.C. 1212 and 18 U.S.C. 1001, the filing or recording of a false, fictitious, or fraudulent document with the Bureau of Land Management may result in a fine of up to \$250,000, a prison term not to exceed five years, or both.
   The mining claims, mill or tunnel sites for which this waiver from payment of the maintenance fees is requested are:

CLAIM OR SITE NAME	BLM RECORDATION SERIAL NUMBER
1. Finch #3	410307
2. Finch # 4	410308
3. Finch # 5	407672
4. Finch #6	407673
5. Finch #7	410309
6. Finch #8	416310
7. Finch #9	407674
8. Jarelina	410312
9. Jack Rabbit	410311
10. Apache	407665

The owner(s) (claimants) of the above mining claims and sites are:

(Owner's Signature)

O. Box 495 WinKelman Az 85192 (Street or P.O. Box)

(City)	(State)	(Zip Code)	
(Owner's N	Name - Please Print)		(Owner's Signature)
			2015 H
(Stre	eet or P.O. Box)		
			ENI)
(City)	(State)	(Zip Code)	- 2 IA
			RIDA
(Owner's N	Name - Please Print)	Particular and a second s	(Owner's Signature)
			NA NA
(Stre	eet or P.O. Box)		
(City)	(State)	(Zip Code)	

• · · · · · · · · · · · · · · · · · · ·			
(Owner's Name - Please Print)	(Own	er's Signature)	
(Street or P.O. Box)	(City)	(State)	(Zip Code)
(Owner's Name - Please Print)	(Own	er's Signature)	
(Street or P.O. Box)	(City)	(State)	(Zip Code)
(Owner's Name - Please Print)	(Own	er's Signature)	
(Street or P.O. Box)	(City)	(State)	(Zip Code)
(Owner's Name - Please Print)	(Own	er's Signature)	
(Street or P.O. Box)	(City)	(State)	(Zip Code)
INCTO	UCTIONS		
<ol> <li>This certification is made under the provisions of § 1744 of Title 43 and § 28-28k of Title 30 of the United States Code; and the regulations thereunder (43 CFR Part 3830).</li> <li>The claimant(s) must fill in the dates in paragraph 1 for the beginning and ending of the assessment year for which this waiver is sought.</li> <li>The claimant(s) must fill in the date in paragraph 2 for the beginning of the assessment year for which this waiver is sought.</li> <li>All claim and site names and Bureau of Land Management (BLM) serial numbers must be listed for the mining claims, mill sites, and tunnel sites for which the waiver is sought.</li> <li>All owners of the mining claims, mill sites, and tunnel sites and their addresses must be given.</li> <li>This waiver form must be signed by all the claimants or their designated agent, in original form. If an agent is designated, a notarized designation of agent, signed by all of the claimants with proper address given, must be submitted with this waiver.</li> </ol>	<ol> <li>This form must be filed no assessment year in the BLM St recorded, or the waiver cannot waiver for the assessment year 1999, you must qualify for an 1999, in the proper BLM State C</li> <li>For all mining claims which n affidavit of labor on or before filing of this waiver. For all c record a notice of intent to hole following the filing of this waiv</li> <li>Mill and tunnel sites may also payment of the maintenance fe required to be filed by the Dece</li> </ol>	be granted by the BLM. (E r 2000, which begins at no d file for a waiver no late Office). require assessment work, y the December 30th immed other mining claims or site d on or before the Decemb er. be listed upon this waiver the A notice of intent to h	xample: to obtain a on on September 1, r than September 1, you <b>must</b> record an liately following the s waived, you must er 30th immediately and be waived from old for these sites is
	HOURS STATEMENT		
The Privacy Act of 1974, as amended, and the regulation in 43 CFR 2.48(d) provide that you be furnished the following information in connection with the information required by this certification of waiver from rental fees. <b>AUTHORITY:</b> 30 U.S.C. 28-28k; 43 U.S.C. 1201, 1457, 1740, and 1744; and 43 CFR 3830.	The Paperwork Reduction Act of 19 This information is being collected for a waiver from the payment of \$ established in 30 U.S.C. 28f and the response to this request is required benefit.	to allow the BLM to deter \$100 per mining claim or s implementing regulations	mine if you qualify site maintenance fee at 43 CFR 3830. A
<b>PRINCIPLE PURPOSE:</b> This information is to be used to verify that the owner(s) (claimants) of a mining claim has complied with 30 U.S.C. 28f and is entitled to perform assessment work in lieu of paying the maintenance fee for the mining claims listed on this form.	BLM would like you to know that y Federal agency-sponsored informati OMB control number.	on collection unless it displ	ays a currently valid
<b>ROUTINE USE:</b> (1)Adjudication of the claimant(s) certification of waiver from paying the maintenance fee otherwise required by 30 U.S.C. 28f. (2) Disclosure may be made to appropriate Federal agencies when location is made within the agency's geographic area of responsibility. (3) Information from the record and/or the record will be transferred to the appropriate Federal, State, or local agency, or a member of the public in response to a specific request for pertinent information. (4) Information may also be provided to the Department of Justice or in a proceeding before a court or adjudicative body; or to Federal, State, local or foreign agencies.	Public reporting burden for this for hours) per response, including training data, and completing regarding this burden estimate, o Department of the Interior, Burez Information Collection Clearance O St., N.W., Washington, D.C. 20240.	time to review instruction and reviewing the form. any other aspect of this to of Land Management, (	Direct comments form, to the U.S. 1004-0114) Bureau
foreign agencies when needed for enforcement of civil or criminal codes or applicable regulations concerning title rights upon the public land.	FOR OFF	ICIAL USE ONLY	
<b>EFFECT OF NOT PROVIDING INFORMATION:</b> Disclosure of this information is required by 30 U.S.C. 28f and 43 CFR Part 3830 for those qualified claimants wishing to take the small miner waiver allowed. Failure to supply the information required in this form to support the claimants certification of waiver from payment of the otherwise required maintenance fees will result in the waiver being disallowed and the mining claims subject to forfeiture by BLM under 30 U.S.C. 28i.			

VARING



Cruz, Suzie «ecruz@bim.gov»

## (no subject)

Cruz, Suzie <scruz@bim.gov> Draft

Fri, Jan 2, 2015 at 11:36 AM

N. C. Martin & dist. Alarman Pro-

January 2nd 2015

I Susie Cruz an employee of the Bureau of Land management do awear that Pamela Martinez was in the office on August 12, 2014 with form OMB NO 1004-0114 expiration date of August 3,7 §²2013. I did witness the document was signed by Pamela Martinez. I Susie Cruz had Pamela Martinez till out a current form with the expiration date of October 31, 2016, I returned the expired form to Mrs Martinez without date stamping the document, I did not realize that the new form did not have a signature on it.

Dated this 2rd day of January, 2015, at Phoenix, Arizona.

Susie Cruz

**STATE OF ARIZONA )** 

) ss. County of Maricopa

Subscribed and sworn to before me by Susie Cruz this d day of January, 2015.

enall

**Notary Public** 



For	n 3830-2
100	tober 2013)

#### UNITE TATES DEPARTMENT THE INTERIOR BUREAU OF LAND MANAGEMENT

MAINTENANCE	FEE WAIVER	CERTIFICATIO
IAIWIIA I CIAMIARE	1 EPE AAbult A PPL	

410305 FORMAPPROVED OMB NO. 1004-0114 Expires: October 31, 2016

**SEE INSTRUCTIONS ON PAGE 2** 

SI

10

This small miner waiver is filed for the assessment year beginning on September 1, 2014 and ending on September 1, 2015 The undersigned and all related parties owned ten or fewer mining claims , mill, or tunnel sites located and maintained on Federal lauds in the United States of America on September 1, 2014 .

The undersigned have performed the assessment work required by law for each mining claim listed prior to filing this waiver and understand that by filing this form, the undersigned must file an affidavit of assessment work with the Bureau of Land Management (BLM) by the December 30th following the filing of this waiver.

The undersigned understand that if the assessment work obligation has not yet come due under 30 U.S.C. 28 (for those claims in their first assessment year only), a notice of intent to hold reciting this condition must be recorded by the December 30th following the filing of this waiver.

The undersigned understand that mill and tunnel sites may also be listed on this waiver and be waived from payment of the maintenance fee, and that a notice of
intent to hold for these sites is required to be filed with the BLM by the December 30th following the filing of this waiver.

The undersigned understand and acknowledge that pursuant to 43 U.S.C. 1212 and 18 U.S.C. 1001, the filing or recording of a false, fictitious, or fraudulent

document with the BLM may result in a fine of up to \$250,000, a prison term not to exceed five years, or both.

The mining claims, mill or tunnel sites for which this waiver from payment of the maintenance fees is requested are:

CLAIM OR SITE NAME	BLM RECORDATION SERIAL NUMBER
Finch #3	1. 410307
Finch #14	* 410308
· Finch # 5	* 407672
Finch#6	+ 407673
· Finch #7	+410309
i. Finch#8	410310
1. Finch #9	407679
3. Javelina	* 407694 410312
». Jack Rabbit	* 410311
10. Apache	407665

The owner(s) (claimants) of the above mining claims and sites are:

Owner's Name - Please Pr PAR 495 WINKE	int) Iman Az 851	192	(Owner's Signature)	
(Owner's Mailing Addre		(City)	(State)	(Zip Code)
				00
(Owner's Name - Please P	rint)		(Owner's Signature)	A A
(Owner's Mailing Addre	ss)	(City)	X (State)	(Zip Code)
(Owner's Name - Please F	rint)		(Owner's Signature)	
(Owner's Mailing Addre	ss)	(City)	(State)	(Zip Code)
				***********
(Owner's Name - Please F	rint)		(Owner's Signature)	
(Owner's Mailing Addre	ess) SEP	12 2014 (City)	(State)	(Zip Code)
Continued on page 2)	BY:	em 0		NW 1 9/23/201
				em

		t i Tak sa ta				. • *	3
(Owner's Name - Please Print)				(Owner's Signa	ture)	<u></u>	. t.,
(Owner's Mailing Address)			(City)		(State)	(Zip Code)	
(Owner's Name - Please Print)				(Owner's Signa	lure)		
(Owner's Mailing Address)			(City)		(State)	(Zip Code)	
(Owner's Name - Please Print)				(Owner's Signat	uro)		- <b>Pre en en</b>
(Owner's Mailing Address)			(City)		(State)	(Zip Code)	-
(Owner's Name - Please Print)	- -			(Owner's Signat	ire)		
(Owner's Mailing Address)			(City)		(State)		

knowingly and willfully to make to any department or agency of the United States any alse, fictitious or fraudulent statements or representations as to any matter within its jurisdiction.

#### INSTRUCTIONS

This certification is made under the provisions of 43 U.S.C. § 1744 and 30 U.S.C. §28-28k and the regulations thereunder (43 CFR Part 3830).

The claimant(s) must fill in the dates in paragraph 1 for the beginning and ending of the assessment year for which this waiver is sought. The claimant(s) must fill in the date in paragraph 2 for the beginning of the assessment year for which this waiver is sought.


All claim and site names and BLM serial numbers must be listed for the mining claims, mill sites, and tunnel sites for which the waiver is sought. All owners of the mining claims, mill sites, and tunnel sites and their addresses must be given.

This waiver form must be signed by all the claimants or their designated agent, in original form. If an agent is designated, a notarized designation of agent, signed by all of the claimants with proper address given, must be submitted with this waiver.

This form must be filed no later than September 1st for the upcoming assessment year in the BLM State Office where the mining claims or sites are recorded, or the waiver cannot be granted by the BLM. (Example: To obtain a waiver for the assessment year 2012, which begins on September 1, 2011, you must qualify for and file for a waiver no later than September 1, 2011, in the proper BLM State Office.) For all mining claims which require assessment work, you must record an affidavit of labor on or before the December 30th immediately following the

filing of this waiver. For all other mining claims or sites waived, you must record a notice of intent to hold on or before the December 30th immediately

Mill and tunnel sites may also be listed on this waiver and be waived from payment of the maintenance fee. A notice of intent to hold for these sites is required to be filed by the December 30th following the filing of this waiver.



4	0	7	6	5	5
1	$\overline{\mathbf{v}}$	(	0	0	2

ADL


When Recorded Return Document to: <u>Pame Ia</u> F. <u>Martinez</u> <u>Dorist H. Colby</u> <u>PD. Box 495</u> <u>WinKelman, AZ. 85192</u> Check here is this is a change of address. Telephone: E-mail address:	2014-0038706 08/26/2014 04:14:40 PM Page: 1 of 24/0305 Leslie M. Hoffman OFFICIAL RECORDS OF YAVAPAI COUNTY \$15.00 DORIS COLBY
E-mail address:	

AFFIDAVIT OF PERFORMANCE OF ANNUAL WORK	[				
1. State of Arizona, County of <u>Yavapai</u> ss: 2. I (Name) <u>Pamela F. Martinez</u> 3. Reside at (Address) <u>1718 S. Magnolia Ave</u>	BLM Date Stamp	PHOENIX, ARIZ	A LZ 904 hills	BLM AZ STATE	
city TUCSON County Pima		ZON.	ö		
State $\underline{AZ}$ Zip $\underline{S5711}$ being duly sworn, depose and say that I am eighteen years of age, and that all of the facts set forth in this affidavit, subj U.S.C. 1001 pertaining to the filing of false fictitious or fraudulent statemed	ject to the	provisions	and pe	nalties of	F 18

e, fictitious, or fraudulent statements with the United States, are true and correct according to the best of my knowledge, information and belief. ıy 4. Owner's name and address (If not shown in Items 1-3 above).

5. That I am personally acquainted with the mining claim(s). The work and improvements were made by and at the expense of the owner(s) of said claim(s). Said contiguous group of claims, listed on this document, are situated in the C 2 4/ .

Ca	ppe	er Basin	_ (optional) Mining District; _	Yavapai	County	, Arizona.	
	Line No.	AMC NUMBER	CLAIM/SITE NAME	COUNTY RECORDER DATA (If available)	TWP	RNG	SEC
	1	410307	Finch #3		13 N	3W	8
	2	410308	Finch # 4		13N	3W	8
	3	407672	Finch # 5		13N	3W	8
	4	407673	Finch #6		13 N	3W	8
	5	410309	Finch#7		13N	3W	8
l	6	410310	Finch #8		13N	3W	8



Form: MCF108 Revised Jan. 2006 Page 1 of 2

## AFFIDAVIT OF PERFORMANCE OF ANNUAL WORK - page 2

Finch

ache

40 7674

41031

110311

0766

7

8

9

10

#9

Q

abhit

BLM Date Stamp	PHUENIX, ARIZUNA	2014 AUG 27 A 10: 49	RECEIVED BLM AZ STATE OFFICE
	13 N	3 W	8
	13N	3W	18
	13N	3W	18.

13N

2

6. That between the dates starting at 12 o'clock noon on September 1, 20 $13^{-1}$ and ending at 12 o'clock noon on September 1, 20 $14^{-1}$ at least \$ $5, 235^{-1}$ dollars worth of work and improvements were done and performed upon said claim(s) or upon one or more of a contiguous group of claims for the benefit of all, wholly or partly outside of
upon said claim(s) or upon one or more of a contiguous group of claims for the benefit of all, wholly of party called of
a contiguous group of claims for the benefit of all, not including the location work.

7. That the following persons were employed to perform the work and improvements described herein: tamek Martinez, Edward martinez, Pomini K Martinez, Katelyn Carl, Lynsi Noperi, Anthony Noperi, Jerry McCown, Doris H. Colby, Bernicetteck, Albert Heck, Ponald Holcomb Jiz.

8. That the work and improvements performed were: <u>Gathering random samples</u>, <u>Sending</u> <u>Samples to Chemist for complex ORE Extraction</u>, <u>purchase of</u>

men n 0 n 26 Signature: 9. Dated: ъ before me, a Notary Public, this day of SUBSCRI TO OFFICIAL SEAL By: JOANN JORDAN Notary Public - State of Arizona Notary Public YAVAPAI COUNTY My Comm. Expires Feb. 7, 2018 My Commission Expires 00. D x \$10 = No. of Claims:  $\mathcal{O}$ **Bureau of Land Management** Init. Check No.: Arizona State Office 3 Receipt No.: 10 www.az.blm.gov For BLM Use Only **RECORDERS MEMO: LEGIBILITY** Form: MCF108

QUESTIONABLE FOR GOOD REPRODUCTION

Form: MCF108 Revised Jan. 2006 Page 2 of 2

This form is available from the Arizona Department of Mines & Mineral Resources and may be reproduced.

United States Department of the Interior Bureau of Land Management LANDS/RECREATION & PLANNING ONE N CENTRAL AVE PHOENIX, AZ 85004 -2203 Phone: 602-417-9200

AUG 2 8 2014 Receipt

3113729

<b>Transaction #:</b> 3205459 <b>Date of Transaction:</b> 08/27/2014		
	CUSTOMER:	1
PAMELA MARTINEZ 1718 S MAGNOLIA AVE TUCSON,AZ 85711-5844 US		

LINE #	QTY	DESCRIPTION	REMARKS	UNIT PRICE	TOTAL
1	1.00	LOCATABLE MINERALS / MINING CLAIMS- NOT NEW-UNADJUD,ONE AUTH NO. ONLY / MINING CLAIM MONEY RECEIVED <b>CASES:</b> AMC410307/\$100.00	WILLING ALL	- n/a -	100.00
			ΤΟΤΑ	L:	\$100.00

	PAYMENT INFORMATION							
NOTE: It	OTE: Items will appear on credit card statement as "Bureau of Land Mgmt CO".							
1	AMOUNT:	POSTMARKED:	N/A					
	TYPE:	CREDIT CARD	RECEIVED:	08/27/2014				
	NAME:	MARTINEZ, PAMELA 1718 S MAGNOLIA AVE TUCSON AZ 85711-5844 US						
		XXXXXXXXXXX9958	AUTH CODE:	121240				
	NAME ON CARD:	DORIS COLBY						
	EXPIRES: 10/2016							
	SIGNATURE:							

#### REMARKS

This receipt was generated by the automated BLM Collections and Billing System and is a paper representation of a portion of the official electronic record contained therein.

Form 3830-2 (March 2007)

#### UNITED STATES DEPARTMENT OF THE INTERIOR BUREAU OF LAND MANAGEMENT

#### MAINTENANCE FEE WAIVER CERTIFICATION

### SEE INSTRUCTIONS ON REVERSE

1. This small miner waiver is filed for the assessment year beginning at noon on September 1, 2012 and ending at noon on September 1, 2014 2. The undersigned and all related parties owned ten or fewer mining claims, mill, or tunnel sites located and maintained on Federal lands in the United

Amc 43979 Ame 407665 Amc 410 305

FORM APPROVED

OMB NO. 1004-0114 Expires: February 28, 2010

80

9/5C

AMC 353275

States of America on September 1, 2013. 3. The undersigned have performed the assessment work required by law for each mining claim listed prior to filing this waiver and understand that by

filing this form; an affidavit of assessment work must be recorded by the December 30th following the filing of this waiver.

4. The undersigned understand that if the assessment work obligation has not yet come due under 30 U.S.C. 28 (for those claims in their first assessment year only); a notice of intent to hold reciting this condition must be recorded by the December 30th following the filing of this waiver.

5. The undersigned understand that mill and tunnel sites may also be listed upon this waiver and be waived from payment of the maintenance fee; and that a notice of intent to hold for these sites is required to be recorded by the December 30th immediately following the filing of this waiver.

6. The undersigned understand and acknowledge that pursuant to 43 U.S.C. 1212 and 18 U.S.C. 1001; the filing or recording of a false, fictitious, or fraudulent document with the Bureau of Land Management may result in a fine of up to \$250,000, a prison term not to exceed five years, or both.

7. The mining claims, mill or tunnel sites for which this waiver from payment of the maintenance fees is requested are:

	CLAIM OR SITE	NAME	BLM RECORDATION SERIAL NUMBER
1. OW/			1 43979
2. Commiss	any		43980
3. Commiss	ary (2)		43981
4. Flour C	old		43982
5. Flour Go			43983
6. Flour Ge	1d (3)		43984
-	iold (4)		43985
8. Flour G	old (5)		43986
9. Flour G	old (6)		43987
10.			
The owner(s) (claimants) of the		nd sites are:	$\bigcirc$
Doris H.	s Name - Please Printy	/	Vorus H. Colley
POBOV 4	's Name - Please Printy		(Owner's Signature)
11.0,00X /	195 reet or P.O. Box)	<u> </u>	
WINKELMSH (City)	<u> </u>	85192	
(City)	(State)	(Zip Code)	
(Owner	's Name - Please Print)	X	(Owner's Signature)
(St	reet or P.O. Box)		E AG ZZ
			X 2 SEC
(City)	(State)	(Zip Code)	AR AR
			<u> 2 0</u> 0
(Owner'	s Name - Please Print)		(Owner's Signature)
			(Owner's Signature)
(Str	reet or P.O. Box)		
(City)	(State)	(Zip Code)	SEP 1 8 2013
(Continued on page 2)		( ])	BY: AT

When Recorded Return Document to: OhIS Colby WINKE man 8 5 92 Check here is this is a change of address. Telephone: E-mail address:

P,

		A CAN CAN PRIMA YOU T NO. 1
AFFIDAVIT OF PERFORMANCE OF ANNUAL WORK		
1. State of Arizona, County of <u>VAVAPAI</u> ss: 2. I (Name) <u>Doug</u> H. Callad	BLM Date	
3. Reside at (Address) 4244 Nopal	Stamp	STAT
City ufinkerman County final		
State 2, Zip 85192 being duly sworn, depose and say that I am a eighteen years of age, and that all of the forte out of the	citizen	

eighteen years of age, and that all of the facts set forth in this affidavit, subject to the provisions and penalties of 18 U.S.C. 1001 pertaining to the filing of false, fictitious, or fraudulent statements with the United States, are true and correct according to the best of my knowledge, information and belief. 4. Owner's name and address (If not shown in Items 1-3 above).

5. That I am personally acquainted with the mining claim(s). The work and improvements were made by and at the expense of the owner(s) of said claim(s). Said contiguous group of claims, listed on this document, are situated in the

Lin <b>e</b> No.	AMC NUMBER	CLAIM/SITE NAME	COUNTY RECORDER DATA (If available)	TWP	RNG	SEC
1	439.79	OWI	15215-1	13 N	3.1	
2	43980	Commissary		12 1	<u>3W</u> 3W	10,
3	43981	Commissary		121	JW	18-11
		Flour Gold	143 1173	12 N	311	10
	13983	Flour Gold #2	143 1349	13 N	34	10
	37841	Flour Gold #3	143 1350	13 11	211	$\frac{10}{10}$

			m: MC	
		04	Page 7 2013	Ĩ Inz
BY	. A	7		<b>W</b>

# AFFIDAVIT OF PERFORMANCE OF ANNUAL WORK – page 2

BLM Date Stamp  $\sim$ ş 7 S 8 8 9 10 6. That between the dates starting at 12 o'clock noon on September 1, 20 12 and ending at 12 o'clock noon on September 1, 20 1/3 at least \$ 2.000.00 dollars worth of work and improvements were done and performed upon said claim(s) or upon one or more of a contiguous group of claims for the benefit of all, wholly or partly outside of a contiguous group of claims for the benefit of all, not including the location work. 7. That the following persons were employed to perform the work and improvements described herein: 4 ients performed were: 07 ionature Dated 9 SUBSCRIBED AND SWORN TO before me, a Notary Public, this KERRI YORK By: Notary Public - Arizona Pinal County **Notary Public** ly Comm. Expires Apr 5, 2015 My Commission Expires 9 x \$10 =No. of Claims: Check No.: 52 Init. Bureau of Land Management Receipt No.: 285 9817 Arizona State Office www.az.bim.gov For BLM Use Only Form: MCF108 Revised Jan. 2006 Page 2 of 2

This form is available from **munizona Department of Mines & Mineral Munces** and may be reproduced.

Form 3830-2 (March 2007)

ŧ.

#### UNITED STATES DEPARTMENT OF THE INTERIOR BUREAU OF LAND MANAGEMENT

#### MAINTENANCE FEE WAIVER CERTIFICATION

581 FORM APPROVED OMB NO. 1004-0114 Expires: February 28, 2010

### SEE INSTRUCTIONS ON REVERSE

1. This small miner waiver is filed for the assessment year beginning at noon on September 121 Band ending at noon on September 1, 20!

2. The undersigned and all related parties owned ten or fewer mining claims, mill, or tunnel sites located and maintained on Federal lands in the United States of America on September 1, 2013

10/50

- 3. The undersigned have performed the assessment work required by law for each mining claim listed prior to filing this waiver and understand that by filing this form; an affidavit of assessment work must be recorded by the December 30th following the filing of this waiver.
- 4. The undersigned understand that if the assessment work obligation has not yet come due under 30 U.S.C. 28 (for those claims in their first assessment year only); a notice of intent to hold reciting this condition **must** be recorded by the December 30th following the filing of this waiver.
- 5. The undersigned understand that mill and tunnel sites may also be listed upon this waiver and be waived from payment of the maintenance fee; and that a notice of intent to hold for these sites is required to be recorded by the December 30th immediately following the filing of this waiver.
- 6. The undersigned understand and acknowledge that pursuant to 43 U.S.C. 1212 and 18 U.S.C. 1001; the filing or recording of a false, fictitious, or fraudulent document with the Bureau of Land Management may result in a fine of up to \$250,000, a prison term not to exceed five years, or both.
- 7. The mining claims, mill or tunnel sites for which this waiver from payment of the maintenance fees is requested are:

	CLAIM OR SIT	'E NAME		BLM RECORDATIO	N SERIAL NUMBER
1. Chippe	Wa	AMC 35	3276 /	3724	447.98
2. SIOUX		AMC 35	3275	372 4	448-90
3. BUCK				40760	67
4. Butte		· · · · · · · · · · · · · · · · · · ·		40760	68.
5. Chareo	KEC	<u> </u>		4076	69
6. HOPi				4076	77
1 NaVajo				4176	78
8. Black Fo	ot_		-	4076	610
9. Flour Go	1d #8			4076	76
10. Doe				4103	05
The owner(s) (claimants) of the	above mining claims	and sites are:	2.0	· al	1
Mary L	Jr Ma Name - Please Print)	<u>h</u>	POA Nor	is Call	ey
310 - KrO		Boad	harded /	(Owner's Signature)	/
(Stree	et or P.O. Box)		₽° _µ τ [∨]		
(City)	_ <u>IEXAS</u> (State)	(Zip Code)	/	۰.	
		(			
			<b>-</b>	- 14	e p
(Owner's I	Name - Please Print)			(Conners Signate)	⊷
(Stree	et or P.O. Box)			مرین من المریکی المریکی المریکی المریکی	
(CL)					20 30
(City)	(State)	(Zip Code)		>	
				N ·	
(Owner's M	Name - Please Print)		• <u></u>	(Owner's Stgnature)	• 1
/Stree	et or P.O. Box)				- <u>Fi</u> n
				TEREN	
(City)	(State)	(Zip Code)		<u>CEP 18 2013 11</u>	
(Continued on page 2)					
			BA-	AT	

# DEPARTMENT OF THE INTERIOR **BUREAU OF LAND MANAGEMENT** MINING CLAIMS MC Customer Information - With Serial No. and Claim Name **ACTIVE, CLOSED CLAIMS**

١,

Run Date: 08/21/2013 12:	51 PM		Pa	age 1 of 1
Admin State: Geo State:	AZ AZ			
LARMAN MARY BOX 1458 KEARNY, AZ 8523	37		CUSTOMER ID: 41	1491
<u>Serial No.</u>	Claim Name/Number	Lead Serial No.	Disposition	
AMC336444 AMC336445 Number of CLOSED	CHIPPEWA SIOUX cases: 2	AMC336444 AMC336444	CLOSED	
LARMAN MARY PO BOX 495 WINKELMAN, AZ 8	35192-		CUSTOMER ID: 210	5342
<u>Serial No.</u>	Claim Name/Number	Lead Serial No.	Disposition	
AMC353275 AMC353276 AMC407676 AMC410305 Number of ACTIVE	CHIPPEWA FLOUR GOLD #8 DOE	AMC353275 AMC353275 AMC407665 AMC410305	ACTIVE ACTIVE ACTIVE ACTIVE	
LARMAN MARY H RT 2 BOX 11W ROCKWALL, TX 75	5087		CUSTOMER ID: 43	1492
<u>Serial No.</u>	<u>Claim Name/Number</u>	Lead Serial No.	Disposition	
AMC34437	SIOUX	AMC34437	CLOSED	
Number of CLOSED	cases: 1			
LARMAN MARY N 8716 E HILLVIE MESA, AZ 85207-			CUSTOMER ID: 231	5725
<u>Serial No.</u>	<u>Claim Name/Number</u>	Lead Serial No.	Disposition	
AMC407666 AMC407667 AMC407668 AMC407669 AMC407677 AMC407678 Number of ACTIVE	BLACK FOOT BUCK BUTTE CHAREOKEE HOPI NAVAJO cases: <u>6</u>	AMC407665 AMC407665 AMC407665 AMC407665 AMC407665 AMC407665	ACTIVE ACTIVE ACTIVE ACTIVE ACTIVE ACTIVE	

NO WARRANTY IS MADE BY BLM FOR USE OF THE DATA FOR PURPOSES NOT INTENDED BY BLM.

# _JREAU OF LAND MANAGEMENH MINING CLAIMS MC Customer Information

#### Run Date: 08/21/2013 12:51 PM

#### **Total Rows Returned: 19**

ΑZ

## Limiting Criteria:

#### System Id = MC

Admin State = AZ

Geo State = AZ

#### Case Disp Txt = ACTIVE, CLOSED, PENDING

Geost County Cd =

#### Admst Dist FO Cd =

Cust Nm begins with LARMAN MARY

District Txt =

FO Txt =

County Txt =

Adm Agency =

Adm Agency Txt =

Mer Twp Rng =

Mtrs =

Casetype =

## NO WARRANTY IS MADE BY BLM FOR USE OF THE DATA FOR PURPOSES NOT INTENDED BY BLM

Page: 1

5

ę,

When Recorded Return Document to:

2

8 -192

Check here is this is a change of address. Telephone:


E-mail address: _____

#### AFFIDAVIT OF PERFORMANCE OF ANNUAL WORK HOENIX. ARIZONA 1. State of Arizona, County of ____ avapa ss: BLM Date 2. I (Name) ____ ar man Mary Stamp 3. Reside at (Address) Road ages. $\triangleright$ Ģ Citv $\circ$ County

State <u>Marszip</u> <u>76227</u> being duly sworn, depose and say that I am a citizen of the United States, more than eighteen years of age, and that all of the facts set forth in this affidavit, subject to the provisions and penalties of 18 U.S.C. 1001 pertaining to the filing of false, fictitious, or fraudulent statements with the United States, are true and correct according to the best of my knowledge, information and belief. 4. Owner's name and address (If not shown in Items 1-3 above).

5. That I am personally acquainted with the mining claim(s). The work and improvements were made by and at the expense of the owner(s) of said claim(s). Said contiguous group of claims, listed on this document, are situated in the

Line No.	AMC NUMBER	CLAIM/SITE NAME	COUNTY RECORDER DATA (If available)	TWP	RNG	SEC
1	353276	Chippewa	372 4141	13 N	3W	17-10
		Sioux	372 4148	13 N	3W	17-1
3	407667	BUCK		13 N	3W	17
4	407668	Butte		13 N	3W	17
5	407469	Charcokee	: 	13N	3W	18
6	407677	Hopi		13 N	3W	17



# AFFIDAVIT OF PERFORMANE OF ANNUAL WORK - page 2

7

8

9

10

	BLM Date Stamp			
407678 NaVajo		13N	3W	18
407666 Black Foot		13 N	3W	18
407676 Flour Gold #		13N	3W	18
410305 Doe	_	13N	311	12-18

6. That between the dates starting at 12 o'clock noon on September 1, 20  $\underline{/2}$  and ending at 12 o'clock noon on September 1, 20  $\underline{/3}$  at least \$  $\underline{2000}$ ,  $\underline{60}$  dollars worth of work and improvements were done and performed upon said claim(s) or upon one or more of a contiguous group of claims for the benefit of all, wholly or partly outside of a contiguous group of claims for the benefit of all, not including the location work.

<ol> <li>I hat the following persons were employed to perform</li> </ol>	m the work and improvements described herein: Denald Har Comf
The second secon	acting the first of the second
Huntes Compton, Ryan, mich	and one employee early " unonder,
8. That the work and improvements performed were	look lamples ones property Sent
for analysis. 2 outside	Companies tool Samalle sandal
of the whole property. Refe	need clean up faul to dume
9. Dated: 8-19-2013 Signature: Mary 1. F	arman by Doris Colley P.O.A.
SUBSCRIBED AND SWORN TO before me, a Notary I	Public, this day of Walst 20 13
By: Kerri Hune Korri	Vork,
Notary Public Dui HUN h	W WORK Notary Public - Arizona Pinal County
My Commission Expires 4-5-15	My Comm. Expires Apr 5, 2015
	No. of Claims: $/\mathcal{O}$ x \$10 = $/\mathcal{O}\mathcal{O}$
Bureau of Land Management	<u> </u>
Arizona State Office	Check No.: 528 Init. <u>50</u>
www.az.blm.gov	Receipt No.: 28598/7
	For BLM Use Only

Form: MCF108 Revised Jan. 2006 Page 2 of 2 Л

This form is available from the Arizona Department of Mines & Mineral Resources and may be reproduced.

I, Mary Nora Hagan Larman, 310 Kruger Rd., Krugerville, Denton County, Texas 76227 do hereby give Doris Hagan Colby my power of attorney to make all decisions on mineral rights on my mining claims in Copper Basin, Yavopai County, Arizona which is in my name: Mary Nora Hagan Larman.

ary now Hogan Larma

Mary Nora Hagan Larman

State of Texas

**County of Denton** 

Subscribed and sworn to before me this <u>8</u> day of August, 2013 by <u>MARY Nona Hagan</u>

DON RICHMOND Notary Public STATE OF TEXAS My Comm. Exp. May 19, 2016

**Notary Public** 

MAN A CONTENTERE 1013 AUG 20 A ID OU PHOENIX, ANIZONA Form 3830-2 (March 2007)

#### UNITED STATES DEPARTMENT OF THE INTERIOR BUREAU OF LAND MANAGEMENT

#### MAINTENANCE FEE WAIVER CERTIFICATION

#### SEE INSTRUCTIONS ON REVERSE

1. This small miner waiver is filed for the assessment year beginning at noon on September 12012 and ending at noon on September 12014 2. The undersigned and all related parties owned ten or fewer mining claims, mill, or tunnel sites located and maintained on Federal lands in the United

10/50

FORM APPROVED OMB NO. 1004-0114

Expires: February 28, 2010

2. The undersigned and all related parties owned ten or fever States of America on September 1,2013

3. The undersigned have performed the assessment work required by law for each mining claim listed prior to filing this waiver and understand that by filing this form; an affidavit of assessment work must be recorded by the December 30th following the filing of this waiver.

4. The undersigned understand that if the assessment work obligation has not yet come due under 30 U.S.C. 28 (for those claims in their first assessment year only); a notice of intent to hold reciting this condition **must** be recorded by the December 30th following the filing of this waiver.

5. The undersigned understand that mill and tunnel sites may also be listed upon this waiver and be waived from payment of the maintenance fee; and that a notice of intent to hold for these sites is required to be recorded by the December 30th immediately following the filing of this waiver.

6. The undersigned understand and acknowledge that pursuant to 43 U.S.C. 1212 and 18 U.S.C. 1001; the filing or recording of a false, fictitious, or fraudulent document with the Bureau of Land Management may result in a fine of up to \$250,000, a prison term not to exceed five years, or both.

7. The mining claims, mill or tunnel sites for which this waiver from payment of the maintenance fees is requested are:

CLAIM OR SITE NAME			BLM RECORDATION SERIAL NUMBER
1. Rose			1 407686
2. Ply mout	7		407679
3. PIV mout	h#2		407680
4. Ply mout	7 #3		407681
5. Plvmout	h#4		407682
6. PIV MOUT	h#5		407683
7. PIV mout	h #6		407684
8. PIV mout	th #7		407685
9. Finch			407671
10. Finch 7	72		410306
The owner(s) (claimants) of th	e above mining claims a	nd sites are:	AD .
Donald & H		IR	(Owner's Signature)
Po Box	Name - Please Print) 495		
(Str	reet or P.O. Box)	S.C.RA	
(City)	7 <u>46.</u> (State)	<u>85192</u> (Zip Code)	
		·····	× 0 ×
	NT D1		
(Owner:	s Name - Please Print)		(Owner's Signature) ○
(St	reet or P.O. Box)	<u></u>	
(City)	(State)	(Zip Code)	ω m _m
	Nome Directory		(Owner's Signature)
(Uwner)	s Name - Please Print)		
(St	reet or P.O. Box)		
(City)	(State)	(Zip Code)	SEP 1 8 2013
	· · · ·	· · ·	

HET

BY:

(Continued on page 2)

When! Recorded/Return_Document Check here is this is a change of address. Telephone: 480-358-563 E-mail address:


## AFFIDAVIT OF PERFORMANCE OF ANNUAL WORK

7 1. State of Arizona, County of SS: BLM Date 2. I (Name) Stamp 3. Reside at (Address) J Õ 100 0 City . Count

State 2, Zip <u>85/92</u> being duly sworn, depose and say that I am a citizen of the United States, more than eighteen years of age, and that all of the facts set forth in this affidavit, subject to the provisions and penalties of 18 U.S.C. 1001 pertaining to the filing of false, fictitious, or fraudulent statements with the United States, are true and correct according to the best of my knowledge, information and belief. 4. Owner's name and address (If not shown in Items 1-3 above).

5. That I am personally acquainted with the mining claim(s). The work and improvements were made by and at the expense of the owner(s) of said claim(s). Said contiguous group of claims, listed on this document, are situated in the

Line No.	AMC NUMBER		COUNTY RECORDER DATA (If available)	TWP	RNG	SE
1	401686	Rose		13 N	3W	1
2	401679	Plymouth		13 N	3W	8
3	407680	PIX mouth #2		13 N	310	8
4	407681	Ply mouth #3	· · · · · · · · · · · · · · · · · · ·	13 N	3W	8
5	407682	PIX mouth#4		BN	3W	8
6	407683	PIX mouth #5		13 11	3 W	8



# AFFIDAVIT OF PERFORMANCE OF ANNUAL WORK - page 2

	BLM Date Stamp	PHOENIX, ARIZON
7 407684 Plumouth#3		13N 3D R
8 407685 PIX mouth#7		BN 3W 8
9 407671 Finch		13N, 3W 8
10 410306 Finch #2		13N 3W 8

6. That between the dates starting at 12 o'clock noon on September 1, 20 /2 and ending at 12 o'clock noon on September 1, 20 /3 at least \$ 2000, 0 dollars worth of work and improvements were done and performed upon said claim(s) or upon one or more of a contiguous group of claims for the benefit of all, wholly or partly outside of a contiguous group of claims for the benefit of all, not including the location work.

7. That the following persons were employed to perform the work and improvements described herein: an.

8. That the work and improvements performed were:

Signature 9 Dated SUBSCRIBED AND SWORN TO before me, a Notary Public, this day of By KERRI YORK Notary Public - Arizona **Notary Public** Pinal County My Comm. Expires Apr 5, 2015 **My Commission Expires** 10 x \$10 = No. of Claims: **Bureau of Land Management** Init. Check No.: 5 à C. **Arizona State Office** Receipt No.: 285981 www.az.blm.gov For BLM Use Only

Form: MCF108 Revised Jan. 2006 Page 2 of 2

This form is available from the Arizona Department of Mines & Mineral Resources and may be reproduced.

Form 3830-2 (March 2007

### UNITED STATES DEPARTMENT OF THE INTERIOR BUREAU OF LAND MANAGEMENT

# MAINTENANCE FEE WAIVER CERTIFICATION



# SEE INSTRUCTIONS ON REVERSE

1. This small miner waiver is filed for the assessment year beginning at noon on September 12013 and ending at noon on September 12013 201

150

10,

- 2. The undersigned and all related parties owned ten or fewer mining claims, mill, or tunnel sites located and maintained on Federal lands in the United States of America on September 1, 2013
- 3. The undersigned have performed the assessment work required by law for each mining claim listed prior to filing this waiver and understand that by filing this form; an affidavit of assessment work must be recorded by the December 30th following the filing of this waiver.
- 4. The undersigned understand that if the assessment work obligation has not yet come due under 30 U.S.C. 28 (for those claims in their first assessment year only); a notice of intent to hold reciting this condition must be recorded by the December 30th following the filing of this waiver.
- 5. The undersigned understand that mill and tunnel sites may also be listed upon this waiver and be waived from payment of the maintenance fee; and that a notice of intent to hold for these sites is required to be recorded by the December 30th immediately following the filing of this waiver. 6.
- The undersigned understand and acknowledge that pursuant to 43 U.S.C. 1212 and 18 U.S.C. 1001; the filing or recording of a false, fictitious, or fraudulent document with the Bureau of Land Management may result in a fine of up to \$250,000, a prison term not to exceed five years, or both.
- 7. The mining claims, mill or tunnel sites for which this waiver from payment of the maintenance fees is requested are:

	CLAIM OR	SITE NAME	DI M DEGODD (WALL
1. Finch	#3		BLM RECORDATION SERIAL NUMBER
2. Finch	#4		410307
3. Finch	#5		410308
4. Finch	# 2	·	407672
5. Finch	+ 4 ++ 7		407673
6. Finch	<u>+</u> /		410309
7. Finch	# 8 # 9		410310
8. To Vali			407674
9. TOKO	ha		410312
10. 1 R a C	$\frac{abbi}{abbi}$		410 311
The owner(s) (claimants) of	the above mining stain		407665
Lame/2	Mane - Please Print	tine 7	Pamelart Mastin
3775 East	· p ·	in st	(Owner's Signature)
	treet of P.O. Box)	85706	
(City)	(State)	(Zip Code)	
		· .	
(Owner	's Name - Please Print	)	
		· ····	(Owner's Signature)
	reet or P.O. Box)		
(City)	(State)	(Zip Code)	RZO OFF
			S S S
(Owner's	Name - Please Print)		
	indiance in rease in thirty		(Owner's Signature)
(Stre	eet or P.O. Box)		N. W. KORNER
(City)	(State)	(Zip Code)	SEP 1 8 2013
(Continued on page 2)			BY: A-T

	•		
			<u></u>
	(Owner's	Signature)	
(Owner's Name - Please Print)	(Owner a	BiBilatare,	
D (A. B)	(City)	(State)	(Zip Code)
(Street or P.O. Box)			
nt Dian	(Owner's	Signature)	
(Owner's Name - Please Print)			
(Street or P.O. Box)	(City)	(State)	(Zip Code)
(0000			
Diago Brint)	(Owner's	s Signature)	· · · · · · · · · · · · · · · · · · ·
(Owner's Name - Please Print)			
(Street or P.O. Box)	(City)	(State)	(Zip Code)
(Owner's Name - Please Print)	(Owner's	s Signature)	
(Owners rights rights )		(0	(Zip Code)
(Street or P.O. Box)	(City)	(State)	
INSTRUC	7 This form must be filed no la		of for the uncoming
<ol> <li>Criteria (1950).</li> <li>The claimant(s) must fill in the dates in paragraph 1 for the beginning and ending of the assessment year for which this waiver is sought.</li> <li>The claimant(s) must fill in the date in paragraph 2 for the beginning of the assessment year for which this waiver is sought.</li> <li>All claim and site names and Bureau of Land Management (BLM) serial numbers must be listed for the mining claims, mill sites, and tunnel sites for which the waiver is sought.</li> <li>All owners of the mining claims, mill sites, and tunnel sites and their addresses must be given.</li> <li>This waiver form must be signed by all the claimants or their designated agent, signed by all of the claimants with proper address given, must be submitted with this waiver.</li> </ol>	<ul> <li>recorded, or the waiver cannot be waiver for the assessment year 2 1999, you must qualify for and 1999, in the proper BLM State Off</li> <li>8. For all mining claims which recaffidavit of labor on or before the filling of this waiver. For all oth record a notice of intent to hold following the filling of this waiver</li> <li>9. Mill and tunnel sites may also be payment of the maintenance fee required to be filed by the Decemption.</li> </ul>	quire assessment work, the December 30th imme ther mining claims or sit on or before the Decem r. e listed upon this waive	you must record an ediately following the tes waived, you must aber 30th immediately or and be waived from hold for these sites is
NOTICE/BURDEN H	IOURS STATEMENT	E-conviraging to inform t	you that:
The Privacy Act of 1974, as amended, and the regulation in 43 CFR 2.48(d) provide that you be furnished the following information in connection with the information required by this certification of waiver from rental fees. AUTHORITY: 30 U.S.C. 28-28k; 43 U.S.C. 1201, 1457, 1740, and 1744; and 43	The Paperwork Reduction Act of 199 This information is being collected t for a waiver from the payment of \$1 established in 30 U.S.C. 28f and the response to this request is required	to allow the BLM to de 100 per mining claim o	or site maintenance fee
CFR 3830. <b>PRINCIPLE PURPOSE:</b> This information is to be used to verify that the owner(s) (claimants) of a mining claim has complied with 30 U.S.C. 28f and is entitled to perform assessment work in lieu of paying the maintenance fee for the mining claims listed on this form.	benefit. BLM would like you to know that you Federal agency-sponsored information OMB control number. Public reporting burden for this for hours) per response, including t	rm is estimated to ave	erage 20 minutes (.33
<b>ROUTINE USE:</b> (1)Adjudication of the claimant(s) certification of waiver from paying the maintenance fee otherwise required by 30 U.S.C. 28f. (2) Disclosure may be made to appropriate Federal agencies when location is made within the agency's geographic area of responsibility. (3) Information from the record and/or the record will be transferred to the appropriate Federal, State, or local agency, or a member of the public in response to a specific request for pertinent information. (4) Information may also be provided to the Department of Justice or in a proceeding before a court or adjudicative body; or to Federal, State, local or foreign agencies when needed for enforcement of civil or criminal codes or applicable regulations concerning title rights upon the public land.	maintaining data, and completing regarding this burden estimate. or Department of the Interior, Burea Information Collection Clearance Of St. N.W., Washington, D.C. 20240.	fice two-630, Mail	this form, to the U.S. Transform, to the U.S. Transf
<b>EFFECT OF NOT PROVIDING INFORMATION:</b> Disclosure of this information is required by 30 U.S.C. 28f and 43 CFR Part 3830 for those qualified claimants wishing to take the small miner waiver allowed. Failure to supply the information required in this form to support the claimants certification of waiver from payment of the otherwise required maintenance fees will result in the waiver being disallowed and the mining claims subject to forfeiture by BLM under 30 U.S.C. 28i.			

(Form 3830-2, page 2)

When Recorded Return Document to: MANTI 5192 Check here is this is a change of address. 2

Telephone:

×

E-mail address: _____


#### AFFIDAVIT OF PERFORMANCE OF ANNUAL WORK

HUENIX, ARIZ 1. State of Arizona, County of SS: BLM ç Ç Date 2. I (Name) 7 Stamp 3 3. Reside at (Address)  $\circ$ City ~ County State Zip 85 20

State Zip <u>8570</u> being duly sworn, depose and say that I am a citizen of the United States, more than eighted years of age, and that all of the facts set forth in this affidavit, subject to the provisions and penalties of 18 U.S.C. 1001 pertaining to the filing of false, fictitious, or fraudulent statements with the United States, are true and correct according to the best of my knowledge, information and belief. 4. Owner's name and address (If not shown in Items 1-3 above).

5. That I am personally acquainted with the mining claim(s). The work and improvements were made by and at the expense of the owner(s) of said claim(s). Said contiguous group of claims, listed on this document, are situated in the

Line No.	AMC NUMBER	CLAIM/SITE NAME	COUNTY RECORDER DATA (If available)	TWP	RNG	SEC
1	410301	Finch #3		13 N	3W	8
2	410308	Finch #4		13 N	3W	8
3	407672	Finch # 5		13 N	3w	8
4	407673	Finch #6		13 N	3W	8
5	410309	FINCH #7		13 N	3W	8
6	410310	Finch #8		13 N	31	8



# AFFIDAVIT OF PERFORMANCE OF ANNUAL WORK - page 2

9

10

•			BLM Date Stamp		PHOENIX. ARIZON	AUG 20 A IN	EN STORING
407674	Finch #9.			13 N	3W	058 m	
410312	Javelina		•	13 N	3W	18	
410311	Jack Rabbit			13 N	3W	18	
407665	Afache.	·		13 N	3W	18	

6. That between the dates starting at 12 o'clock noon on September 1, 20  $\underline{/2}$  and ending at 12 o'clock noon on September 1, 20  $\underline{/3}$  at least  $\underline{3000}$ ,  $\underline{-0}$  dollars worth of work and improvements were done and performed upon said claim(s) or upon one or more of a contiguous group of claims for the benefit of all, wholly or partly outside of a contiguous group of claims for the benefit of all, not including the location work.

7. That the following persons were employed to perform the work and improvements described herein: Rosce Holdomb, Keven Just, Edwin Colley, Doris Cally 8. That the improvements performed were: 9. Dated: Signature: SUBSCRIBED AND SWO TO before me, a Notary Public, this **Patrick Cort Nations Notary Public** Notary Public Pima County, Arizona My Comm. Expires 05-05-17 My Commission Expires 10 No. of Claims: 100 x \$10 =**Bureau of Land Management** Check No.: 524SC Init. **Arizona State Office** Receipt No.: 285 www.az.blm.gov 981

Form:	MC	F108
Revised	Jan.	2006
Р	age 3	2 of 2

This form is available from the Arizona Department of Mines & Mineral Resources and may be reproduced.

For BLM Use Only

# United States Department of the Interior Bureau of Land Management LANDS/RECREATION & PLANNING ONE N CENTRAL AVE PHOENIX, AZ 85004 -2203 Phone: 602-417-9200

Receipt

No:

2859817

Transaction #: 2945656 Date of Transaction: 08/20/2013

#### CUSTOMER:

DORIS H COLBY PO BOX 495

WINKELMAN, AZ 85292-0495 US

LINE #	QTY	DESCRIPTION	REMARKS	UNIT PRICE	TOTAL
1	1.00	,	WAV 2014 & POL 2013 (39)	- n/a -	390.00
	TOTAL: \$390.00				

PAYMENT INFORMATION									
1	AMOUNT:	390.00	POSTMARKED:	N/A					
	TYPE:	CHECK	RECEIVED:	08/20/2013					
	CHECK NO:	: 524							
		COLBY, DORIS H PO BOX 495 WINKELMAN AZ 85292-0495 US							

## REMARKS

This receipt was generated by the automated BLM Collections and Billing System and is a paper representation of a portion of the official electronic record contained therein.

## United States Department of the Interior Bureau of Land Management LANDS/RECREATION & PLANNING ONE N CENTRAL AVE PHOENIX, AZ 85004 -2203 Phone: 602-417-9200

Receipt

No:

2859817

Transaction #: 2945656 Date of Transaction: 08/20/2013

### CUSTOMER:

DORIS H COLBY PO BOX 495 WINKELMAN,AZ 85292-0495 US

LINE #	QTY	DESCRIPTION	REMARKS	UNIT PRICE	TOTAL
1	1.00	······································	WAV 2014 & POL 2013 (39)	- n/a -	390.00
			TOTA	AL:	\$390.00

PAYMENT INFORMATION						
1	AMOUNT:	390.00	POSTMARKED:	N/A		
	TYPE:	CHECK	RECEIVED:	08/20/2013		
	CHECK NO:	: 524				
		COLBY, DORIS H PO BOX 495 WINKELMAN AZ 85292-0495 US				

## REMARKS

This receipt was generated by the automated BLM Collections and Billing System and is a paper representation of a portion of the official electronic record contained therein.

orm 3830-2 Detober 2013)	UNITE ATES DEPARTMENT OF THE INTERIOR BUREAU OF LAND MANAGEMENT MAINTENANCE FEE WAIVER CERTIFICATION	Amc 407665 FORMAPPROVED 410305 OMB NO. 1004-0114 Expires: October 31, 2016
a	SEE INSTRUCTIONS ON PAGE 2 10/60	
The undersigned	waiver is filed for the assessment year beginning on September $1, 2014$ and ending on Sep and all related parties owned ten or fewer mining claims, mill, or tunnel sites located and maint eptember $1, 2014$ .	tember 1, $2015$ . ained on Federal lands in the United States

- The undersigned have performed the assessment work required by law for each mining claim listed prior to filing this waiver and understand that by filing this form, the undersigned must file an affidavit of assessment work with the Bureau of Land Management (BLM) by the December 30th following the filing of this waiver.
- The undersigned understand that if the assessment work obligation has not yet come due under 30 U.S.C. 28 (for those claims in their first assessment year only), a notice of intent to hold reciting this condition must be recorded by the December 30th following the filing of this waiver.
  - The undersigned understand that mill and tunnel sites may also be listed on this waiver and be waived from payment of the maintenance fee, and that a notice of intent to hold for these sites is required to be filed with the BLM by the December 30th following the filing of this waiver.
- The undersigned understand and acknowledge that pursuant to 43 U.S.C. 1212 and 18 U.S.C. 1001, the filing or recording of a false, fictitious, or fraudulent document with the BLM may result in a fine of up to \$250,000, a prison term not to exceed five years, or both.

. The mining claims, mill or tunnel sites for which this waiver from payment of the maintenance fees is requested are:

CLAIM OR SITE NAME	BLM RECORDATION SERIAL NUMBER
ROSE	407686
Plumouth	407679
Plymouth #2	407680
Plymouth #3	407681
Plymouth # 4	407682
Plumouth #5	407683
Plymouth #6	407684
Plymouth #7	407685
Finch	407671
O.Finch #2	410306

The owner(s) (claimants) of the above mining claims and sites are:

F

-

(Owner's Name - Please Print)	(Owner)	's Signature)
(Owner's Mailing Address)	(City)	(State) (Zip Code)
P.O. BOX 495	WinkelmAn	1Az 85192
DOMAID E, Holcomb JR (Owner's Name - Please Print)	(Owner"	s Signature)

(Owner's Mailing Address)	(City)	(State) (Zip Code)
		AZE AUG
	· · · · · · · · · · · · · · · · · · ·	So So
(Owner's Name - Please Print)	(Owne	r's Signature)
		RIA
(Owner's Mailing Address)	(City)	(Zip Code)
***************************************	*****	A 5 G
(Owner's Name - Please Print)	(Owne	r's Signature)
(Owner's Mailing Address)	(City)	(State) (Zip Code)
Continued on 1980e 2) 5/	68 12 2014	NWI
	KR 12 2014	NW 1 9/231

<b>t</b>			. 6.			
	(Owner's Name - Please Print)				(Owner's Signature)	
	(Owner's Meiling Address)		in an	(City)	(State)	(Zip Code)
					, and and be and has see an	and the part on per the part and and
	(Owner's Name - Please Print)				(Owner's Signature)	
	(Owner's Mailing Address)			(City)	(Ștate)	(Zip Code)
~~~~~	****	***	****			******
	(Owner's Name - Please Print)				(Owner's Signature)	
***	(Owner's Mailing Address)		· · · · · · · · · · · · · · · · · · ·	(City)	(State)	(Zip Code)
	(Owner's Name - Please Print)			****		
······································					(Owner's Signature)	
	(Owner's Mailing Address)	· · ·		(City)	(State)	(Zip Code)

wingly and willfully to make to any department or agency of the United States any alse, fictitious or fraudulent statements or representations as to any matter within its jurisdiction.

INSTRUCTIONS

This certification is made under the provisions of 43 U.S.C. § 1744 and 30 U.S.C. §28-28k and the regulations thereunder (43 CFR Part 3830).

The claimant(s) must fill in the dates in paragraph 1 for the beginning and ending of the assessment year for which this waiver is sought. The claimant(s) must fill in the date in paragraph 2 for the beginning of the assessment year for which this waiver is sought.

All claim and site names and BLM serial numbers must be listed for the mining claims, mill sites, and tunnel sites for which the waiver is sought. All owners of the mining claims, mill sites, and tunnel sites and their addresses must be given.

This waiver form must be signed by all the claimants or their designated agent, in original form. If an agent is designated, a notarized designation of agent, signed by all of the claimants with proper address given, must be submitted with this waiver. This form must be filed no later than September 1st for the upcoming assessment year in the BLM State Office where the mining claims or sites are

recorded, or the waiver cannot be granted by the BLM. (Example: To obtain a waiver for the assessment year 2012, which begins on September 1, 2011, you must qualify for and file for a waiver no later than September 1, 2011, in the proper BLM State Office.)

For all mining claims which require assessment work, you must record an affidavit of labor on or before the December 30th immediately following the filing of this waiver. For all other mining claims or sites waived, you must record a notice of intent to hold on or before the December 30th immediately following the filing of this waiver.

Mill and tunnel sites may also be listed on this waiver and be waived from payment of the maintenance fee. A notice of intent to hold for these sites is required to be filed by the December 30th following the filing of this waiver.

FOR OFFICIAL USE ONLY

When Recorded Return Document to: Donald EHOIC-OMB Tr. P.O. BOX 495- WINKO/MAN, AZ. SSI92 Check here is this is a change of address. Telephone: E-mail address:	2014-0038708 ADL 08/26/2014 0 :40 PM Page: 1 of 2 Leslie M. Hoffman OFFICIAL RECORDS OF YAVAPAI COUNTY \$15.00 DORIS COLBY
E-mail address:	

	AFFIDAVIT OF PERFORMANCE OF ANNUAL WORK			_		
${\not \to}$	1. State of Arizona, County of VIVIPJI ss: 2. I (Name) Donald & Holcomb Ar.	BLM Date	PHOENIX.	IN AUG 27	M AZ STA	
	3. Reside at (Address) 4244 Tropal Malay pille, A. P. O. Boh 495 City Winkelman County Linal	Stamp	ARIZONA	A 10: 40	IVED ATE OFFICE	
	State Signed State					

5. That I am personally acquainted with the mining claim(s). The work and improvements were made by and at the expense of the owner(s) of said claim(s). Said contiguous group of claims, listed on this document, are situated in the

Line	AMC	CLANNOITE NAME	COUNTY RECORDER		, Arizona.	
No.	NUMBER	CLAIM/SITE NAME	DATA (If available)	TWP	RNG	SE
1	407684	Rose_		13 N	3W	1
2	407679	Plymouth		13 N	3W	8
3	407680	PIV mouth #2	-	13 N	3W	8
4	407681	Plymouth #3		13 N	3W	8
5	407682	Plymouth #4		IBN	3W	8
6	407683	Plymouth #5		13 N	3W	8

21

the scharmen has been get

KAm

AUG. 2 8 2014

* Donald E, Holcomb Jr.

~

RECORDERS MEMO: LFGIBILITY QUESTIONABLE FOR GOOD REPRODUCTION Form: MCF108 Revised Jan. 2006 Page 1 of 2

			BLM Date Stamp		2014 AUG 27 A
• •		, , , , , , , , , , , , , , , , , , ,			ATE OFFICE
7 8	407684 Ply mouth 407685 Ply mouth	AT A	·	13 N 13 N	34/ 8 34/ 8
9	407671 Finch 410306 Finch	#2		13 N 13 N	3W 8 3W 8

6. That between the dates starting at 12 o'clock noon on September 1, 20 $\underline{/3}$ and ending at 12 o'clock noon on September 1, 20 $\underline{/4}$ at least \$ 5, 2.35 dollars worth of work and improvements were done and performed upon said claim(s) or upon one or more of a contiguous group of claims for the benefit of all, wholly or partly outside of a contiguous group of claims for the benefit of all, not including the location work.

	Develd Holcomb
7. That the following persons were employed to perform	the work and improvements described herein: Donald Holcomb J F, Albert Heck, Pamela Martinez, Edward Martinez ; Noperi, Anthony Norpi
Dominik Martinez, Katelyn Carl, Lyns	; Noperi, Anthony Norpi
8. That the work and improvements performed were:	athering random Samples Sending samples Traction, Purchaced Proto type Equip.
to Chemist for complex ore ex-	Iraction, Purchaced Proto type Equip.
Road work, Brush trimed.	
9. Dated 8-26-2014 Signature:	And And Hell
SUBSCRIBED AND SWORN TO before me, a Notary	Public, this day of f1/1/1/17 20_1 4
By: Drald E Halcomb Notary Public _ Alle PM	OFFICIAL SEAL JOANN JORDAN Hotary Public - State of Arizona YAVAPAI COUNTY My Comm. Expires Feb. 7, 2018
My Commission Expires	1.711.8
	No. of Claims: $/O$ x $10 = /00$
Bureau of Land Management	Check No.: <u>CC</u> Init. <u>SC</u>
Arizona State Office www.az.blm.gov	Receipt No.: 3// 3736
······	For BLM Use Only
RECORDERS MEMO: LEGIBILITY QUESTIONABLE FOR GOOD REPRODUCTION	Form: MCF108 Revised Jan. 2006 Page 2 of 2

United States Department of the Interior Bureau of Land Management LANDS/RECREATION & PLANNING ONE N CENTRAL AVE PHOENIX, AZ 85004 -2203 Phone: 602-417-9200

past p		(Losea Marcun	in the p	
	AUG	28	2014	Receipt
BY:		R	ion.	p-

No:

3113736

Transaction #: 3205466 Date of Transaction: 08/27/2014

CUSTOMER:

DONALD HOLCOMB PO BOX 495 WINKELMAN,AZ 85192-0011 US

LINE #	QTY	DESCRIPTION	REMARKS	UNIT PRICE	TOTAL		
1	1.00	LOCATABLE MINERALS / MINING CLAIMS- NOT NEW-UNADJUD,ONE AUTH NO. ONLY / MINING CLAIM MONEY RECEIVED CASES: AMC407686/\$100.00	WAIVER 2015	- n/a -	100.00		
	TOTAL: \$100.00						

	PAYMENT INFORMATION							
NOTE: It	NOTE: Items will appear on credit card statement as "Bureau of Land Mgmt CO".							
1	AMOUNT:	INT: 100.00 POSTMARKED: N/A						
	TYPE:	CREDIT CARD	RECEIVED:	08/27/2014				
		COLBY, DORIS PO BOX 495 WINKELMAN AZ 85192-0011 US						
		XXXXXXXXXXX9958	AUTH CODE:	121811				
	NAME ON CARD:	DORIS COLBY						
EXPIRES: 10/2016								
	SIGNATURE:							

REMARKS

This receipt was generated by the automated BLM Collections and Billing System and is a paper representation of a portion of the official electronic record contained therein.

Form 38:30-2 (October 2013)				Amc 353275 407665 FORMAPPROVED 410305 OMB NO. 1004-0114 Expires: October 31, 2016
-	SEE INSTRUCTIONS ON PAGE 2	10	15C	-
This small miner The undersigned	waiver is filed for the assessment year beginning on September 1, $\underline{144}$ and all related parties owned ten or fewer mining claims , mill, or tunnel	and sites loc	ending on Se ated and mai	eptember 1, _/.5 intained on Federal lands in the United States

of America on September $1\frac{2014}{2014}$. The undersigned have performed the assessment work required by law for each mining claim listed prior to filing this waiver and understand that by filing this form, the undersigned must file an affidavit of assessment work with the Bureau of Land Management (BLM) by the December 30th following the filing of this waiver. The undersigned understand that if the assessment work obligation has not yet come due under 30 U.S.C. 28 (for those claims in their first assessment year only), a notice of intent to hold reciting this condition must be recorded by the December 30th following the filing of this waiver.

The undersigned understand that mill and tunnel sites may also be listed on this waiver and be waived from payment of the maintenance fee, and that a notice of intent to hold for these sites is required to be filed with the BLM by the December 30th following the filing of this waiver.

The undersigned understand and acknowledge that pursuant to 43 U.S.C. 1212 and 18 U.S.C. 1001, the filing or recording of a false, fictitious, or fraudulent document with the BLM may result in a fine of up to \$250,000, a prison term not to exceed five years, or both.

The mining claims, mill or tunnel sites for which this waiver from payment of the maintenance fees is requested are:

CLAIM OR SITE NAME	BLM RECORDATION SERIAL NUMBER
Chippewa	WRONG V 3724149 3.53275
SIOUX	WRONG 2724148 353275
BUCK	407667
Butte	407668
Charoekee	407669
HOPI	407677
NaVaJo	407678
BIJCHFOOT	407666
· Flour Gold #8	407676
10. DOC	410305
The owner(s) (claimants) of the above mining claims and sites are:	
MARY NORA HAGAN LARMAN (Owner's Name - Please Print)	Doris H. Calley agent (Owner's Signature)
310 KRUGPS Rd KRUGErville	KRUGERVILLE DENTED TX 76227
(Owner's Mailing Address)	(City) (State) (Zip Code)
Dons # ColbX	Dores H. Caller
(Owner's Name - Please Print)	(Owner's Signature)
P. O. Box 495	WINKE/Man 42 85192
(Owner's Mailing Address)	(City) (State) (Zip Code)
	NIX UG S SEC
(Owner's Name - Please Print)	(Owner's Signature)
(Owner's Mailing Address)	(City) (Zip Code)
(Owner's Name - Please Print)	(Owner's Signature)
(Owner's Mailing Address)	(City) (State) (Zip Code)
(Continued on name 2) SEP BY: #	12 2014 12 2014 21/23, 1/2

	÷					ş
(Owner's Name - Please Print)				(Owner's Sig	mature)	े. स
				(~ mint 0 bli	marato	•
(Owner's Mailing Address)	 	<u></u>	(City)		(Deater)	101
****************	*****				(State)	- (Zip Code
(Owner's Name - Please Print)			1. I	(Owner's Sig	nature)	
(Owner's Mailing Address)		-	(City)		(State)	(Zip Code
		****	*********			
(Owner's Name - Please Print)				(Owner's Sign	ature)	
			(City)		(5)4-4+>	
(Owner's Mailing Address)			((State)	(Zip Code)
(Owner's Mailing Address)			*******	********		
	• • • • • • • •		****	******		
(Owner's Mailing Address) (Owner's Name - Please Print)	18 ani in 94 ani an 	·····		(Owner's Sign	Atura)	
				(Owner's Sign	ature)	
			(City)	(Owner's Sign	ature) (State)	(Zip Code)

INSTRUCTIONS

This certification is made under the provisions of 43 U.S.C. § 1744 and 30 U.S.C. §28-28k and the regulations thereunder (43 CFR Part 3830).

The claimant(s) must fill in the dates in paragraph 1 for the beginning and ending of the assessment year for which this waiver is sought. The claimant(s) must fill in the date in paragraph 2 for the beginning of the assessment year for which this waiver is sought.

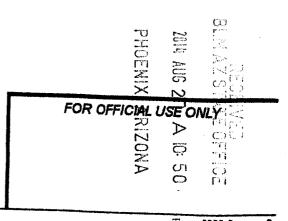
All claim and site names and BLM serial numbers must be listed for the mining claims, mill sites, and tunnel sites for which the waiver is sought. All owners of the mining claims, mill sites, and tunnel sites and their addresses must be given.

This waiver form must be signed by all the claimants or their designated agent, in original form. If an agent is designated, a notarized designation of agent, signed by all of the claimants with proper address given, must be submitted with this waiver.

This form must be filed no later than September 1st for the upcoming assessment year in the BLM State Office where the mining claims or sites are recorded, or the waiver cannot be granted by the BLM. (Example: To obtain a waiver for the assessment year 2012, which begins on September 1, 2011, you must qualify for and file for a waiver no later than September 1, 2011, in the proper BLM State Office.) For all mining claims which require assessment work, you must record an affidavit of labor on or before the December 30th immediately following the

filing of this waiver. For all other mining claims or sites waived, you must record a notice of intent to hold on or before the December 30th immediately

Mill and tunnel sites may also be listed on this waiver and be waived from payment of the maintenance fee. A notice of intent to hold for these sites is required to be filed by the December 30th following the filing of this waiver.



		(1,1,1,1,1,1,1,1,1,1,1,1,1,1,1,1,1,1,1,		553215
When Recorded Return Docume <u>Mary N. Larma</u> <u>Doris H. Colby</u> <u>P.D. Box 495</u> <u>Win Kelman Az. 851</u> Check here is this is a change Telephone: E-mail address:	92		OF YAVAPAI COU	Page: 1 of 2 407665 NTY \$15.00 HIN \$10305 HIN \$107665

AFFIDAVIT OF PERFORMANCE OF ANNUAL WORK		·			
1. State of Arizona, County of <u>Yarapai</u> ss: 2. I (Name) <u>Mary N. Larman</u> 3. Reside at (Address) <u>3/D Kroger Roacl</u> City <u>Krogerville</u> county <u>Denton</u>	BLM Date Stamp	PHOENIX, ARIZON	201 A C2 3UN ¹¹ 10:	RECEIVED BLMAZSTATE OFF	
State $\overline{[X]}$ Zip $\overline{[16227]}$ being duly sworn, depose and say that I am eighteen years of age, and that all of the facts set forth in this affidavit, subj U.S.C. 1001 pertaining to the filing of false, fictitious, or fraudulent statement correct according to the best of my knowledge, information and belief. 4. Owner's name and address (If not shown in Items 1-3 above).	ect to the	≫ of the U provisi	ons and	d penalties d	of 18

5. That I am personally acquainted with the mining claim(s). The work and improvements were made by and at the expense of the owner(s) of said claim(s). Said contiguous group of claims, listed on this document, are situated in the f

Ċ	≥}[per Basin	_ (optional) Mining District; _			County,	Arizona.	
[Line No.	AMC NUMBER	CLAIM/SITE NAME	COUNTY R DATA (If av		TWP	RNG	SEC
	1	353276	Chippewa	37z	4147	13N	3W	17-18
		353275		372	4148	13N	3W	17-18
	3	407667	BUCK			13N	3W	11
	4	407668	Butte			13N	3W	17
	5	407669	Chareokee			13N	3W	18
	6	407677	Hopi			13N	.3W	17



Form: MCF108 Revised Jan. 2006 Page 1 of 2

AFFIDAVIT OF PERFORMANCE OF ANNUAL WORK - page 2

A

RECORDERS MEMO: LFGIBILITY QUESTIONABLE FOR GOOD REPRODUCTION			BLM Date Stamp	4 AUG 27 A ID: DENIX, ARIZON		RECEIVEN
7	407678	Navajo		13N	30	18
8	407666	Black foot		13N	3W	18
9	407676	Flour Gold 8		13N	3W	18
10	410305	Doe		13N	3W	17-18

6. That between the dates starting at 12 o'clock noon on September 1, 20 _____ and ending at 12 o'clock noon on September 1, 20 _____ at least $\frac{5}{2}$ $\frac{2}{3}$ _____ dollars worth of work and improvements were done and performed upon said claim(s) or upon one or more of a contiguous group of claims for the benefit of all, wholly or partly outside of a contiguous group of claims for the benefit of all, not including the location work.

7. That the following persons were employed to perform	the work and improvements described herein: Jerry MCCown K, Donald Holcomb JR. Ramela Martinez, Eclward
Martinez, Dominik Martinez, Katelyn Carl, Ly	nsi Noperi, Anthony Noperi
8. That the work and improvements performed were: \underline{R}	
Random Samples, Sending Sampl	es to Chemist for complex ORE
Extraction, Purchace of Pro	
9. Dated: 8-26-14 Signature:	n. Farman Hy
SUBSCRIBED AND SWORN TO before me, a Notary F	Public, this ToTA day of August 20/4/
purposish alburgs attorney in face	+ Wind proved to mieras such.
Notary Public TEUND Drdcn	OFFICIAL SEAL
The second for the second seco	JOANN JORDAN
My Commission Expires 2 / / / 201 8	My Comm. Expires Feb. 7, 2018
	No. of Claims: $20 \times 10 = 200$
Bureau of Land Management Arizona State Office	Check No.: <u>CC</u> Init. <u>SC</u>
www.az.blm.gov	Receipt No.: 311.3745
At .	For BLM Use Only
Dosin H. Colley, alloseny in	fact for Form: MCF108
Doris H. Colley, attoremy in Mary n. Sarman	Revised Jan. 2006 Page 2 of 2
MANA IL OPVIININ	

LIMITED POWER OF ATTORNEY

I, Mary Nora Hagan Larman, 310 Kruger Rd., Krugerville, Denton County, Texas 76227 do hereby give Doris Hagan Colby my power of attorney to make all decisions on mineral rights on my mining claims in Copper Basin, Yavopai County, Arizona which is in my name: Mary Nora Hagan Larman.


Mary non Hogen Lorman

Mary Nora Hagan Larman

State of Texas

County of Denton

Subscribed and sworn to before me this 8 day of August, 2013 by MAny Nona Hagan



Notary Public

WHY AUG 27 A 10: 5; PHOENIX, ARIZONA 2014 AUG 27 L.M.M.Z.

United States Department of the Interior ⁶ Bureau of Land Management LANDS/RECREATION & PLANNING ONE N CENTRAL AVE PHOENIX, AZ 85004 -2203 Phone: 602-417-9200

		a ₫.		
	AUG 28	2014	Receipt	
N N	Ru	N		
	No:		3	113745

Transaction #: 3205476 Date of Transaction: 08/27/2014 CUSTOMER: MARY LARMAN 310 KRUGER RD KRUGER VILLE,TX 76227-9534 US

LINE #	QTY	DESCRIPTION	REMARKS	UNIT PRICE	TOTAL
1	1.00	LOCATABLE MINERALS / MINING CLAIMS- NOT NEW-UNADJUD,ONE AUTH NO. ONLY / MINING CLAIM MONEY RECEIVED CASES: AMC353276/\$100.00		- n/a -	100.00
			ΤΟΤΑ	AL:	\$100.00

	PAYMENT INFORMATION					
NOTE: It	OTE: Items will appear on credit card statement as "Bureau of Land Mgmt CO".					
1	AMOUNT:	100.00	POSTMARKED:	N/A		
	TYPE:	CREDIT CARD	RECEIVED:	08/27/2014		
		LARMAN, MARY 310 KRUGER RD KRUGERVILLE TX 76227-9534 US				
		XXXXXXXXXXX9958	AUTH CODE:	122219		
	NAME ON CARD:	DORIS COLBY				
	EXPIRES:	10/2016				
	SIGNATURE:					

REMARKS

This receipt was generated by the automated BLM Collections and Billing System and is a paper representation of a portion of the official electronic record contained therein.

,				pmc4076	65
*		D STATES OF THE INTERIOR		Amc 4103	Second Street
Form 3830-2		ND MANAGEMENT	1.0	FORM APPROVED	
(September 2010)	BUREAU OF LA		Į.	(A) FORM APPROVEL OMB NO. 1004-011	
	MAINTENANCE FEE	NAIVER CERTIFIC	ATION	Expires: August 31, 20	
y	SEE INSTRUC	TIONS ON PAGE 2		Amc 353	
	and the second				
2. The undersigned an United States of Am	d all related parties owned there is a construction of the sector of the	en or fewer mining clai	ms, mill, or tunnel	And ending on September 1, <u>3013</u> sites located and maintained on Federal lands	
 The undersigned have filing this form, an at a the undersigned un	ve performed the assessmen affidavit of assessment work derstand that if the assessme y), a notice of intent to hold derstand that mill and tunne at to hold for these sites is re derstand and acknowledge t	t work required by law must be recorded by the nt work obligation has reciting this condition l sites may also be liste quired to be recorded to hat pursuant to 43 U.S.	ne December 30th f not yet come due u must be recorded b d upon this waiver by the December 30 C. 1212 and 18 U.S	im listed prior to filing this waiver and under ollowing the filing of this waiver. nder 30 U.S.C. 28 (for those claims in their fi y the December 30th following the filing of the and be waived from payment of the maintena th immediately following the filing of this wa .C. 1001, the filing or recording of a false, fic 250,000, a prison term not to exceed five year	rst nis waiver. nce fee, and niver. stitious, or
	mill or tunnel sites for which	h this waiver from payr		ance fees is requested are:	
	CLAIM OR SIT	ENAME		BLM RECORDATION SERIAL NUM	BER
1. Rose			/	407686	
2. PIVMA	uth			407679	
3. Plyman	176#2			407680	
4. Pluma	1+1#3	******		417681	
5. Phy man	D #4			1107682-	
6 Philippi	T. #5			701000	
- TY MOU	The HI			407683	
- Fly meu	Thate			407684	
SALY MOU	The AT /			407685	
9. Finch				407671	
10. FINCH	#2			400306 410	204
	N. 64 N. 11 N.	4	86		
	s) of the above mining claims		1 1.1	Alla Quall in making Al	- P
- MICHELE D	ONALD E. HOLCOME Dwner's Name - Please Print)	JK.	NICh	I Van Quathern on behalf ((Owner's Signature)	<u>J+</u>
	LEANDRO		DONAL	DE. HOLCOMB, JR as his	
12000	(Street or P.O. Box)		attor		
MESA	47	55708			,
(City)	(State)	(Zip Code)	E S	Sel .	
			Laborator Berrar	P N B	
(Ov	wner's Name - Please Print)			(Owner's Signature)	
				EN NG ARE	
	(Street or P.O. Box)			X υ Sig	
				AT AT	
(City)	(State)	(Zip Code)		AZ STATE OFFI AUG 31 P 2: ENIX, ARIZON	
				P S T	
	wner's Name - Please Print)	a fall fan de ste ste sense fan de fan sense fan de fan sense fan de fan sense fan de fan sense fan sense fan s		(Owner's Signature)	
				11	n
	(Street or P.O. Box)		ENT	ERED INTO COMPUTER	Y
(City)	(State)	(Zip Code)		and the present of the state of	
(Continued on page 2)		•	This com	rective waiver was fiked	
			prior to	Essuance of a Notice	
			Waiver	is now acceptable.	

Form	383	0-2	
(Cant	amh	~ 20	10

UN STATES DEPARTME F THE INTERIOR BUREAU OF LAND MANAGEMENT

MAINTENANCE FEE WAIVER CERTIFICATION

SEE INSTRUCTIONS ON PAGE 2

0/50

AMCH0766 Amc 41030 FORM APPROVED OMB NO. 1004-0114 Expires: August 31, 2013 353275 Ame-

1. This small miner waiver is filed for the assessment year beginning on September 1, 2012 and ending on September 1, 2013

2. The undersigned and all related parties owned ten or fewer mining claims, mill, or tunnel sites located and maintained on Federal lands in the United States of America on September 1, 2017.

3. The undersigned have performed the assessment work required by law for each mining claim listed prior to filing this waiver and understand that by filing this form, an affidavit of assessment work must be recorded by the December 30th following the filing of this waiver.

4. The undersigned understand that if the assessment work obligation has not yet come due under 30 U.S.C. 28 (for those claims in their first assessment year only), a notice of intent to hold reciting this condition must be recorded by the December 30th following the filing of this waiver.

5. The undersigned understand that mill and tunnel sites may also be listed upon this waiver and be waived from payment of the maintenance fee, and that a notice of intent to hold for these sites is required to be recorded by the December 30th immediately following the filing of this waiver.

6. The undersigned understand and acknowledge that pursuant to 43 U.S.C. 1212 and 18 U.S.C. 1001, the filing or recording of a false, fictitious, or fraudulent document with the Bureau of Land Management may result in a fine of up to \$250,000, a prison term not to exceed five years, or both.

7. The mining claims, mill or tunnel sites for which this waiver from payment of the maintenance fees is requested are:

	CLAIM OR SITI	E NAME		BLM RECORDATION SERIAL NUMBER
1. Pose		·	1	407686
2. Plymouth	/			407679
3. Ply mouth	#2	· · ·		407680
4. Ply mouth	#3			407681
5. Ply mouth	#4			407682
6. PV mouth	47.5			402683
7. PIV mouth	#6			407684
8. Phy mouth	ボフ			407685
9. Finch				407671
10. FINCH #	2			400306 410306
·		1 -	 Donald attorn	Van Quathom On behalf of (Owner's Signature) > E. HOLCOMB, JR as his ey.
(City)	(State)	(Zip Code)		·····
· · · · · · · · · · · · · · · · · · ·				19 28 E
(Owner's N	Name - Please Print)			(Owner's gnature)
(Stre	et or P.O. Box)	·····	•	× 3 Sicc
(City)	(State)	(Zip Code)		ARIZON
(Owner's N	lame - Please Print)		· .	(Owner's Signature)
(Stre	et or P.O. Box)		ENTE	RED INTO COMPUTER
(City)	(State)	(Zip Code)	<u></u>	
(Continued on page 2)				

		-0	2	<u> </u>
NOTICE OF INTENTION TO HOLD MINING CLAIMS/SITES When Recorded Return Document to: $\begin{array}{cccccccccccccccccccccccccccccccccccc$	BLM Date Stamp	OENIX, ARIZONA	AUG 31 P 12: 36	AZ STATE OFFICE
E-mail Address				

I (We) intend to hold the claims(s) and/or site(s) listed below for the calendar year 20____, and I (We) have filed or will file a Notice of Intent to Hold in the county where the claim (s) is located.

- Reason for filing a Notice of Intent to Hold in the county where the claim (s) is located.
 Reason for filing a Notice of Intent to Hold instead of an assessment work filing (check one):
 Maintenance fee was paid to maintain claim(s) during <u>this</u> assessment year.
 Mill or tunnel sites.
 Claim(s) was located during the current assessment year.

BLM has deferred assessment work (attach copy of decision granting deferment, or pending petition for deferment including date petition was filed.)

Line No.	AMC NUMBER	CLAIM/SITE NAME	COUNTY RECORDER DATA (If available)	TWP	RNG	SEC
- 1	407686	Rose		BN	3W	17
2	407679	Plymouth		13N	3W	B
3	407680	Plymouth#2		13N	3W	8
4	407681	Ply mouth #3		131	3W	8
5	40768Z	Plymouth#4		13N	3W	8
6	407683	Plymouth#5		13N	3W	8
7	407684	Plymouth#6		13N	3W	8
8	407685	Plymouth #7		13N	3W	8
9	407671	Finch		13N	3W	8
10	410306	Finch#2		13N	3 W	б

Form: MCF110 Revised Jan.2006 Page 1 of 2

	NOTICE OF INTENTION TO HOLD MINING CLAIMS	S/SITES			
	page 2	•			BLM
	•		BLM		
			Date	ENI	
		•	Stamp	X	
				ARI -	DIFE
				ZO	
		· · · · ·		<u> </u>	
					-
		•			
•	1. State of Arizona, County of <u>Yava Pai</u>				
	2.1 (Name) Donald E. Holce	omb J	<u>R</u>		
	2 Baside at (Address) 330 S. Lea.			<u> </u>	
		State AZ	zip <u>85208</u>	being duly sv	vorn, depose and
	City <u>NESA</u> County say that I am a citizen of the United States, more tha notice, subject to the provisions and penalties of 18 t		are of one that all	of the facts se	
	notice, subject to the provisions and penalties of 18 to statements with the United States, are true and corre	ect according t	the best of my k	knowledge, info	rmation and bellef.
	4. Owner's name and address (If not shown in Items				
	4. Owner's name and address (in hot shown in here)				
		and here	en h.h.Al	1 Donuil	Halcomb Ir.
	5. Dated: 8-31-12 Signature: Michel Van (<u>VIATTANY</u>	on binay	Dervice	TIU(IAIR), St.
	as his attent	0			·
		No. of Cla	aims: <u>10</u>	_ x \$10 =	
	Bureau of Land Management		<u>491</u>		<u> </u>
	Arizona State Office .vww.az.blm.gov	Receipt No	n: 2646	964	
		For BLM U			
		L			
	Suan L before me and	l'un m	y presen	ee this	3/2
	Juan L Defor mens		A P - So		
	lay of august, 2012 by M	Tichelle	Van Que	athem	2
G	and of a	a	-2_		
		2 /2	2		
		-70			
	ATTEN	OFFICIAL			Form: MCF110
	A CONTRACTOR OF	CRIS BAF NOTARY PUBLIC - SI	ate of Arizona		Revised Jan. 2006
		PINAL COL My Comm. Expires	iuly 20, 2014		Page 2 of 2
	b and the second s		1		

B: 4902 P: 195 Leslie M. Hoff ADL OFFICIAL RECORD YAVAPAI COUNTY 2012-0048403 DONALD HOLCOMB \$15,00 When Recorded Return Documen B: 4902 P: 195 \$15.00 Page: 08/28/2012 03:48:48 PM ADL flankter frakver fan kan frakver frankres fan de fra Check here is this is a change of address. Telephone: 1480-907-E-mail address: AFFIDAVIT OF PERFORMANCE OF ANNUAL WORK PHOENIX, ARIZONA 1. State of Arizona, County of SS: BLM N2. I (Name) Date On Stamp 3. Reside at (Address) Misa County Maricopa City 0 2. Zip 85208 being duly sworn, depose and say that I am a citizen of the United States, more than State eighteen years of age, and that all of the facts set forth in this affidavit, subject to the provisions and penalties of 18 U.S.C. 1001 pertaining to the filing of false, fictitious, or fraudulent statements with the United States, are true and correct according to the best of my knowledge, information and belief. 4. Owner's name and address (If not shown in Items 1-3 above). 5. That I am personally acquainted with the mining claim(s). The work and improvements were made by and at the expense of the owner(s) of said claim(s). Said contiguous group of claims, listed on this document, are situated in the m (optional) Mining District; County, Arizona. AMC COUNTY RECORDER Line CLAIM/SITE NAME NUMBER TWP RNG SEC DATA (If available) No. 2 3 4 5

A DONALD É, HOLCOMB

6

Form: MCF108 Revised Jan. 2006 Page 1 of 2

AFFIDAVIT OF PERFORMANCE OF ANNUAL WORK – page 2

<u>C</u> **QENIX, ARIZONA** AUG. BLM Date Stamp μ

ADL

5: 4902 P: 195 \$15.00 Page: 2 of 3 2012-0048403

- 7	407684 Ply mouth #6	13N 3W 8
8	407685 0/V mouth 7	13N 3W 8
9	407671 Finch	13N 3W 8
10	410306 Finch#2	13N 3W 8

6. That between the dates starting at 12 o'clock noon on September 1, 20 _____ and ending at 12 o'clock noon on September 1, 20 _____ at least \$ <u>(000</u>, <u>100</u> _____ dollars worth of work and improvements were done and performed upon said claim(s) or upon one or more of a contiguous group of claims for the benefit of all, wholly or partly outside of a contiguous group of claims for the benefit of all, not including the location work.

re employed to perform the work and improvements described herein 7. That the following persons we ,Edwara martines More Holcom Japan Chris 8. That the work were: 9. Dated: 8-28-12 Signature: Public, this SUBSCRIBED NORN TO before me, a Notar dav ND SI Bv: OFFICIAL SEAL JOANN JORDAN Notary Public NOTARY PUBLIC - ARIZONA YAVAPAI COUNTY My Comm. Expires Feb. 7, 2014 Viv Commission Expires No. of Claims: x \$10 =1 DDCheck No.: 49 **Bureau of Land Management** Init. Arizona State Office Receipt No.: 2646964 www.az.blm.gov For BLM Use Only

Form: MCF108 Revised Jan. 2006 Page 2 of 2

	•
Form	3830-2
(Sonte	mber 2010)

STATES DEPARTME F THE INTERIOR BUREAU OF LAND MANAGEMENT

MAINTENANCE FEE WAIVER CERTIFICATION

FORM APPROVED OMB NO. 1004-0114 Expires: August 31, 2013 410305

Owner's Signature

(Owner's Signature)

(Owner

AMC 33 3212

4071.65

SEE INSTRUCTIONS ON PAGE 2

- This small miner waiver is filed for the assessment year beginning on September 1, 2012 and ending on September 1, 2013. 1.
- 2. The undersigned and all related parties owned ten or fewer mining claims, mill, or tunnel sites located and maintained on Federal lands in the United States of America on September 1, 2012.

3. The undersigned have performed the assessment work required by law for each mining claim listed prior to filing this waiver and understand that by filing this form, an affidavit of assessment work must be recorded by the December 30th following the filing of this waiver.

- 4. The undersigned understand that if the assessment work obligation has not yet come due under 30 U.S.C. 28 (for those claims in their first assessment year only), a notice of intent to hold reciting this condition must be recorded by the December 30th following the filing of this waiver.
- 5. The undersigned understand that mill and tunnel sites may also be listed upon this waiver and be waived from payment of the maintenance fee, and that a notice of intent to hold for these sites is required to be recorded by the December 30th immediately following the filing of this waiver.
- 6. The undersigned understand and acknowledge that pursuant to 43 U.S.C. 1212 and 18 U.S.C. 1001, the filing or recording of a false, fictitious, or fraudulent document with the Bureau of Land Management may result in a fine of up to \$250,000, a prison term not to exceed five years, or both.

7. The mining claims, mill or tunnel sites for which this waiver from payment of the maintenance fees is requested are:

CLAIM OR SITE NAME	BLM RECORDATION SERIAL NUMBER
1. ChippEwa AMC 353276 Dec Por	3724147 353276
2 SIOUX	-3 72 4148 353275
3. Buck	407667-
4. Butte	4076681
5. Chareokee	4076694
6. Hopi	407677
7. Navajo	407678
* Black foot	407666-
9. Flour Gold # Shiphing and theman	7407676
10. Doc	\$410305

The owner(s) (claimants) of the above mining claims and sites are:

wner's Name - Please Print) PUDEr KA (Owner's Name - Please Print)

(State)

(Zip Code)

(Street or P.O. Box)

(City)

(City)

(Continued on page 2)

(Owner's Name - Please Print)

(Street or P.O. Box)


ered into Co (State) 483 entered

(Owner's Name - Please Print)	· .	(Own	er's Signature)	
(Street or P.O. Box)		(City)	(State)	(Zip Code)
(Owner's Name - Please Print)		(Own	er's Signature)	
(Street or P.O. Box)	<u></u>	(City)	(State)	(Zip Code)
	~~~~		·	
. (Owner's Name - Please Print)	· · · _ · · · · · · · · · · · · ·	(Own	er's Signature)	
(Street or P.O. Box)		(City)	(State)	(Zip Code)
(Owner's Name - Please Print)	·	(Owr	er's Signature)	
(Street or P.O. Box)		(City)	(State)	(Zip Code)

Title 18 U.S.C. Section 1001 and Title 43 U.S.C. Section 1212 makes it a crime for any person knowingly and willfully to make to any department or agency of the United States any false, fictitious or fraudulent statements or representations as to any matter within its jurisdiction.

#### INSTRUCTIONS

- 1. This certification is made under the provisions of §1744 of Title 43 and § 28-28k of Title 30 of the United States Code; and the regulations thereunder (43 CFR Part 3830).
- 2. The claimant(s) must fill in the dates in paragraph 1 for the beginning and ending of the assessment year for which this waiver is sought.
- 3. The claimant(s) must fill in the date in paragraph 2 for the beginning of the assessment year for which this waiver is sought.
- 4. All claim and site names and Bureau of Land Management (BLM) serial numbers must be listed for the mining claims, mill sites, and tunnel sites for which the waiver is sought.
- 5. All owners of the mining claims, mill sites, and tunnel sites and their addresses must be given.
- 6. This waiver form must be signed by all the claimants or their designated agent, in original form. If an agent is designated, a notarized designation of agent, signed by all of the claimants with proper address given, must be submitted with this waiver.
- 7. This form must be filed no later than September 1st for the upcoming assessment year in the BLM State Office where the mining claims or sites are recorded, or the waiver cannot be granted by the BLM. (Example: To obtain a waiver for the assessment year 2012, which begins on September 1, 2011, you must qualify for and file for a waiver no later than September 1, 2011, in the proper BLM State Office.)
- 8. For all mining claims which require assessment work, you must record an affidavit of labor on or before the December 30th immediately following the filing of this waiver. For all other mining claims or sites waived, you must record a notice of intent to hold on or before the December 30th immediately following the filing of this waiver.
- 9. Mill and tunnel sites may also be listed upon this waiver and be waived from payment of the maintenance fee. A notice of intent to hold for these sites is required to be filed by the December 30th following the filing of this waiver.



	1	<u>,</u>	10	201	
NOTICE OF INTENTION TO HOLD MINING CLAIMS/SITES When Recorded Return Document to: Marx N, Larman PO both 495 Winkelman, AZ. SSI 92	BLM Date Stamp		DENIX. ARIZON,		AZ STATE OFFI
Check here if this is a change of address. Telephone:				ω 3	ICE
F-mail Address		· · · · · · · · · · · · · · · · · · ·			

I (We) intend to hold the claims(s) and/or site(s) listed below for the calendar year 20_12, and I (We) have filed or will file a Notice of Intent to Hold in the county where the claim (s) is located.

- Reason for filing a Notice of Intent to Hold instead of an assessment work filing (check one):
- Maintenance fee was paid to maintain claim(s) during this assessment year. ō
- Mill or tunnel sites. Ō
- Claim(s) was located during the current assessment year. ð.

BLM has deferred assessment work (attach copy of decision granting deferment, or pending petition for deferment including date petition was filed.)

Line No.	AMC NUMBER	CLAIM/SITE NAME	COUNTY RECORDER DATA (If available)	TWP	RNG	SEC
- 1	353276	Chippenta	372 4147	13 N	3W	17-18
2	353275	Sioux	372.4148	13N	34	\$2.18
3	407667	BUCK	· · · ·	13N	30	12
4	407668	BUTTE		13N	3W	17
5	407669	Charcokee		13 N	3W	18
6	407677	Hopi		1.3 N	3W	11
7	407678	Navajo		13 N	3W	18
8	407666	Black Coot		13N	34	18
9	407676	Flour Gold # 8	٩.	13N	3 W	18
10	410305	Dee		13 N	311	12-18

Form: MCF110 Revised Jan.2006 Page 1 of 2

NUTICE OF INTENTION TO HOLD MINING	
page 2	
	BLM Date
	Stamp AR THE
	DED DEFICE
•	
	12071
1. State of Arizona, County of X 2 V	a par
2. I (Name) Mary N.	Jarman
3. Reside at (Address) 1220 /	Brewer Ird
il ilan A.	Susan State X Zip 75495 being duly swom, depose and
City 2n A/S/Vne County 6	the set torn in the set of the facts set torn in this
say that I am a citizer of the United States,	ties of 18 U.S.C. 1001 pertaining to the filing of false, fictitious, or fraudul ties of 18 U.S.C. 1001 pertaining to the filing of false, fictitious, or fraudul
statements with the United States, are true	and correct according to the best of my knowledge, information and bell
4. Owner's name and address (If not show	
	A A A A A A A A A A A A A A A A A A A
5 Dated: Signature: Ua	in A Coller as allorney in
5. Dated:Signature:	lgact
	No. of Claims: $\int O = 100$
Bureau of Land Management	Check No: $\underline{491}$ Init. $\underline{5C}$
Arizona State Office	
www.az.bim.gov	Receipt No.: <u>2646964</u>
	For BLM Use Only
Swain to before,	me and in my presence this 3/st
1 Quest 2012 6	by Dous H. Colby a attorney -
is of mansing	by Dois H. Colby a Ottomey in
I to Mary N. Laim	nan. 9
er p	
	OFFICIAL SEAL
	Revised Jan. 2
· ·	PINAL COUNTY Page 2

When Re	ecorded Retur	n Document to:	B: 4902 P: 193 Leslie M. Hof OFFICIAL RECO DONALD HOLCOMB B: 4902 P: 19 \$15.00 Page	fman RDS OF YI JR 20 13 0	AVAPAI CO 012-0048401	2 03:39:51	.00
Van l Zej	alsty g	15-495-					u", i davić, ili objekti 🖬
Telephor		is a change of address. 03 - 82 / -55	85		r.		
E-mail ac	idress: <u>A</u> J.May	: com		• • •	• • •		
AFFIDA\	IT OF PERF	ORMANCE OF ANNUAL W	DRK			202	
2. I (Nam	of Arizona, Co e) at (Address)	ing Jarma	ss: n es Rd	BLM Date Stamp	OENIX. ARIZONA		RECEIVED
eighteen U.S.C. 10 correct ac	cording to the	being duly sworn, dep and that all of the facts set for to the filing of false, fictitious best of my knowledge, infor	pose and say that I am orth in this affidavit, sub s, or fraudulent stateme mation and belief.	iect to the	of the Unit	ted States,	more than
4. Owner	s name anu a	ddress (If not shown in Items	5 1-3 above).	· · · · ·			
5. That I a expense of	or the owner(s	acquainted with the mining o ) of said claim(s). Said contig (optional) Mining District;	guous group of claims,	listed on	this docun	e made by a nent, are si Arizona.	and at the ituated in the
Line No.	AMC NUMBER	CLAIM/SITE NAME	COUNTY RECORDE DATA (If available)	R	TWP	RNG	SEC
1 /	353216	Chippewa	3724147	,	13 N	3W	17-18
2 1	3532.75	Sioux	312.4148	~	13 N	3W	12-18
3	407667	BUCK		<u> </u>	13 N	3W	12
4	407668	Butte			13N	30	11
5	401669	Charcokee			13 N	21,)	18

6 402612 Hopi AMarx N Larman

. .

Form: MCF108 Revised Jan. 2006 Page 1 of 2

94

13 N

2012-0048401

all hadde filmen filmen fil

ADL

#### AFFIDAVIT OF PERFORMANCE OF ANNUAL WORK - page 2

		BLM AZ STATE OFFICE PHOENIX. ARIZONA	
7	407618 Navajo	13N 3W 18	
8	407666 Blackfoot	13N 3W 18	
9	407676 Flour Gold #8	13N 3W 18	
10	410305 DOC	13N 3W 17-18	

B: 4902

\$15.00

: 193 0 Page: 2 of 4

6. That between the dates starting at 12 o'clock noon on September 1, 20 //___ and ending at 12 o'clock noon on September 1, 20 //___ at least \$ // 00, FO_____ dollars worth of work and improvements were done and performed upon said claim(s) or upon one or more of a contiguous group of claims for the benefit of all, wholly or partly outside of a contiguous group of claims for the benefit of all, not including the location work.

7. That the following persons were employed to perform the work and improvements described herein Bosce Hol Comb, Bauyin Colling, Dorm Colling, Follow, Bauge of the martine were: 8. That the provements performed  $\alpha$ gnature: 9. Dated O before me a notary Public, this dav SUBS Tome SIØ Βv aD OFFICIAL SEAL Notarv JOANN JORDAN NOTARY PUBLIC - ARIZONA My Commission Expires YAVAPAI COUNTY My Comm. Expires Feb No. of Claims: 310 00  $\square$ **Bureau of Land Management** Init. Check No .: Arizona State Office Receipt No.: 26 46 964 www.az.blm.gov For BLM Use Only

Form: MCF108 Revised Jan. 2006 Page 2 of 2

	UN I	STATES			Brec 111030	5
Form 3830-2	DEPARTME	DF THE INTERIOR ND MANAGEMENT	In I			$\frown$
(September 2010)			10/	c/	FORM APPROVED OMB NO. 1004-0114	(684)
			0	E	xpires: August 31, 2013	$\smile$
<u>ف</u>	SEE INSTRUC	TIONS ON PAGE 2	·			
<ul> <li>The undersigned and United States of Amer</li> <li>The undersigned have filing this form, an aff</li> <li>The undersigned unde</li> </ul>	all related parties owned to rica on September 1, <u>20</u> performed the assessment idavit of assessment work rstand that if the assessme	work required by law for each must be recorded by the Dece nt work obligation has not yet	ll, or tunnel sites n mining claim l mber 30th follo come due under	s located and mainta listed prior to filing wing the filing of th r 30 U.S.C. 28 (for t	ined on Federal lands in this waiver and understa is waiver. hose claims in their first	nd that
The undersigned under that a notice of intent to The undersigned under fraudulent document v	rstand that mill and tunnel to hold for these sites is re- rstand and acknowledge th vith the Bureau of Land M ill or tunnel sites for which	reciting this condition must be sites may also be listed upon quired to be recorded by the D hat pursuant to 43 U.S.C. 1212 anagement may result in a fin this waiver from payment of	this waiver and ecember 30th in and 18 U.S.C. e of up to \$250,	be waived from pay nmediately followin 1001, the filing or re 000, a prison term n e fees is requested an	ment of the maintenance of the filing of this waive ecording of a false, fictiti ot to exceed five years, or re:	e fee, ai er. ious, or or both
	CLAIM OR SIT	E NAME			TION SERIAL NUMBE	R
Finch #	<u> </u>			410307	- (AAAAAA	XA A
Finch # "	<u>{</u>			410308	- 1	
Finch #5		•	2	+07676	2	
· bFinch#6	•	· · · · · · · · · · · · · · · · · · ·		40767	3	
Finch #-	1		4	41030	9-	
Finch # 8			2		0-	1
Finch #9	. · · · ·			40767	.4	•
Tavelina	<del>.</del>			<u> </u>	2-	1
	Lbbit			$\frac{7}{10}$		
. Anache		·····	~ 4	+0766	<u></u>	
- pacine			<u> </u>		<u> </u>	
	of the above mining claims a Artinez ner's Name - Please Print)	and sites are:	Panel	(Owner's Sig	timen	
Panela IV Own 3775E.Br TUCSON	(Speet or P.O. Box)	• 		(Owner's Sig	mature)	
Tucson	A2.	85706				
(City)	(State)	(Zip Code)			<u> </u>	
				НО	state and	
(Own	er's Name - Please Print)			(Owner's Sig	natur 🛃 🖓 📿	
				X.	3 STC STC STC	
	(Street or P.O. Box)			AR	L HA	
(C:+->	(04-4-)	(7):= ()= 1=)		ARIZONA		
(City)	(State)	(Zip Code)				
(Owne	er's Name - Please Print)			(Owner's Sig	nature)	
	(Street or P.O. Box)	ENTERED (Zip Code)		1/20/2012 MPUTER	7-8	
(City)	(State)	(Zip Code)				
Continued on page 2)						

(Continued on page  $\overline{2}$ )

		0	22	00
NOTICE OF INTENTION TO HOLD MINING CLAIMS/SITES When Recorded Return Document to: Pamela F. Martinez 3775 E. Bright View TUCSON, AZ 85706	BLM Date Stamp	DENIX, ARIZON	2 AUG 31 P 12: 3	RECEIVED AZ STATE OFFIC
Check here if this is a change of address. Telephone: <u>903-328-8189</u>			5	, M
E-mail Address				

I (We) intend to hold the claims(s) and/or site(s) listed below for the calendar year 20____, and I (We) have filed or will file a Notice of Intent to Hold in the county where the claim (s) is located.

- Reason for filing a Notice of Intent to Hold instead of an assessment work filing (check one):
- Maintenance fee was paid to maintain claim(s) during this assessment year.
- Mill or tunnel sites.
- Claim(s) was located during the current assessment year.
- BLM has deferred assessment work (attach copy of decision granting deferment, or pending petition for deferment including date petition was filed.)

Line No.	AMC NUMBER	CLAIM/SITE NAME	COUNTY RECORDER DATA (If available)	TWP	RNG	SEC
1	410307	Finch #3		13 N	3W	8
2	410308	Finch #4		13N	3W	8
3	407672	Finch#5		13N	3W	8
4	407673	Finch#6		13N	3W	8
5	41030.9	Finch #7		13N	3W	8
6	410310	Finch #8		13N	3W	в
7	407674	Finch #9		13N	3W	8
8	410312	Javeling		13N	3W	18
9	410311	Jack Rabbit		13N	3N	18
10	407665	Apache		13N	31	18

Form: MCF110 Revised Jan.2006 Page 1 of 2

NOTICE OF INTENTION TO HOLD MINING CLAIMS/SITES page 2 B PHOENIX. ARIZONA 5 BLM Date Stamp υ ŝ 1. State of Arizona, County of 2. I (Name) + View Bria 3. Reside at (Address) City JUCSon County Pina State A2_ Zip 85706 being duly sworn, depose and say that I am a citizen of the United States, more than eighteen years of age, that all of the facts set forth in this notice, subject to the provisions and penalties of 18 U.S.C. 1001 pertaining to the filing of false, fictitious, or fraudulent statements with the United States, are true and correct according to the best of my knowledge, information and belief. 4. Owner's name and address (If not shown in Items 1-3 above). 5. Dated: 8-31-12-Signature: No. of Claims: 10 x \$10 =100 **Bureau of Land Management** 491 SC Check No: Init. Arizona State Office www.az.blm.gov Receipt No.: 2646964For BLM Use Only Sworn to me and in my presence this 31# day of angust, 2012 by Panela Fay Martinez. OFFICIAL SEAL Form: MCF110 CRIS BARNES Revised Jan. 2006 IOTARY PUBLIC - State of Arizona Page 2 of 2 PINAL COUNTY My Comm. Expires July 20, 2014 This form is available from the Arizona Department of Mines & Mineral Resources and may be reproduced.

i y i cui	t.	B: 4902 P: 1 Leslie M. Ho OFFICIAL REC	ffman	2012 03:39		
When Recorded Return Do		DONALD HOLCOMB	JR 2012-	-0048400	φ1 <b>Ο</b> .	00
tame lat Marts						
JUSON AZ 85	View St.			<b>8/2012 03:</b> 12-0048400	39:51 F	PM AC
TUCION, HZ X5	706					<b>糓</b> 萯骿瓐
		ana an			•	
Check here is this is a	change of address.					
Telephone: <u>903-32</u>						
E-mail address: pfh/	nartinez @g	mail. com				
•	V					
AFFIDAVIT OF PERFORM		<u>npr</u>				<u> </u>
		ORIX		-11-	~	œ
1. State of Arizona, County of	of Yavapai	•		PHOENIX, ARIZON	812	BLM
			BLM	Ĕ	AUG	$\sim$
2.1 (Name) Lamela	Hagan Martir	0.7_	Date Stamp	×	5	2 S S
3. Reside at (Address) $\overline{3/7}$	75E. Bright	VIEW St.	P	À		以正
	V			2	σ	乱水
		<u></u>		102	ŝ	OF D
City <u>1 UCSon</u> ,	County <u> </u>	na		Å	ü	FIC
State <u>AZ</u> Zip <u>85706</u> eighteen years of age, and the U.S.C. 1001 pertaining to the correct according to the best 4. Owner's name and address	e filing of false, fictitious	, or fraudulent stateme	ject to the pro nts with the U	visions and nited States	penaltio , are tru	es of 18 Le and
5. That I am personally acque	ainted with the mining c	laim(s). The work and	improvements	were made	by and	d at the
expense of the owner(s) of s			listed on this (	document, a	re situa	ated in t
op	tional) Mining District; _	Varapa,	Ca	ounty, Arizor	ia.	
Line AMC		COUNTY RECORDE			<u> </u>	
No. NUMBER	CLAIM/SITE NAME	DATA (If available)	" <u>`</u>   TV	VP RN	G	SEC
1 410307 F.	1 # 2					$\sim$
1 410307 Ki	nch -			N 30	W_	8
2 410308 Fi	nch #4		13	N 30	()	8
12 UNDIDA F	the state			1	~+	0
- 3 40%6/2 Fi	nch # >		/3	N 31	$\mathcal{O}$	8
4 407673 F	nch #6		12	N 34	, [	8
- 5 410309 FI	'nc1 #7	***······		1 24	$\frac{1}{2}$	<u>v</u>
J- TIU307 [-]	IICh "/		/.3_	N 34		8
6 410310 FI	nch #8		13	N 3	W	8
PAMELA H	lagan Ma	DITANES		Form:		

Revised Jan. 2006 Page 1 of 2 AFFIDAVIT OF PERFORMANCE OF ANNUAL WORK - page 2

		-	<u></u>
BLM Date Stamp	HOENIX. ARIZONA	2012 AUG 31 P 12: 35	BUM AZ STATE OFFICE

: 192 08/28/2012 03:39:51 PM Page: 2 of 4 2012-0048400

ADL

· · · · · · · · · · · · · · · · · · ·		
 7	407674 Finch #9	13N 3W 8
8	410312 Javelina	131 34) 18
 9	410311 JacKRabbit	13N 341 18
10	407665 APache	13N 3W 18

6. That between the dates starting at 12 o'clock noon on September 1, 20  $\underline{//}$  and ending at 12 o'clock noon on September 1, 20  $\underline{//}$  at least  $\underline{, 000}$  dollars worth of work and improvements were done and performed upon said claim(s) or upon one or more of a contiguous group of claims for the benefit of all, wholly or partly outside of a contiguous group of claims for the benefit of all, not including the location work.

Z. That the following persons were employed to perform the work and improvements described herein: Edward Martinez, Hamela Martinez, Daminik Martinez, Lyns: Martinez, Christing Sanchez, Antino Vepers, Robert -Harnandez, Danald Holcomb, Basie Holcomb, Edwin Colby, Daris Hlalby

B: 4902 \$15.00

8. That the work and improvements performed were: Lop and scattered brush, road work

9. Dated: Signature: SUBSCRIBED SWORN TO before me, a Notary Public, this By: OFFICIAL SEAL Notary Public -JOANN JORDAN NOTARY PUBLIC - ARIZONA YAVAPAI COUNTY My Commission Expires Ny Comm. Expires Feb. 7, 2014 0 No. of Claims: x \$10 = 00 **Bureau of Land Management** 50 Check No.: 4 Init. Arizona State Office www.az.blm.gov Receipt No.: 244 For BLM Use Only

Form: MCF108 Revised Jan. 2006 Page 2 of 2

## United States Department of the Interior **Bureau of Land Management** LANDS/RECREATION & PLANNING ONE N CENTRAL AVE PHOENIX, AZ 85004 -2203 Phone: 602-417-9200

Receipt

2646964

**Transaction #: 2727737** Date of Transaction: 08/31/2012

CUSTOMER:

**DORIS COLBY** PO BOX 495 VINKELMAN, AZ 85192-0011 US

LINE #	QTY	DESCRIPTION	REMARKS	UNIT PRICE	TOTAL		
1	1.00	LOCATABLE MINERALS / MINING CLAIMS- NOT NEW-UNADJUD,ONE AUTH NO. ONLY / MINING CLAIM MONEY RECEIVED <b>CASES:</b> AMC410307/\$720.00	WAIVER (30), NOI (30), POL (30) , TRF (12)	- n/a -	720.00		
TOTAL: 5							

PAYMENT INFORMATION								
1	AMOUNT:	720.00	N/A					
	TYPE:	CHECK	RECEIVED:	08/31/2012				
	CHECK NO:	491						
		COLBY, DORIS PO BOX 495 WINKELMAN AZ 85192-0011 US						

## REMARKS

This receipt was generated by the automated BLM Collections and Billing System and is a paper representation of a portion of the official electronic record contained therein.

## No:

# NOTICE!!

## These documents have been scanned!

Do not place un-scanned documents beneath this notice!

## Do not remove this notice from this file!

GPO Jacket No. 560-102 Print Order 61540 Rise Business Services, LLC Job=AZ15 5/16/2019

Box Number= AZ15056

## 

Claim Begin-End: AMC410305-AMC410312

6 Location Notices-Amendments and Supporting Documents



# MINING CLAIM STATUS REPORT


DATA ENTERED SEP 14 2011 PB	MTP Checked by <u>EG</u>
11/15/21/1-	GEO Checked by <u>CC</u>
LEAD SERIAL NUMBER AMC 40.00	thru AMC $47028$
	<b>CHARGES</b> Location Fee @ $$34 = 5$ $272$ ,
# PLACER	Processing Fee @ $$15 = \frac{20}{120}$
	intenance Fee @ \$140 = $\frac{120}{20}$
# MILL SITE	Overage (+) \$
# TUNNEL SITE	Shortage (-) \$
2012	MAINT Other Fees \$ 1/20.
ARE THERE ENOUGH LOCATORS?	TOTAL \$2632.00
Yes ( ) No ( )	
DOCUMENTS RECEIVED VIA -	TIMELY FILED?
Over-the-Counter ( $\chi$ ) Mail ( )	Yes ( ) No ( )
LEGAL DESCRIPTION - T $13N$ R $3W$	
	SEC
T R	SEC
T R	
BLM ( ) FOREST SERVICE ( $X$ ) SUBJ TO PL	359: Yes ( ) No ( )
SPLIT ESTATE - N/A () SX () PX () SRHA ( Proper Notice Filed if Located on SHRA Land	
	E C C C C C C C C C C C C C C C C C C C
RECONVEYED MINERALS ON BLM LANDS REQUIRE OPEN Open to Entry on: N/	
COMMENTS/STATUS - VOID ( ) PARTIALLY VOID (	
OTHER ( )	
Claimant acknowledges that portions of the following	claims(s) site(s) may be void or voidable.
Printed Name of Claimant	Signature of Claimant
**************************************	
DATE 3/27/2012	A

LOCATION NOTICE FOR LODE MINING CLAIM				B
NOTICE IS HEREBY GIVEN that the DOE			2011	LM
lode mining claim has been located	Date Stamp	PHO	SEP	REC
by Danald E. Holcomb JR whose current mailing			-	STAT
address is 8716 E. Hillview ST.			σ	EO
MRSA. AZ 85207			<del></del> თ	10
The general course of this claim is NORTH TO South	and it is situ	ated in $1/2$	4UA	) HI
County, Arizona. This claim is $1500$ feet in length and $100$	<u>_00_</u> f	eet in width.	This cla	im runs
from the location monument on which this location notice is posted app	roximately	7.50 fe	eet in a	
Theely direction to the <u>South</u> end line and <u>750</u> feet in a	a NORTHR	direction t	to the	
WORTH end line. This claim is marked by six monuments, one at				er of ea
end line of the claim.				
The location monument on which this notice is posted is situated within	Section 8	17. Tow	nship _(	.3
M, Range <u>3</u> <u>4</u> , Gila Salt River Base and Meridian, Ari				
of the following quarter section (s), section (s), Township (s) and Range				
131) 31.)				•
Gila Salt River Base and Meridian, Arizona.				
The locality of this claim with reference to some natural object or perma	anent monur	nent and add	ditional i	ormati
	1			
(if any) concerning its locality are as follows: OD WARDENS	21170			
DATED AND POSTED on the ground this _24_ day of Augo	157,2	:o <u>/</u>		
LOCATOR (S) Donato & Holcomby Agens	T/MANI	AGRER		
	/	l.	Form	MCF10
(ILE A)			Revised	

tide.

AMC41030

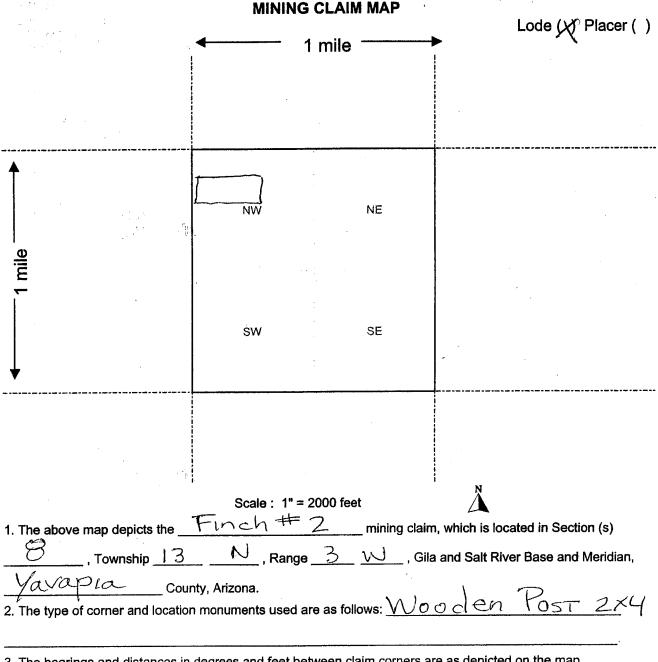
ப



	Ana Wa	27 P: 44 ayman-Tr IAL RECO HOLCOMB	11111	-5/2011 03:: YAVAPAI COUM -0041049		NML . 00		
T	B: 4827 \$14.00		08/ 1 of 2	<b>/05/2011 03</b> 2011-0041049	58:06 PI	1 NML ┿ <b>1≟₩</b> 1≟		
	-ser Below							
	LOCATION NOTICE FOR LODE MINING CLAIM				201	8		
111	NOTICE IS HEREBY GIVEN that the Finch #2		BLM	PHO	SEP			
TA	lode mining claim has been lo	cated	Date Stamp		_	Z ST ST ST		
VT	by Donnie E. Holcomb whose current mai	ailing			Π	AFE		
$\mathcal{O}$	address is 8716 E - Hollview Stree	t		ZV	<del></del>	OFF		
	Mesa, AZ 85207				50	FICE	J	
	The general course of this claim is Westerly	a	nd it is si	tuated in	avap	ia		
	County, Arizona. This claim is $1500$ feet in length and			1	1			
	from the location monument on which this location notice is post							
V	Desterly direction to the $(257)$ end line and $750$							
	East end line. This claim is marked by six monuments,	, one at e	each corn	er and one a	t the cent	er of each	1	
	end line of the claim.			51		12		
	The location monument on which this notice is posted is situated							
	$N_{\rm end}$ , Range $\frac{3}{2}$ W_, Gila Salt River Base and Meridian, Arizona and this claim encompasses portions							
	of the following quarter section (s), section (s), Township (s) and Range (s) NW , 8 , 13 N , 3W							
	Gila Salt River Base and Meridian, Arizona.							
	The locality of this claim with reference to some natural object or				ditional i	nformatior	ı	
	(if any) concerning its locality are as follows: Finch WASH							
	34-52476N	112.	598	59 N			_	
							_	
	DATED AND POSTED on the ground this $2^{-1}$ day of $3017$ , $2011$ .							
	LOCATOR (S) Donald R. Holomb Ag	en	- Ima	MAGER				
			)	1		MCF100 July 2005		

B: 4827 P: 44 \$14.00 Page: 2 1 2011-0041049 NML

## RECO QUES

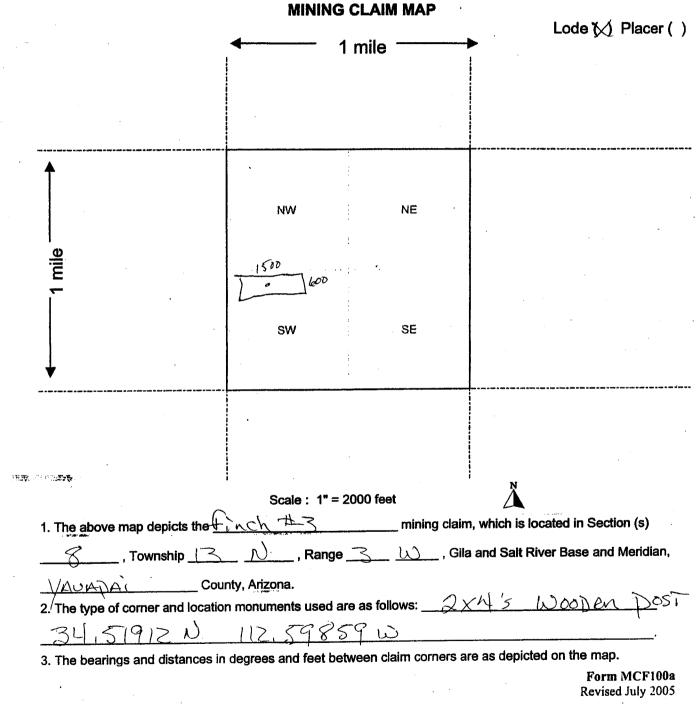


3. The bearings and distances in degrees and feet between claim corners are as depicted on the map.

34.52476N 112.59859W

Form MCF100a Revised July 2005

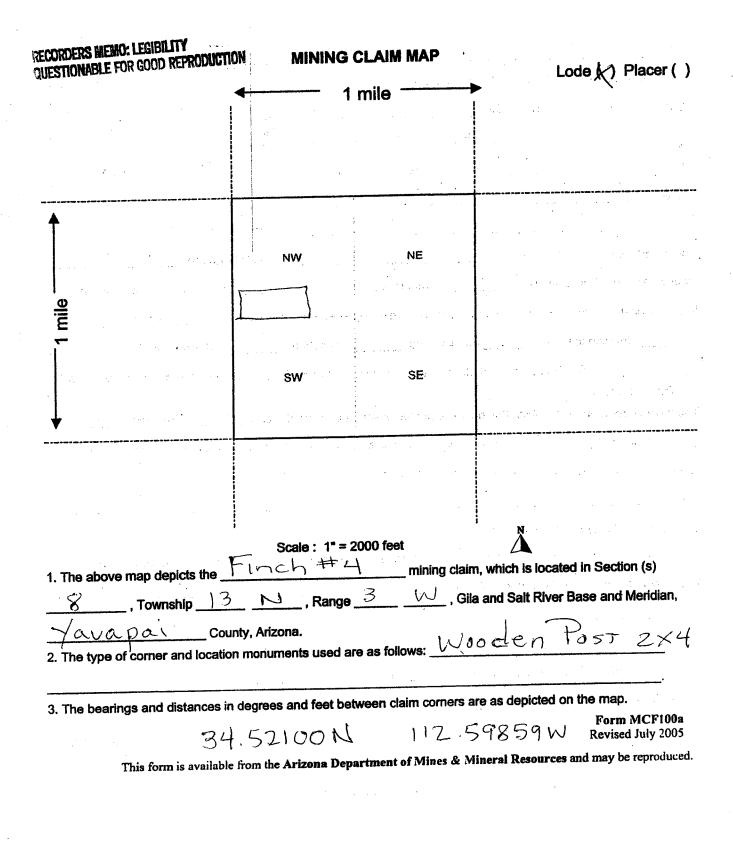
		and the second se
NOTICE IS HEREBY GIVEN that the Finch #3	BLM	8.L.
lode mining claim has been located	Date 55	M. R
by Donald E. Holcomb JR whose current mailing		P Z S
address is 8716 R. Hillvirw ST.	Ϋ́,	
MPSA, AZ 85207	2V	
	and it is situated in $1/4$	5 4 E
County, Arizona. This claim is $1500$ feet in length and $6$		F
from the location monument on which this location notice is posted app		
Westerly direction to the <u>West</u> end line and <u>750</u> feet in the second secon	a <u>RASTERIU</u> direction	to the
FAST end line. This claim is marked by six monuments, one at	each corner and one a	t the center of each
end line of the claim.		
The location monument on which this notice is posted is situated within	Section, To	wnship <u>13</u>
$\mathcal{N}_{}$ , Range $\mathcal{B}_{}$ $\mathcal{W}_{}$ , Gila Salt River Base and Meridian, Aria	zona and this claim end	compasses portions
of the following quarter section (s), section (s), Township (s) and Range	e (s) 50 , 8	13N,
312		. /
Gila Salt River Base and Meridian, Arizona.		
The locality of this claim with reference to some natural object or perma		uluonal information
(if any) concerning its locality are as follows: <u>Finch</u> WASh		
DATED AND POSTED on the ground this day of	4 ,20 11.	
LOCATOR (S) DONALD & HOLCOMD JR AGRE	IT IMANAGER	
LOCATOR (S) DOTAL CELEBRO SE PYC	- prover get	
( AA		Form MCF100 Revised July 2005
X M		2000



· · · ·	B: 4827 P: 45 Ana Wayman-Tru, OFFICIAL RECORD DONALD HOLCOMB	08 2011 jillo DS OF YAVAPAI 2011-004105	03:58:06 PM NML COUNTY \$14.00
	B: 4827 P: 45 \$14.00 Page	5 08/05/	2011 03:58:06 PM NML 1-0041050
SRR Below			energi kata ya. Marina Kata kata kata kata kata kata kata kata
LOCATION NOTICE FOR LODE MINING CLAIM	1		20
NOTICE IS HEREBY GIVEN that the Finch	#4	BLM	PH SE
lode mining claim h		Date Stamp	RECEIV L'AZ STAI SEP - I PHOENIX
by Donnie E Holcomb Jr whose	current mailing		- T nin
address is 8716 E Hillurew	Street		OFFICE
Mesa, AZ 852	07.		5 C E
The general course of this claim is $_\mathcal{W}ester$	14	and it is situate	ed in Yavapai
County, Arizona. This claim is $1500$ feet in	length and $\underline{}$	00 fee	t in width. This claim runs
from the location monument on which this location not	tice is posted app	roximately 7	50 feet in a
Nestarly direction to the West end line and			
EAST end line. This claim is marked by six mo		•	
end line of the claim.	,		
The location monument on which this notice is posted			
N, Range $3$ $M$ , Gila Salt River Base a	and Meridian, Ariz	ona and this cl	aim encompasses portions
of the following quarter section (s), section (s), Townsh	nip (s) and Range	(s)	
NW, 87, 13N, 31	W		
Gila Salt River Base and Meridian, Arizona.			
The locality of this claim with reference to some natura	l object or perman	nent monumen	t and additional information
(if any) concerning its locality are as follows:	sch w	ASH	
34.521001	J 117	59850	S VA J
1	112		00
	1 1	· · · · · · · · · · · · · · · · · · ·	
DATED AND POSTED on the ground this or	To 10	, 20 <u> </u>	<u>l</u> .
LUCATUR (S) CONTAINE CO HOKOND	UK HOPN	NI I MAN	AGRIR
		- parts	
1 Alton		- prices	Form MCF100 Revised July 2005

This form is available from the Arizona Department of Mines & Mineral Resources and may be reproduced.

B: 4827 P: 45 08/0 1 03:58:06 PM NML \$14.00 Page: 2 of 2 20 41050



B: 4827 P: 46 08/0 11 03:58:06 PM NML Ana Wayman-Trujillo OFFICIAL RECORDS OF YAVAPAI COUNTY \$14.00 DONALD HOLCOMB 2011-0041051

# B: 4827 P: 46 08/05/2011 03:58:06 PM NML \$14.00 Page: 1 of 2 2011-0041051

FEE		יון משמע אריד איז	ר מניידה שנידה ערידע מניידע אווהי דוחשוועריד	
\$8				
\$5	See Below			
SAL	LOCATION NOTICE FOR LODE MINING CLAIM	an an an an Bha	2011	
TT I	NOTICE IS HEREBY GIVEN that the Finich #7	BLM	SEP PHO	
¥.A	lode mining claim has been located	Date Stamp	RECEIVE AZ STATE SEP - 1 F	
M	by Donald E Holcomb Jr whose current mailing			
A	address is 8716 E. Hillview Street	······································	AZ	
	Mesa, AZ 85207		( ¹ ]	
	The general course of this claim is WESTERLY	and it is situate	din Javapal	L
	County, Arizona. This claim is $1500$ feet in length and $6$	00 feet	t in width. This claim runs	;
	from the location monument on which this location notice is posted app			
V	Dester light direction to the $West$ end line and $750$ feet in a			
	EAST end line. This claim is marked by six monuments, one at			ich
	end line of the claim.			
	The location monument on which this notice is posted is situated within			
	N, Range $3$ , $M$ , Gila Salt River Base and Meridian, Ariz	zona and this cl	laim encompasses portio	ns
	of the following quarter section (s), section (s), Township (s) and Range			-
	NW, 8T, 13N, 3W	J		_
	Gila Salt River Base and Meridian, Arizona.			
	The locality of this claim with reference to some natural object or perma		nt and additional informati	ion
	(if any) concerning its locality are as follows: Tinch WAS	++		
	34.52288NJ 112	59850	TW	
			· · · · · · · · · · · · · · · · · · ·	
	DATED AND POSTED on the ground this day of	<u>/, 20_1</u>	16.	
	LOCATOR (S) Demitto &. Helcomb JR A	Cent/ L	or ATOR	
	(P.C.)	L	Form MCF10	0
			Revised July 200	15

B: 4827 P: 4 08/05/2011 03:58:06 PM NML \$14.00 Page: 2 of 2 2011-0041051

.

## RECORDERS MEMO: LEGIBILITY QUESTIONABLE FOR GOOD REPRODUCTION

QUESTIONABLE FOR GOOD REPRODUC	MINING CLAIM MAP	
		Lode (A-Placer ()
	4 1 mile 1	
	$(A_{ij}, A_{ij}) = (A_{ij}, A_{ij}) + (A_{ij}, A_$	(b) Characterized and the second sec second second sec
	en al sen de la service de la marcher de la service de	andar Angeler and an
	and a start of the second	
▲		and a second
		and a second second Second second
and the second	NW NE	States and States and Applications of the second states of the second
<ul> <li>Description of the second secon</li></ul>		t det i se consecto de la consecto d
<b>B</b>	y kanta sana sa sana kana sana kara sana sana sa sa sa sa	and a standard and a
Manager Barry		an a
an an the second second the second second	1999 - Ser Śwa sztrostawi wale ser ser i i i i i i i i i i i i i i i i i i i	n an
		and a second
★ a set of the set	يرية المحرير المراجع	an a
		1 + 42 + 10 + 42 + 40 + 43 + 44 + 14 + 14 + 14 + 14 + 14 + 14
		•• •
en e		na an an Anna an Anna an Anna. Anna
	and the second	
· · · · · · · · · · · · · · · · · · ·	Scale : 1" = 2000 feet	water in a principal second
1. The above map depicts the		ncated in Section (s)
0	N, Range $3$ $W$ , Gila and Sait R	and a second
$\sim$ .		iver base and Meridian,
<u>Yavapar</u> Coun	ty; Arizona. monuments used are as follows: <u>Wooden</u>	Past 2V/1
2. The type of corner and location	monuments used are as follows: VOUS CLOPY	1051 224
••••••••••••••••••••••••••••••••••••••		·
3. The bearings and distances in c	legrees and feet between claim corners are as depicte	
34.522	288 N 112.59859W	Form MCF100a Revised July 2005
This form is available fi	rom the Arizona Department of Mines & Mineral Resour	rces and may be reproduced.

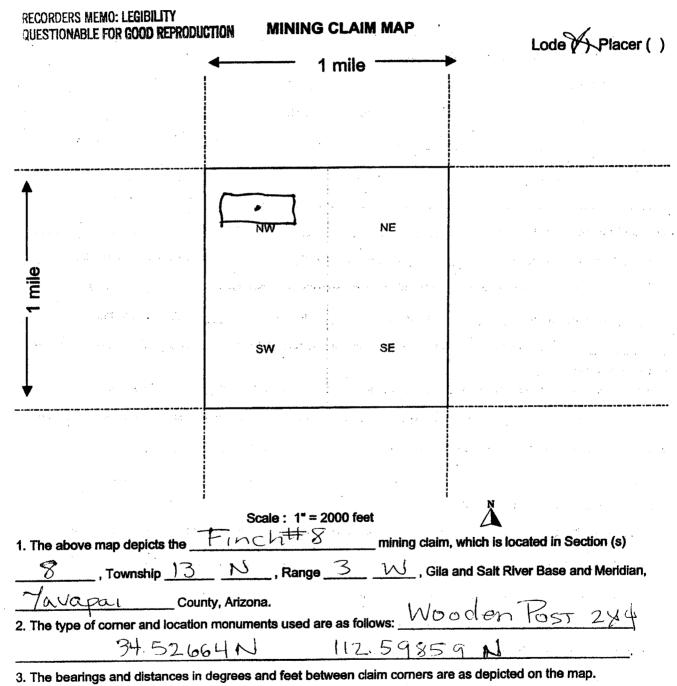
B: 4827 P: 47 Ana Wayman-Trujillo OFFICIAL RECORDS OF YAVAPAI COUNTY \$14.00 DONALD HOLCOMB 2011-0041052

B: 4827 P: 47 08/05/2011 03:58:06 PM NML \$14.00 Page: 1 of 2 2011-0041052

AMC410310

56		, 17,000,00,000,000,000,000,000 , 17,000,00,000,000,000,000,000,000,000,00	<b>ni:</b> 1494.)	nan nan ta	. 1407,040	Lind, Mail
\$8						0
\$5	-ser Below			P	2011 St	L.H. R
e	LOCATION NOTICE FOR LODE MINING CLAIM			OE	1	CE
AU	NOTICE IS HEREBY GIVEN that the Finch #8	BLM		DENIX, AZ	П	NE
\$11	lode mining claim has been located	Date Stamp		AZ	D 	EDFFICE
$\langle \rangle$	by Donald E. Holcomb Jr whose current mailing				58	CE
W	address is 8716 E. Hillwiew Street					
	Mesa, Az 85207 .	5		(		
	The general course of this claim is Westerry	and it is sit	tuated in	Yar	Jap	al
	County, Arizona. This claim is $1500$ feet in length and $0$	00	feet in	width.	This clai	n runs
	from the location monument on which this location notice is posted app	roximately	750	) fee	et in a	
	Wester-Multirection to the $\underline{West}$ end line and $\underline{750}$ feet in a	Easter	-ly dire	ection to	o the	
	EAST end line. This claim is marked by six monuments, one at	each com	er and c	one at t	he cente	r of each
	end line of the claim.		8	-		2
	The location monument on which this notice is posted is situated within					
	N, Range <u>3</u> N, Gila Salt River Base and Meridian, Aria		his clain	n encon	npasses	portions
	of the following quarter section (s), section (s), Township (s) and Range					
	NW.8T, 13N,	5 14				
	Gila Salt River Base and Meridian, Arizona.					
	The locality of this claim with reference to some natural object or perma	anent monu	ument a	nd addi	itional in	formation
		1	1			
	(if any) concerning its locality are as follows: Finch b	JAST	+		ish inn	
	(if any) concerning its locality are as follows: <u>Finch</u> 34.52664N 112.59	JAST	+			
	(if any) concerning its locality are as follows: <u>Finch</u> <u>34.52664N</u> 112.59	JAST 859	t W			
	(if any) concerning its locality are as follows: <u>Finch</u> <u>34.52664N</u> <u>112.59</u> DATED AND POSTED on the ground this <u>2</u> day of <u>Jul</u>	<u>JAST</u> 859 1	t 10 20_1	<u>l</u> .		
	(if any) concerning its locality are as follows: <u>Finch</u> <u>34.52664N</u> 112.59	JAST 859	t 10 20_1	<u>l</u> .		
	(if any) concerning its locality are as follows: <u>Finch</u> <u>34.52664N</u> <u>112.59</u> DATED AND POSTED on the ground this <u>2</u> day of <u>Jul</u>	<u>JAST</u> 859 1	t 10 20_1	I. An An	GER	MCF100

2 2011-0041052 NML hav just i theid they listy bary is 成業庫 




Form MCF100a Revised July 2005

LOCATION NOTICE FOR LODE MINING CLAIM				2011	
NOTICE IS HEREBY GIVEN that the ACK PABBIT	BLM		PHO	SEP	REC
lode mining claim has been located	Date Stamp			-	STA
by Jona (D & Holcomb JR whose current mailing			X.	υ	TED
address is 8716 C. Hillview 57			N	<del></del> 5	FFIC
MESA, AZ 85207				œ	<u></u>
The general course of this claim is NORTH TO South	and it is s	ituated in	1/1	AUA	PAI
County, Arizona. This claim is 500 feet in length and	20	feet in v	width.	This cla	aim runs
from the location monument on which this location notice is posted app					
NotThely direction to the NotTh end line and 750 feet in	aSoul	herleire	ction to	o the	
South end line. This claim is marked by six monuments, one at	each cor	ner and o	ne at t	the cent	ter of each
end line of the claim.					
The location monument on which this notice is posted is situated within	Section	18	, Tow	nship _	13
$\mathcal{N}_{}$ , Range $\underline{3}_{}$ $\mathcal{W}_{}$ , Gila Salt River Base and Meridian, Ari					
of the following quarter section (s), section (s), Township (s) and Rang					
(3n) $(3u)$		l		2	
Gila Salt River Base and Meridian, Arizona.					
The locality of this claim with reference to some natural object or perm		nument a	nd add	litional	information
(if any) concerning its locality are as follows: <u>LiTLE</u> (3)	UE				
				1	•
DATED AND POSTED on the ground this $24$ day of $Aqq$	451,	, 20		11	1.1*
LOCATOR (S) DONADR, HOCOMBJR Age	vi/m	HAN AG	ER	_	
	1				n MCF100
SO CH				Revised	i July 2005

eid;

This form is available from the Arizona Department of Mines & Mineral Resources and may be reproduced.

AMC410311



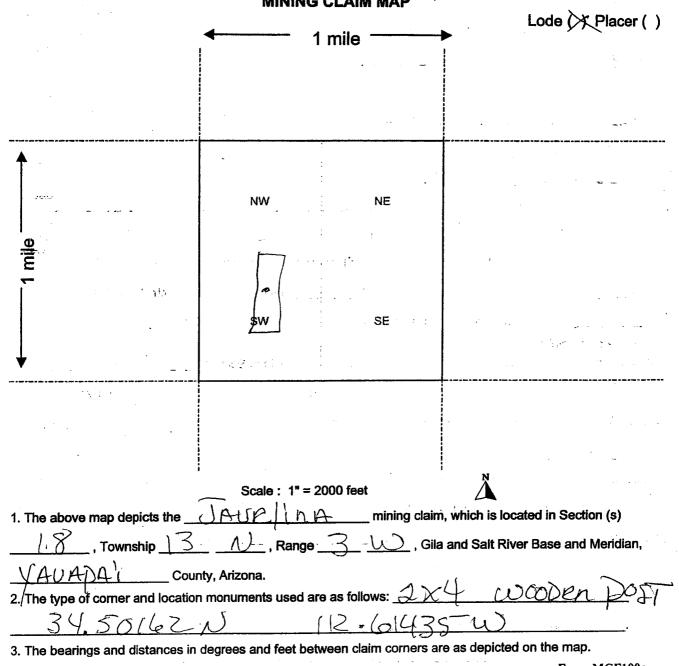
Form MCF100a Revised July 2005

			2	B
LOCATION NOTICE FOR LODE MINING CLAIM		5	II SEP	M. A
NOTICE IS HEREBY GIVEN that the JAUE INA	BLM	PHOEN	-0	ZST
lode mining claim has been located	Date Stamp	NIX,	-	ATE
by Donald Eltd comb Je whose current mailing		AZ	<del></del>	OFFICE
address is 8716 F. Hilloiew ST			58	CE
MPSAAZ 85207			<u>`</u>	
The general course of this claim is NORTH TO South	and it is situated	I in AUT	ADA	·
County, Arizona. This claim is $1500$ feet in length and $160$		in width.		m runs
from the location monument on which this location notice is posted app	roximately 72	50_fe	et in a	
beinedy direction to the NORTH end line and 750 feet in	a SatthRela	irection to	o the	
South end line. This claim is marked by six monuments, one at	each corner and	d one at t	he cente	r of each
end line of the claim.			1-	>
The location monument on which this notice is posted is situated within				
$\mathcal{N}$ , Range $3$ $\mathcal{W}$ , Gila Salt River Base and Meridian, Ari	zona and this cla	aim encor	npasses	portions
of the following quarter section (s), section (s), Township (s) and Range	e (s) <u>JW</u>	NW		18
13N, 3W				
Gila Salt River Base and Meridian, Arizona.				
The locality of this claim with reference to some natural object or perma	anent monument	and add	itional in	formatior
(if any) concerning its locality are as follows:	TR		···· .	
	Juli Acardo and Allicon and			
DATED AND POSTED on the ground this 24 day of Augu	15T . 20/	İ		
	ACA.	+	1.0 1	-0
LOCATOR (s) DONALD C FOLCOM DUIC	TYC	w fin	And	PER
( AC		1	Form M Revised J	MCF100 uly 2005

14.

,

AMC410312



MINING CLAIM MAP

Form MCF100a Revised July 2005

## DEPARTMENT OF INTERIOR BUREAU OF LAND MANAGEMENT

#### Input Parameters for Geographic Report with Land

System Id = CR

#### Admin State = AZ

Geo State =

### **Casetype Begins With**

## Case Disp Txt = AUTHORIZED, CANCELLED, EXPIRED, PENDING, REJECTED, RELINQUISHED, VOID, WITHDRAWN

## Mer Twp Rng =

#### Section =

#### Mtrs = 14 0130N 0030W 008, 14 0130N 0030W 017, 14 0130N 0030W 018, 14 0130N 0030W 999

Commodity =

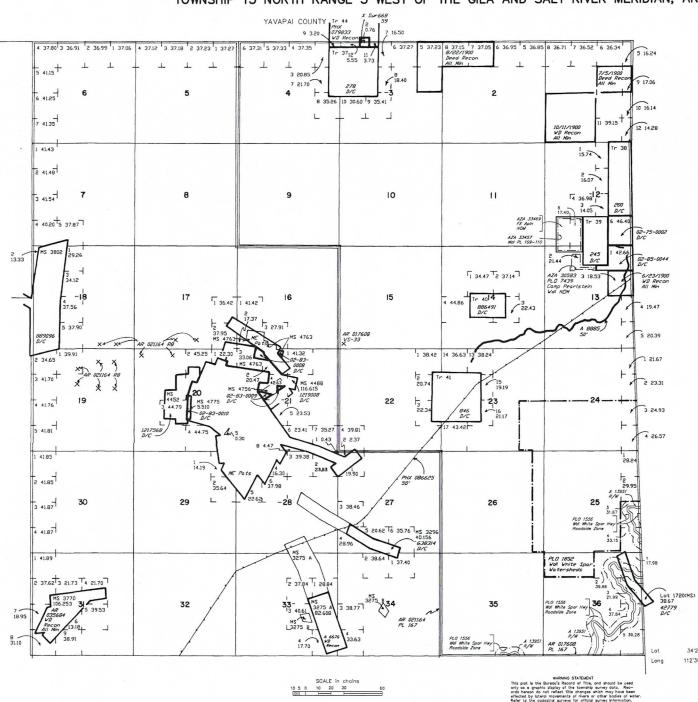
Commodity Txt =

Pending Org =

Pend Org Decode =

Total Rows Returned: 0


#### TOWNSHIP 13 NORTH RANGE 3 WEST OF THE GILA AND SALT RIVER MERIDIAN, ARIZONA



10 20 30

STATUS OF PUBLIC DOMAIN LAND AND MINERAL TITLES

INDEX TO SEGREGATED TRACTS



34'27'00"N 112'30'57"W

CURRENT TO	GS	GSR Mer
0 10 0000	PV	T_13 N
8-30-2006		R_ 3 W